

# PHASE I ENVIRONMENTAL SITE ASSESSMENT

California Grand Villages 23333 and 23335 Ave La Caza Coto de Caza, California

Prepared for

2GV Coto, LLC 1209 Santiago Drive Newport Beach, CA 92660

Prepared by

ROUP DELTA CONSULTANTS, INC.

32 Mauchly, Suite B Irvine, California 92618 Group Delta Project No. EN382

November 19, 2018



**CGV Coto, LLC** 1209 Santiago Drive Newport Beach, CA 92660 November 19, 2018 Project No. EN382

Attention: Drew Purvis

SUBJECT: Phase I Environmental Site Assessment (ESA)

California Grand Villages 23333 and 23335 Ave La Caza Coto de Caza, California

Dear Mr. Purvis,

Group Delta Consultants, Inc. is pleased to submit to CGV Coto, LLC this Phase I Environmental Site Assessment report for the proposed California Grand Villages development located at 23333 and 23335 Ave La Caza in Coto de Caza, California (Site). This report discusses our project purpose, scope of work, execution of work, conclusions, and recommendations for the Site. This Environmental Site Assessment was performed in general accordance with our proposal submitted on August 16, 2018.

We appreciate your selection of Group Delta Consultants for this project and look forward to assisting you further on this and other projects. If you have any questions, please do not hesitate to contact us.

Should you have any questions regarding this report, please feel free to call us at (949) 450-2100.

Sincerely.

**GROUP DELTA CONSULTANTS, INC.** 

Glenn Burks, Ph.D., P.E.

Principal, Director of Environmental Services

**Environmental Professional** 

Elaine Horng Staff Engineer

Elaine Horng -

# **TABLE OF CONTENTS**

EXEC	UTIVE S	UMMARY	1				
1.0	INTR	DDUCTION	1				
	1.1	Background and Project Description	1				
	1.2	Purpose					
	1.3	Detailed Scope of Work	1				
	1.4	Significant Assumptions					
	1.5	Limitations and Exceptions					
	1.6	Special Terms and Conditions					
	1.7	User Reliance	3				
2.0	SITE DESCRIPTION						
	2.1	Location and Legal Description of the SiteSite and Vicinity General Characteristics	4				
	2.2	Site and Vicinity General Characteristics	4				
	2.3	Current Use of the Site	4				
	2.4	Physical Setting	4				
	2.5	Current Use of the Site	4				
3.0	USER	PROVIDED INFORMATION  Title Records	5				
	3.1						
	3.2	Environmental Liens or Activity and Other Use Limitations (AUL)	5				
	3.3	Owner/Occupant Interviews					
		3.3.1 Current Owners.	5				
		3.3.2 Previous Owners	5				
	3.4	Reason for Preforming ESA	5				
	3.5	Review of Existing Site Reports	5				
4.0	ENVI	ENVIRONMENTAL DATA SEARCH6					
	4.1	Database Information on the Site and the Adjacent Properties					
		4.1.1 Standard Environmental Record Sources for the Site and Vicinity	6				
		4.1.2 Site Records	6				
		4.1.3 Vicinity Records Search	7				
	4.2	Historical Use Information on the Site and Adjoining Properties	7				
		4.2.1 Sanborn Map Review					
		4.2.2 Historical Aerial Photography and Topographic Map Review	8				
		4.2.3 City Directory Report	9				
5.0	REGU	REGULATORY AGENCY RECORDS 1					
	5.1	Online Available Records	. 10				
		5.1.1 Department of Toxic Substances Control (DTSC)	. 10				
		5.1.2 State Water Resources Control Board (SWRCB)	. 10				
		5.1.3 Division of Oil, Gas, and Geothermal Resources (DOGGR)	. 10				
		5.1.4 Office of California State Fire Marshall	. 10				
	5.2	.2 Local Department Records					
		5.2.1 South Coast Air Quality Management District	. 11				
		5.2.2 Orange County Health Care Agency	. 11				



6.0	SITE	12			
	6.1	Methodology and Limiting Conditions	12		
	6.2	General Site Setting	12		
	6.3	Adjacent Properties Site Observations	12		
	6.4	Site Visit Findings			
7.0	SIGNIFICANT DATA GAPS		13		
	7.1	Data Gaps	13		
	7.2	Data Failures	13		
8.0	FINDINGS AND CONCLUSIONS 1				
9.0	OPINIONS 1				
10.0	DEVIATIONS				
11.0	REFERENCES				

# **LIST OF FIGURES**

Figure 1 Site Location Map

# **LIST OF APPENDICES**

Appendix A Preliminary Title Report
Appendix B Site Photographs

Appendix C Environmental Data Resources, Inc. Report (Radius Search Map, Sanborn

Maps, Aerial Photographs, Topographic Maps & City Directories)



## **EXECUTIVE SUMMARY**

The Site is comprised of 4.2-acres of land located at 23333 and 23335 Avenida La Caza in Coto de Caza, Orange County (Figure 1). The Site is located east of CA-241 and northwest of CA-74. The Site is identified by Orange County Assessor's Parcel Numbers (APN's) 804-231-02 and 804-231-04. The Site is under consideration for development with luxury senior apartment homes. Historic use of the Site includes a sports recreation center.

This Phase I ESA was performed in accordance with the American Society for Testing and Materials (ASTM) Standard Practice for Environmental Site Assessments: Phase I Environmental Site Assessment Process, Designation E1527-13. This version of the ASTM standard complies with the Federal All Appropriate Inquiry (AAI) rule (40 Code of Federal Regulations [CFR] Part 312 – Standards and Practices for All Appropriate Inquiries). The purpose of the Phase I ESA is to review, evaluate, and document present and past land use and practices, and visually examine Site conditions in order to identify Recognized Environmental Conditions (RECs). The Phase I ESA included a Site reconnaissance, observation of adjacent properties, environmental regulatory agency records review, review of available historic documents, and an interview.

A Site reconnaissance was performed on October 30, 2018 as part of the ESA to observe current conditions throughout the Site. No observations of environmental concern were observed during the Site reconnaissance. No RECs were identified as a result of the Site reconnaissance.

The Owner interview conducted during this Phase ESA did not identify any RECs for the Site.

This assessment also included a review of available federal and state data reported by Environmental Data Resources (EDR), available regulatory agency environmental records, and available site history and records. The review did not identify any RECs for the Site. The review also included properties in the vicinity of the Site. Records indicated listed locations within ½ mile of the Site as listed in the EDR report. However, based on type of regulatory listing, regulatory status of the case, and/or location with respect to regional groundwater flow, the likelihood of Site contamination from an off-site source is considered low.

The information procured during this investigation was used to identify, to the extent practical and within the limitations of the Scope, RECs associated with the Site due to current or past land use. This assessment has revealed no evidence of RECs in association with the Site.

No further assessment appears warranted at this time.



## 1.0 INTRODUCTION

# 1.1 Background and Project Description

CGV Coto, LLC (herein referred to as Client) has engaged Group Delta Consultants, Inc. (Group Delta) to perform a Phase I Environmental Site Assessment (ESA) for a 4.2-acre site located in Coto de Caza, California currently used as office space. The Site is under consideration for development with luxury senior apartment homes. Historic use of the Site includes a sports recreation center.

# 1.2 Purpose

The purpose of the Phase I ESA is to review, evaluate, and document present and past land uses and practices, and visually examine Site conditions to identify Recognized Environmental Conditions (RECs). A REC is defined as the presence or likely presence of any hazardous substances or petroleum products in, on, or at a property: (1) due to any release to the environment; (2) under conditions indicative of release to the environment; and/or (3) under conditions that pose a material threat of a future release to the environment. The REC term does not include *de minimis* conditions that generally do not present a threat to human health or the environment, and that generally would not be the subject of an enforcement action if brought to the attention of appropriate governmental agencies.

# 1.3 Detailed Scope of Work

Group Delta has interpreted American Society for Testing and Materials (ASTM) E1527-13 as the guidance document and used its provisions to the extent deemed appropriate for this report. In general, the scope of work included:

- Review of available information to describe the general geology and hydrogeology at the Site and adjacent areas;
- Search of regulator records regarding possible hazardous material handling, spills, storage, or production at the Site or in its vicinity;
- Review of on-line available data including databases maintained by the Department of Toxic Substances Control (DTSC) and the State Water Resources Control Board (SWRCB);
- Perform agency records review of available files from the South Coast Air Quality Management District (SCAQMD), Orange County Health Care Agency (OCHCA), Department of Transportation Pipeline and Hazardous Materials Administration (PHMSA) National Pipeline Mapping System (NPMS), and Division of Oil, Gas, and Geothermal Resources (DOGGR) for onsite wells;
- Review of historic aerial photographs, historic topographic maps, Sanborn® fire maps,
   City Directories, and a radius map database search provided by Environmental Data Resources, Inc. (EDR);



- Reconnaissance of the Site and the immediately surrounding area to identify indicators of the existence of hazardous materials or RECs;
- Interview of an owner representative for the Site;
- Development of conclusions and findings, and;
- Preparation of a report describing the assessment and presenting the results and findings.

A statement of interpretive limitations is contained in Section 1.5 of the report.

# 1.4 Significant Assumptions

As stated in the previous section, this ESA was conducted in general accordance with ASTM E1527-13 to the extent deemed appropriate. This was done to identify and analyze environmental conditions that constitute existing, past, or potential environmental risks associated with the Site. Performance in accord with this standard is intended to reduce, but not eliminate uncertainty with respect to the potential for RECs associated with the Site.

## 1.5 Limitations and Exceptions

This ESA report is intended for the sole use of the Client and on the specific project identified. Our services have been performed under mutually agreed-upon terms and conditions. If other parties wish to rely on this report, please have them contact us so that a mutual understanding and agreement of the terms and conditions for our services can be established prior to their use and reliance of this report and the information it contains.

The findings and opinions presented are relative to the dates of our Site work and should not be relied on to represent conditions at substantially later dates. The opinions included herein are based on information obtained during the study and our experience. If additional information becomes available, which might impact our environmental findings, we request the opportunity to review the information, reassess the potential conditions, and modify our opinions, if warranted.

Although this assessment has attempted to identify the potential for environmental impacts to the Site, potential sources of contamination may have escaped detection due to: (1) the limited scope of this assessment; (2) the inaccuracy of public records, and/or; (3) the presence of undetected or unreported environmental incidents.

It was not within the scope of this assessment to address issues not included in ASTM E1527-13 (such as radon, lead in drinking water, naturally-occurring hazardous materials or vegetation, endangered species, wetlands, etc.). Furthermore, it was not the purpose of this study to determine the degree or extent of contamination, if any, at the Site.

Our professional services have been performed using that degree of care and skill ordinarily exercised, under similar conditions, by reputable environmental consultants practicing in this or



similar localities. No other warranty, expressed or implied, is made regarding the professional information in this report.

# 1.6 Special Terms and Conditions

All appropriate inquiry (AAI) into the prior uses of the Site was made in accordance with good commercial and customary practices to identify and analyze RECs constituting existing, past or potential environmental conditions in connection with the Site.

There are no special terms and conditions that apply to the preparation of this report.

## 1.7 User Reliance

This assessment was performed at the request of the Client, utilizing methods and procedures consistent with good commercial or customary practices designed to conform to acceptable industry standards. The assessment and conclusions presented in this report represent the best professional judgment of the Environmental Professional based on the conditions that existed during the assessment and the information and data available to us during the course of this assignment.

Factual information regarding operations and conditions provided by the Client, owner, or their representative has been assumed to be correct and complete.

The report may be distributed and relied upon by the Client, its successors and assigns. Reliance on the information and conclusions presented in this report by any other party or parties is not authorized without the written consent of Group Delta.



## 2.0 SITE DESCRIPTION

# 2.1 Location and Legal Description of the Site

The Site is comprised of 4.2-acres of land located at 23333 and 23335 Ave La Caza in Coto de Caza, Orange County (Figure 1). The Site is located east of CA-241 and northwest of CA-74. The Site is identified by Orange County Assessor's Parcel Numbers (APN's) 804-231-02 and 804-231-04.

A complete legal description of the Site is contained in the Preliminary Title Report provided by the Client. The Preliminary Title Report is presented as Appendix A.

# 2.2 Site and Vicinity General Characteristics

The Site is irregularly-shaped and is composed of two (2) adjoining parcels. The Site is bordered on the north by Ave La Caza, east by residential housing, south by Via Alondra, and west by Coto Valley Country Club. The Site's vicinity is generally characterized by residential developments. A country club, hiking areas, and tennis courts surround the Site.

## 2.3 Current Use of the Site

The Site is currently developed and used as a commercial office building. The tennis courts and training equipment from the previous owner are not in use.

Photographic documentation of the Site is provided in Appendix B.

## 2.4 Physical Setting

According to the United States Geological Survey, the Site is underlain by the Sespe Formation, described as massive to thick bedded, nonmarine conglomerate, conglomeratic sandstone and clayey and silty sandstone (Ts), and Holocene and late Pleistocene slightly to moderately consolidated silt, sand, and gravel deposits (Qya) (Morton and Miller, 2006).

Information obtained from a nearby leaking underground storage tank (LUST) case indicated that groundwater in the vicinity of the subject property generally flows to the south and is present at depths 40 to 58 feet below ground surface (California State Water Resources Control Board, 2013).

# 2.5 Current Uses of Adjacent Properties

The properties to the north and west of the Site include Via Alondra residential developments, and tennis courts. Avenida La Caza forms the southern boundary of the Site. Coto Valley Country Club borders the Site to the east.



### 3.0 USER PROVIDED INFORMATION

## 3.1 Title Records

# 3.2 Environmental Liens or Activity and Other Use Limitations (AUL)

No reports of environmental liens or AULs were provided by the User during this ESA or identified in the title report.

## 3.3 Owner/Occupant Interviews

### 3.3.1 Current Owners

Group Delta interviewed Mr. Robert Pack, President and CEO of Stonefield Development and current Owner of the property, regarding any knowledge about present or past land use at the Site that may be of environmental concern. According to Mr. Pack, no hazardous waste use, illicit dumping, or unauthorized releases have occurred at the property, to his knowledge.

## 3.3.2 Previous Owners

The previous owner of the Site was identified as CVTC – Mark Valpole and CVOC – Chevron Land, according to Mr. Pack.

# 3.4 Reason for Preforming ESA

The purpose of the ESA is to identify apparent and potential sources of contamination for the Site that, by their association or proximity to the Site, could represent a REC. This report can serve to identify environmental conditions at the Site that may impact the proposed project and may permit the User to satisfy one of the requirements to qualify for the bona fide prospective purchaser limitations on Comprehensive Environmental Response, Compensation and Liability Act (CERCLA) liability (42 N.S.C. §9601). It was not the purpose of this study to determine the degree or extent of contamination, if any, but rather to identify the potential for contamination or environmental concern.

## 3.5 Review of Existing Site Reports

No reports were provided by the User.



## 4.0 ENVIRONMENTAL DATA SEARCH

# 4.1 Database Information on the Site and the Adjacent Properties

# 4.1.1 Standard Environmental Record Sources for the Site and Vicinity

Group Delta conducted a review of reasonably ascertainable environmental regulatory agency databases to identify known or suspected environmental concerns or RECs that may be associated with the Site. A search of readily available environmental records was obtained from EDR of Shelton, Connecticut (Appendix C). The purpose of the regulatory database report review was to evaluate to the extent possible whether prior activities, processes, operations, or actions on the Site, adjoining properties, and nearby locations have the potential to adversely impact the environmental integrity of the Site, are suspected sources of environmental contamination, or present RECs for the Site. The regulatory database report provides information regarding current operations and prior regulatory listings for the Site and previous owners and/or operators on the Site. The presence or absence of information about the Site does not necessarily mean that there are or are not environmental issues associated with the Site

The regulatory database report includes a list of government databases searched, a statistical profile listing the number of properties within ASTM Standard Practice specified search radii, selected detailed information from environmental regulatory agency databases, and a map illustrating the identified properties, sites, or facilities of interest.

The regulatory database report provides a mechanism to evaluate a relatively large number of environmental regulatory agency databases and eliminate many properties, sites, operations, and/or facilities that have a low potential of adversely impacting the Site. However, it should be noted that the information included in the regulatory database report is not necessarily all-inclusive and environmental regulatory agency files may have been purged by public officials prior to release to the public. In addition, mapping errors may not reflect actual distances and directions between the Site and the properties, sites, operations, and/or facilities listed in the regulatory database report.

The regulatory database report includes information from federal, state, local, military, and tribal environmental regulatory agency databases.

## 4.1.2 Site Records

Table 1 provides a summary of databases (WDS, CIWQS) the Site was identified on in the EDR regulatory database report. The table includes the operating business name and address associated with the listing, Map ID number of the listing; associated database(s) on which the listing occurs, and a summary of information pertaining to the listing.



# **Table 1: Site Findings**

Mountain Shadows, 23333 Ave De Caza, Coto de Caza, California

Map Key Number 1

EDR Listing of Concern and Associated Databases: WDS, CIWQS

Summary of Listing: The Site was identified on the WDS and CIWQS database as a facility permitted for continuous or seasonal discharge. There are no reported spills, releases, or violations. The identification of the Site on the databases is not considered a REC.

# 4.1.3 Vicinity Records Search

One site was listed in the EDR database radius search for the project area. The radius search area included the project limits and a one-mile radius from the project limits.

Table 2 provides a summary of the single listing in the vicinity of the site identified on high-hazardous risk databases (LUST) in the EDR regulatory database report. Table 2 includes the operating business name and address associated with the listing; Map ID number of the listing; associated database(s) on which the listing occurs; and a summary of information pertaining to the listing. For a determination of whether the given listing is a REC or AOC to the project, refer to Section 4.3.2 – Local Department Records.

**Table 2: Site Vicinity Findings** 

# Environmental Atlas Findings – Site Vicinity Findings

Coto de Caza General Store - 23472 Vista Del Verde, Coto de Caza, CA 92679

Map Key Number A2

EDR Listing of Concern and Associated Databases: LUST, ENF, HIST CORTESE

Summary of Listing: The property is located approximately 0.29 miles cross-gradient of the site to the west. According to EDR, A leak was discovered in July 1994 that impacted soil. A work plan was submitted on August 3, 1994 and an assessment occurred on October 20, 1994. The case status is listed as completed as of March 14, 1995.

For more information pertaining to this listing, refer to Section 5.1.2 – State Water Resources Control Board.

A copy of the Radius Search Map is provided in Appendix C.

## 4.2 Historical Use Information on the Site and Adjoining Properties

Group Delta reviewed available historical information to ascertain the historical uses of the Site and the adjoining properties. Reviewed information included Sanborn insurance maps, historic aerial photographs, historic topographic maps, and city directories.



# 4.2.1 Sanborn Map Review

Group Delta reviewed a certified Sanborn map report prepared by EDR. After a complete search of the Sanborn Library and fire insurance maps by EDR, fire insurance maps of the target property were not found.

A copy of the Sanborn search findings is provided in Appendix C of this report.

# 4.2.2 Historical Aerial Photography and Topographic Map Review

Aerial photographs and historical topographic maps of the Site and adjoining properties were provided by EDR and reviewed to identify historical land development. Photographs and historical topographic maps dating between 1902 and 2016 were reviewed. Table 3 summarizes the results of the aerial photograph and topographic map review. Copies of the aerial photographs and topographic maps provided by EDR are included as Appendix C.

**Table 3: Summary of Historical Review** 

Table 3 Summary of Historical Review								
Year	Source and Scale	Summary						
1902	Topographic	Due to the scale of the maps from 1901 through 1973, no inferences						
through	Map	regarding land use for the Site, adjacent properties, or surrounding						
1973	30-minute	vicinity could be ascertained.						
1938	Aerial	The Site appears to be	Adjacent properties appeared to					
through	Photographs	undeveloped. Two bodies of	be the following:					
1967	1:500	water appear to intersect the Site.	North: Undeveloped					
			South: Undeveloped.					
		The surrounding vicinity appears	East: Undeveloped.					
		to be undeveloped.	West: Undeveloped.					
1975	Topographic	The Site is depicted as located within a region of urbanized land use.						
through	Maps 🕌							
2012	15-minute	The surrounding vicinity is depicted as a developed urban region.						
1974	Aerial	The Site appears to be developed	Adjacent properties appeared to					
through	Photographs	with buildings and tennis courts.	be the following:					
2016	1:500		North: Undeveloped.					
		The surrounding vicinity appeared	South: Undeveloped and					
		to consist of a mix of residential	Residential.					
		and commercial use.	East: Country Club					
			West: Residential					

Representative aerial photographs and topographic maps are included in Appendix C.



# 4.2.3 City Directory Report

The EDR City Directory Report is a screening tool designed to assist environmental professionals in evaluating potential liability on a target property resulting from past activities. City directories generally include listings of residents or businesses organized both alphabetically and alphanumerically by street names and street addresses and are prepared for many urban and suburban areas of the United States dating back to the early 1900s.

Group Delta reviewed the city directory search prepared by EDR. The search was performed for the Site and the adjacent properties. According to the city directory, the Site was occupied by Braden Vic Tennis College in 1992. In 1995, the Site was occupied by Braden Enterprises Inc and Coto de Caza Realty Co. In 2000, Graham Services Inc, Robert C Pack, Stonefield Development Inc, and Zocala Development Corp resided on Site. From 2005 to 2014, the Site had various businesses including Stonefield Development, a holding company, a farmer's association, and a few organizations.

No City Directory listings reviewed present an environmental concern to the subject Site. The City Directory search results prepared by EDR are presented in Appendix C.





## 5.0 REGULATORY AGENCY RECORDS

## 5.1 Online Available Records

# 5.1.1 Department of Toxic Substances Control (DTSC)

Group Delta reviewed available files of the State of California DTSC published on the internet records database Envirostor. The purpose of this search was to identify any evidence of unauthorized releases of hazardous materials to the surface, subsurface soil, and groundwater.

The Site is not listed in the Envirostor database, and no cases within 0.5 miles of the Site are listed. No RECs were identified as a result of the Envirostor database review.

## 5.1.2 State Water Resources Control Board (SWRCB)

Group Delta reviewed available files through the online GeoTracker database maintained by the California SWRCB. GeoTracker maintains files related to UST facilities, LUSTs, site clean-ups, disposal sites, wells, and information related to hazardous materials and/or waste.

The Site was not identified on the GeoTracker database

One LUST/Cleanup Program Sites were identified within /2-mile of the Site. A summary of the case is provided below.

# 1. Coto de Caza General Store – 28472 Vista Del Verde, Coto De Caza

This facility is listed as a LUST cleanup site and is located approximately 0.3 miles southwest and cross-gradient from the Site. The case was opened in July 1994 then closed March 1995. The contaminant of concern included gasoline and potential media of concern included soil. No additional site history was available on GeoTracker. For more information regarding this site, refer to section 5.2 – Local Department Records.

# 5.1.3 Division of Oil, Gas, and Geothermal Resources (DOGGR)

Group Delta reviewed mapping available on the DOGGR website for oil and gas wells on or in the vicinity of the Project. The mapping did not include any oil and gas wells on, or within 1500 feet of the Site. No RECs were identified as a result of the DOGGR database review.

## 5.1.4 Office of California State Fire Marshall

Group Delta reviewed available files through the online National Pipeline Mapping System (NPMS) database maintained by the Office of California State Fire Marshal. NPMS is a Geographic Information System (GIS) database of pipeline information for the specific intent of emergency response. The database does not include natural gas lines or liquefied natural gas facilities.



No pipelines were mapped on or within 1500 feet of the Site. No RECs were identified as a result of the NPMS database review.

# 5.2 Local Department Records

We requested available records from the following two local agencies:

- 1. South Coast Air Quality Management District
- 2. Orange County Health Care Agency

# 5.2.1 South Coast Air Quality Management District

A search for SCAQMD records was conducted on the Facility Information Detail (FIND) website on October 9, 2018. According to the SCAQMD, no records for the Size are on file with the agency. The 23472 Vista Del Verde property was listed as a gasoline service station currently out of business.

# 5.2.2 Orange County Health Care Agency

A hazardous materials record request associated with the Site was submitted to the OCHCA on October 9, 2018. Group Delta also researched records on OCHCA's website for underground tank facilities listing, hazardous waste facilities listing, aboveground petroleum storage tank listing, non-petroleum underground storage tank cases, local oversight program lead cases, and industrial cleanup program cases.

According to the OCHCA, a complaint was filed with the agency on August 20, 2003. The report stated that an active photo laboratory once existed at 23335 Ave La Caza which at the time was already converted into office space. The complainant was concerned that chemicals were not adequately removed and that odors from the former photo lab were still detectable. The conclusion of the report stated the complaint was closed. Further elaboration on why the complaint was closed and if any actions were taken to mitigate odors was not provided in the report. Group Delta contacted the inspector in charge of the complaint on November 19, 2018. However, no response was provided from the OCHCA at the time of the submittal of this report.

The Coto de Caza General Store located at 23472 Vista Del Verde was listed under the local oversight program lead case. The case stated that gasoline-automotive substance was released to underlying soil. Groundwater samples were collected in the vicinity of the release and water was confirmed to have not been affected by the release. The case was closed March 14, 1995.

Based on the regulatory status of the property, this case is not considered a REC to the Site.



## 6.0 SITE RECONNAISSANCE

# 6.1 Methodology and Limiting Conditions

A site reconnaissance was performed on October 30, 2018 by Elaine Horng and Natalia Delgadillo of Group Delta. The Site was observed by traversing sidewalks and grassy areas by foot while noting evidence of environmental conditions. The Site was accessed from the parking lot southeast of the Site.

The purpose of the Site reconnaissance was to observe the present Site use and conditions as they relate to the possible presence of potentially hazardous substances and petroleum products. In addition, adjoining properties and roads were visually observed from the Site to identify land uses and the potential presence of structures, operations, activities, or environmental conditions that may involve the use, treatment, storage, disposal, or generation of hazardous wastes and/or petroleum products that may pose an environmental concern to the Site. Photographic documentation of the reconnaissance is included in Appendix B.

## 6.2 General Site Setting

The Site is comprised of 4.2-acres of developed land located north of Ave La Caza, east of residential housing, south of Via Alondra, and west of Coto Valley Country Club. This Site is currently used as office space.

# 6.3 Adjacent Properties Site Observations

The properties adjacent to the Site were observed from the Site to assess if they had potential to serve as RECs for the Site. A county slub, tennis courts and residential developments are located east, west and southeast of the Site, respectively. All properties adjacent to the Site were well-maintained and did not appear to be of environmental concern.

## 6.4 Site Visit Findings

The following observations were made during the site reconnaissance:

Several 5-gallon paint containers were observed stored onsite. The paint containers appeared to be in good condition and no leaks or spills from the containers was observed.

Common drainage courses that flow through the Site were also observed. The drainage courses appeared dry at the time of the Site Reconnaissance and no leaks, spills, odors were observed.

No observations of environmental significance were identified during the Site reconnaissance.



## 7.0 SIGNIFICANT DATA GAPS

# 7.1 Data Gaps

In general, a Data Gap is the inability to gather information as prescribed in the ASTM Standard Practice despite good faith efforts. This may include, but not be limited to, a lack of historical information, inability to interview knowledgeable individuals, or inspect portions of the Site.

No data gaps were encountered during this assessment.

## 7.2 Data Failures

The objective of reviewing historical information is to identify all obvious uses of the Site from first developed use or 1940, whichever is earlier, to identify the likelihood of previous uses resulting in a REC. Generally, a Data Failure is when all obvious uses of the site cannot be determined despite gathering and reviewing all of the standard historical sources that are reasonably ascertainable. A historical source is considered reasonably ascertainable if it is (1) publicly available; (2) obtainable within a reasonable period of time and at a reasonable cost, and; (3) practically reviewable.

The Site uses were identified back to 1902. Therefore, data failure was not encountered during the course of this assessment.



## 8.0 FINDINGS AND CONCLUSIONS

Group Delta has performed a Phase I ESA for CGV Coto, LLC for a 4.2-acres land located north of Ave La Caza, east of residential housing, south of Via Alondra, and west of Coto Valley Country Club in the Coto de Caza, Orange County. This ESA was conducted in general accordance with the scope of work, under guidance provided by the ASTM E1527-13 standard, and in a manner generally consistent with the agreement between the Client and Group Delta for this type of report.

The information procured during this investigation was used to identify, to the extent practical and within the limitations of the Scope, RECs associated with the Site due to current or past land use. No RECs were identified during this assessment.

The following are noteworthy considerations for the Site:

• Numerous structures onsite may contain hazardous building materials including asbestos and lead-based paint.



## 9.0 OPINIONS

We have performed a Phase I ESA of the subject Site in accordance with the scope of work and limitations of ASTM E1527-13. The information procured during this investigation was used to identify, to the extent practical and within the limitations of the Scope, RECs associated with the Site due to current or past land use. This assessment has revealed no evidence of RECs at the Site. Based upon the findings and conclusions, Group Delta is providing the following opinion:

• A hazardous building materials survey should be conducted on the Site's structures prior to demolition.





## 10.0 DEVIATIONS

There were no deviations to the ASTM Standard Practice associated with the preparation and development of this Phase I ESA.





## 11.0 REFERENCES

California Department of Toxic Substances Control, EnviroStor Database, October 18, 2018. www.envirostor.dtsc.ca.gov.

Department of Transportation, National Pipeline Mapping System, October 18, 2018 https://www.npms.phmsa.dot.gov/PublicViewer/,

Environmental Data Resources, Inc., The EDR Radius Map Report with GeoCheck dated October 9, 2018.

Environmental Data Resources, Inc., Certified Sanborn Map Report dated October 9, 2018.

Environmental Data Resources, Inc., Historical Topographic Map Report dated October 9, 2018.

Environmental Data Resources, Inc., The EDR-City Directory Image Report dated October 15, 2018.

Environmental Data Resources, Inc. Aerial Photo Decade Package dated October 12, 2018.

Google Maps, http://maps.google.com

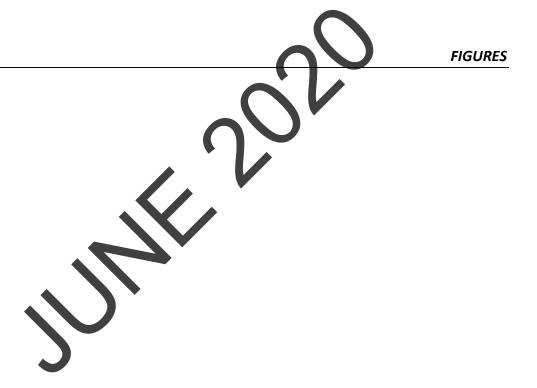
Office of California State Fire Marshal, October 12, 2018. <a href="http://osfm.fire.ca.gov/pipeline/pipeline/mapping.php">http://osfm.fire.ca.gov/pipeline/pipeline/pipeline/mapping.php</a>.

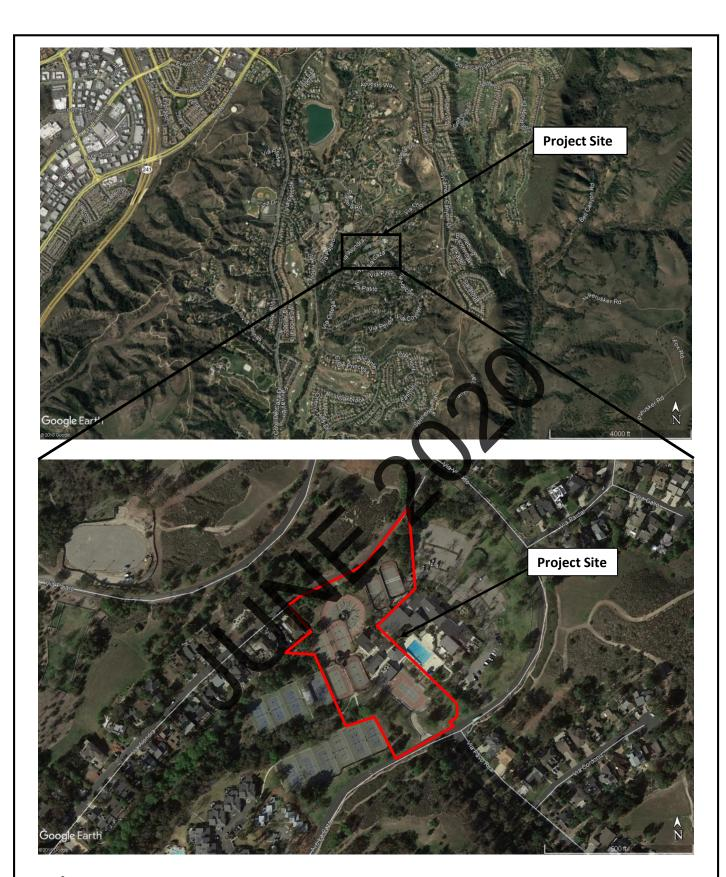
State of California, Division of Oil, Gas, and Geothermal Resources, October 12, 2018. <a href="http://www.consrv.ca.gov/DOS/index.ptm">http://www.consrv.ca.gov/DOS/index.ptm</a>.

State Water Resources Control Board, GeoTracker Database, October 12, 2018. http://geotracker.waterboards.ca.gov/.

File Review, Orange County Health Care Agency, Santa Ana, CA, November 19, 2018.







Reference: Google Earth



GDC Project No. EN382

# **Project Location Map**

Phase I Environmental Site Assessment 23333 and 23335 Ave La Caza Coto De Caza, CA

Figure 1

APPENDIX A
PRELIMINARY TITLE REPORT

# COMMITMENT FOR TITLE INSURANCE

# Issued by

# **Fidelity National Title Insurance Company**

Fidelity National Title Insurance Company, a Florida corporation ("Company"), for a valuable consideration, commits to issue its policy or policies of title insurance, as identified in Schedule A, in favor of the Proposed Insured named in Schedule A, as owner or mortgagee of the estate or interest in the land described or referred to in Schedule A, upon payment of the premiums and charges and compliance with the Requirements; all subject to the provisions of Schedules A and B and to the Conditions of this Commitment.

This Commitment shall be effective only when the identity of the Proposed Insured and the amount of the policy or policies committed for have been inserted in Schedule A by the Company.

All liability and obligation under this Commitment shall cease and terminate 6 months after the Effective Date or when the policy or policies committed for shall issue, whichever first occurs, provided that the failure to issue the policy or policies is not the fault of the Company.

The Company will provide a sample of the policy form upon request.

IN WITNESS WHEREOF, Fidelity National Title Insurance Company has eaused its corporate name and seal to be affixed by its duly authorized officers on the date shown in Schedule A.

Countersigned by:

Authorized Signature

Randy Quirk, President
Attest:

Michael Gravelle, Secretary

27C101 (6/06) ALTA Commitment – 2006



# **Fidelity National Title Insurance Company**

## **SCHEDULE A**

Name and Address of Title Insurance Company: Fidelity National Title Company

1300 Dove Street, Suite 310 Newport Beach, CA 92660

Title Officer: Mike Brinkman (MA) Escrow Officer: Bobbie Purdy

Order No.: 002-25006250-1MB

1. Effective Date: April 6, 2017 at 7:30 a.m.

2. Policy or Policies to be issued:

a. CLTA Standard Coverage Policy (04-08-14) \$TBD

Proposed Insured:

**TBD** 

b. None \$0.00

Proposed Insured:

c. None \$0.00

Proposed Insured:

3. The estate or interest in the land described or referred to in this Commitment is:

A Fee as to Parcel(s) 1A and 2A

Easement(s) more fully described below as to Parcel(s) 1B, 1C, 1D, 1E, 1F, 1G, 2B, 2C, 2D, 2E, 2F and 2G

4. Title to the estate or interest in the land is at the Effective Date <u>vested in:</u>

COTO VALLEY OFFICE COMPLEX, LLC, a California limited liability company, as to Parcel 1

COTO VALLEY TENNIS COMPLEX, LLC, as to Parcel 2

5. The land referred to in this Commitment is described as follows:

See Exhibit A attached hereto and made a part hereof.

27C101A (6/06) 1 ALTA Commitment – 2006

Amount

## **EXHIBIT A**

## LEGAL DESCRIPTION

THE LAND REFERRED TO HEREIN BELOW IS SITUATED IN THE UNINCORPORATED AREA OF ORANGE, COUNTY OF ORANGE, STATE OF CALIFORNIA, AND IS DESCRIBED AS FOLLOWS:

## PARCEL 1:

## PARCEL A:

THAT PORTION OF LOTS 404, 415 AND 416 OF <u>TRACT NO. 6970</u>, IN THE UNINCORPORATED AREA OF ORANGE, COUNTY OF ORANGE, STATE OF CALIFORNIA, AS SHOWN ON A MAP FILED IN <u>BOOK 263</u>, <u>PAGES 1 THROUGH 12</u>, <u>INCLUSIVE OF MISCELLANEOUS MAPS</u>, RECORDS OF ORANGE COUNTY, CALIFORNIA, DESCRIBED AS FOLLOWS:

PARCEL 2 AS SHOWN ON THAT CERTAIN LOT LINE ADJUSTMENT LL 89-067, RECORDED SEPTEMBER 29, 1989 AS INSTRUMENT NO. 89-525274 OF OFFICIAL RECORDS OF ORANGE COUNTY, CALIFORNIA.

EXCEPTING THEREFROM ONE-HALF (1/2) OF ALL RIGHTS TO OIL, GAS, PETROLEUM, HYDROCARBON SUBSTANCES AND OTHER MINERALS AND GASES BELOW A DEPTH OF 500 FEET MEASURED VERTICALLY FROM THE PRESENT SURFACE OF THE SUBJECT PROPERTY, WITHOUT THE RIGHT OF SURFACE ENTRY AND WITHOUT THE RIGHT OF ENTRY WITH N SAID 500 FEET, AS RESERVED BY ERNEST A. BRYANT JR. AND JUDITH TILT BRYANT IN DEED RECORDED SEPTEMBER 24, 1963 IN BOOK 6729, PAGE 443 OF OFFICIAL RECORDS.

#### PARCEL B:

A NONEXCLUSIVE EASEMENT APPURTENANT TO PARCEL "A" ABOVE FOR INGRESS AND EGRESS OVER LOT A AND LOT L OF TRACT NO. 507, AS SHOWN ON A MAP RECORDED IN BOOK 432, PAGES 21 THROUGH 38, INCLUSIVE OF MISCELLA FOUR MAPS, IN THE OFFICE OF THE ORANGE COUNTY RECORDER.

## **PARCEL C:**

A NONEXCLUSIVE EASEMENT APPURTENANT TO PARCEL "A" ABOVE FOR INGRESS AND EGRESS OVER LOTS A THROUGH T INCLUSIVE, OF <u>TRACT NO. 6970</u>, AS SHOWN ON A MAP RECORDED IN <u>BOOK 263</u>, <u>PAGES 1 THROUGH 12</u>, <u>INCLUSIVE OF MISCELLANEOUS MAPS</u>, IN THE OFFICE OF THE ORANGE COUNTY RECORDER.

### PARCEL D:

A NONEXCLUSIVE EASEMENT APPURTENANT TO PARCEL "A" ABOVE FOR PEDESTRIAN ACCESS, INGRESS AND EGRESS OVER THOSE PORTIONS OF PARCEL NO. 2 OF SAID LOT LINE ADJUSTMENT LL 88-086, AND THOSE PORTIONS OF PARCEL NO. 2, AS SHOWN ON THE EXHIBIT "B" (MAP) WHICH IS ATTACHED TO THAT CERTAIN "LOT LINE ADJUSTMENT LL 89-067", RECORDED ON SEPTEMBER 29, 1989 AS INSTRUMENT NO. 89-525274 OF OFFICIAL RECORDS OF ORANGE COUNTY, CALIFORNIA, WHICH ARE (A) IMPROVED OR UTILIZED AS SIDEWALKS, WALKWAYS OR PEDESTRIAN FOOTPATHS, AND (B) IN THE CASE OF SIDEWALKS, WALKWAYS OR PEDESTRIAN FOOTPATHS LOCATED ON PARCEL NO. 2 OF SAID LOT LINE ADJUSTMENT LL 88-086, ARE LOCATED OUTSIDE THE PERIMETER BOUNDARIES OF THE TENNIS COURTS AND OTHER IMPROVEMENTS LOCATED ON SAID PARCEL NO. 2 OF LOT LINE ADJUSTMENT LL 88-086.

# PARCEL E:

27C101A (6/06) 2 ALTA Commitment – 2006



# EXHIBIT A (Continued)

A NONEXCLUSIVE EASEMENT APPURTENANT TO PARCEL "A" ABOVE FOR ACCESS, INGRESS AND EGRESS FOR PURPOSES OF PARKING NOT MORE THAN TWENTY-FIVE (25) PASSENGER VEHICLES ON THOSE PORTIONS OF PARCEL NO. 1, OF SAID LOT LINE ADJUSTMENT LL 89-067, WHICH ARE IMPROVED AS A PARKING FACILITY FOR PASSENGER VEHICLES, TOGETHER WITH A NONEXCLUSIVE EASEMENT OF PEDESTRIAN ACCESS, INGRESS AND EGRESS OVER THOSE PORTIONS OF PARCEL NO. 1 OF SAID LOT LINE ADJUSTMENT LL 89-067 WHICH ARE (A) IMPROVED OR UTILIZED AS PARKING FACILITIES, SIDEWALKS, WALKWAYS OR PEDESTRIAN FOOTPATHS, AND (B) ARE LOCATED OUTSIDE THE PERIMETER BOUNDARIES OF THE BUILDINGS AND FENCED PATIO/SWIMMING POOL COMPLEX LOCATED ON PARCEL NO. 1 OF SAID LOT LINE ADJUSTMENT LL 89-067.

### PARCEL F:

A NONEXCLUSIVE EASEMENT APPURTENANT TO PARCEL "A" ABOVE TO PLACE AND MAINTAIN AN IDENTIFICATION AND TRAFFIC DIRECTION SIGN AT EACH STREET ENTRANCE TO PARCEL NO. 1 OF LOT LINE ADJUSTMENT LL 89-067, AND AT SUCH OTHER LOCATIONS ON SAID PARCEL NO. 1 OF LOT LINE ADJUSTMENT LL 89-067 AND PARCEL NO. 2 OF LOT LINE ADJUSTMENT LL 88-086, AS MAY BE REASONABLY NECESSARY TO DIRECT PEDESTRIAN AND VERICULAR, TRAFFIC TO PARCEL NO. 1 OF LOT LINE ADJUSTMENT LL 89-067 AND TO THE PARKING SPACES LOCATED ON SAID PARCEL NO. 1 OF LOT LINE ADJUSTMENT LL 89-067.

#### PARCEL G:

A NON-EXCLUSIVE EASEMENT APPURTENANT TO PARCIL "A" ABOVE FOR INGRESS AND EGRESS, OVER THAT PORTION OF CANADA GOBERI ADORA, NOW KNOWN AS COTO DE CAZA DRIVE, WITHIN TRACT NO. 9507, AS SHOWN ON A MAP FILED IN BOOK 432, PAGES 21 THROUGH 38, INCLUSIVE OF MISCELLANEOUS MAPS, RECORDS OF ORANGE COUNTY, CALIFORNIA, BEING THAT PORTION VACATED BY RESOLUTION OF THE BOARD OF SUPERVISIONS ORANGE COUNTY, CALIFORNIA, RECORDED APRIL 29, 1987 AS INSTRIVIENT. D. 87-237610 OF OFFICIAL RECORDS, LYING EASTERLY OF THE NORTHERLY CONTINUATION OF THE WESTERLY LINE OF LOT L OF SAID TRACT NO. 9507.

APN: 804-231-04

**PARCEL 2:** 

**PARCEL A:** 

THAT PORTION OF LOTS 403, 404 AND 415 OF <u>TRACT NO. 6970</u>, AS SHOWN ON A MAP FILED IN <u>BOOK 263, PAGES 1 THROUGH 12</u>, <u>INCLUSIVE OF MISCELLANEOUS MAPS</u>, RECORDS OF ORANGE COUNTY, CALIFORNIA, BEING MORE PARTICULARLY DESCRIBED AS FOLLOWS:

PARCEL 4, AS SHOWN ON THE EXHIBIT "B" (MAP) WHICH IS ATTACHED TO THAT CERTAIN "LOT LINE ADJUSTMENT LL 88-086" RECORDED ON FEBRUARY 16, 1989 AS <u>INSTRUMENT NO. 89-82334 OF OFFICIAL RECORDS</u> OF ORANGE COUNTY, CALIFORNIA.

EXCEPTING THEREFROM ONE-HALF (1/2) OF ALL RIGHTS TO OIL, GAS, PETROLEUM, HYDROCARBON SUBSTANCES, AND OTHER MINERALS AND GASES BELOW A DEPTH OF 500 FEET MEASURED VERTICALLY FROM THE PRESENT SURFACE OF THE PROPERTY, WITHOUT THE RIGHT OF SURFACE ENTRY AND WITHOUT THE RIGHT OF ENTRY WITHIN SAID 500 FEET, AS RESERVED BY ERNEST A.

27C101A (6/06) 3 ALTA Commitment – 2006

# EXHIBIT A (Continued)

BRYANT, JR., AND JUDITH TILT BRYANT, HUSBAND AND WIFE, IN THE DEED RECORDED SEPTEMBER 24, 1963 IN <u>BOOK 6729</u>, <u>PAGE 443 OFFICIAL RECORDS</u>.

ALSO EXCEPTING THEREFROM ALL REMAINING MINERALS, OIL, GAS, PETROLEUM, OTHER HYDROCARBON SUBSTANCES AND GEOTHERMAL HEAT, AS WELL AS ALL WATER AND RIPARIAN RIGHTS IN OR UNDER OR WHICH MAY BE PRODUCED FROM THE PROPERTY AND THE PERPETUAL RIGHT OF EXPLORING AND PROSPECTING FOR, AND DEVELOPING, PRODUCING, EXTRACTING, AND TAKING SAID MINERALS, OIL, GAS, PETROLEUM, OTHER HYDROCARBON SUBSTANCES AND GEOTHERMAL HEAT FROM THE PROPERTY BY MEANS OF MINES, SHAFTS, TUNNELS, WELLS, DERRICKS OR OTHER EQUIPMENT FROM SURFACE LOCATIONS ON ADJOINING OR NEIGHBORING LAND OR LYING OUTSIDE OF THE PROPERTY INCLUDING THE RIGHT TO WHIPSTOCK OR DIRECTIONALLY DRILL AND MINE FROM LANDS OTHER THAN THE PROPERTY, AND TO BOTTOM SUCH WHIPSTOCKED OR DIRECTIONALLY DRILLED WELLS, TUNNELS AND SHAFTS UNDER AND BENEATH OR BEYOND THE EXTERIOR LIMITS OF THE PROPERTY, AND TO REDRILL, RETUNNEL, EQUIP, MAINTAIN, REPAIR, DEEPEN AND OPERATE ANY SUCH WELLS OR MINES, IT BEING UNDERSTOOD, HOWEVER, THAT THE OWNER OF SUCH MINERALS, VIL, G.S, PETROLEUM, OTHER HYDROCARBON SUBSTANCES AND GEOTHERMAL HEAT, AS SET FORTH ABOVE, SHALL HAVE NO RIGHT TO ENTER UPON THE SURFACE OF THE PROPERTY NOW TO USE ANY OF THE PROPERTY OR ANY PORTION THEREOF ABOVE A PLANE PARALLEL TO AND 500 PEET BELOW THE PRESENT SURFACE OF THE PROPERTY FOR ANY OF THE PURPOSES SPECIALED HEREIN, AS RESERVED BY COTO DE CAZA LTD., IN THE DEED RECORDED OCTOBER 13, 1989 AS <u>INSTRUMENT NO. 89-530115 OF</u> OFFICIAL RECORDS.

## **PARCEL B:**

A NONEXCLUSIVE EASEMENT APPURTENANT TO PARCEL "A" ABOVE FOR INGRESS AND EGRESS OVER LOT A AND LOT L OF <u>TRACT NO. 2507</u>, AS SHOWN ON A MAP RECORDED IN <u>BOOK 432</u>, <u>PAGES 21 THROUGH 38</u>, <u>INCLUSIVE OF MISCELLA NEOUS MAPS</u>, IN THE OFFICE OF THE ORANGE COUNTY RECORDER.

#### PARCEL C:

A NONEXCLUSIVE EASEMENT APPURIENANT TO PARCEL "A" ABOVE FOR INGRESS AND EGRESS OVER LOT A THROUGH T, INCLUSIVE, OF <u>TRACT NO. 6970</u>, AS SHOWN ON A MAP RECORDED IN <u>BOOK 263, PAGES 1 THROUGH 12</u>, IN <u>CLUSIVE OF MISCELLANEOUS MAPS</u>, IN THE OFFICE OF THE ORANGE COUNTY RECORDER.

## PARCEL D:

A NONEXCLUSIVE EASEMENT APPURTENANT TO PARCEL "A" ABOVE FOR PEDESTRIAN ACCESS, INGRESS AND EGRESS OVER THOSE PORTION OF PARCEL NO. 2 OF SAID LOT LINE ADJUSTMENT LL 88-086 AND THOSE PORTIONS OF PARCEL NO. 2, AS SHOWN ON THE EXHIBIT "B" (MAP) WHICH IS ATTACHED TO THAT CERTAIN "LOT LINE ADJUSTMENT LL 89-067" RECORDED ON SEPTEMBER 29, 1989 AS INSTRUMENT NO. 89 525274 OF OFFICIAL RECORDS OF ORANGE COUNTY, CALIFORNIA, WHICH ARE (A) IMPROVED OR UTILIZED AS SIDEWALKS, WALKWAYS OR PEDESTRIAN FOOTPATHS, AND (B) IN THE CASE OF SIDEWALKS, WALKWAYS OR PEDESTRIAN FOOTPATHS LOCATED ON PARCEL NO. 2 OF SAID LOT LINE ADJUSTMENT LL 88-086, LOCATED OUTSIDE THE PERIMETER BOUNDARIES OF THE TENNIS COURTS AND OTHER IMPROVEMENTS LOCATED ON SAID PARCEL NO. 2 OF LOT LINE ADJUSTMENT LL 88-086.

## PARCEL E:

27C101A (6/06) 4 ALTA Commitment – 2006



# EXHIBIT A (Continued)

A NONEXCLUSIVE EASEMENT APPURTENANT TO PARCEL "A" ABOVE FOR ACCESS, INGRESS AND EGRESS FOR PURPOSES OF PARKING NOT MORE THAN TWENTY-FIVE (25) PASSENGER VEHICLES ON THOSE PORTIONS OF PARCEL NO. 1 OF SAID LOT LINE ADJUSTMENT LL 89-067 WHICH ARE IMPROVED AS A PARKING FACILITY FOR PASSENGER VEHICLES, TOGETHER WITH A NONEXCLUSIVE EASEMENT OF PEDESTRIAN ACCESS, INGRESS AND EGRESS OVER THOSE PORTIONS OF PARCEL NO. 1 OF SAID LOT LINE ADJUSTMENT LL 89-067 WHICH ARE (A) IMPROVED OR UTILIZED AS PARKING FACILITIES, SIDEWALKS, WALKWAYS OR PEDESTRIAN FOOTPATHS, AND (B) ARE LOCATED OUTSIDE THE PERIMETER BOUNDARIES OF THE BUILDINGS AND FENCED PATIO/SWIMMING POOL COMPLEX LOCATED ON PARCEL NO. I OF SAID LOT LINE ADJUSTMENT LL 89-067.

#### PARCEL F:

A NONEXCLUSIVE EASEMENT APPURTENANT TO PARCEL "A" ABOVE TO PLACE AND MAINTAIN AN IDENTIFICATION AND TRAFFIC DIRECTION SIGN AS EACH STREET ENTRANCE TO PARCEL NO. 1 OF LOT LINE ADJUSTMENT LL 89-067, AND AT SUCH OTHER LOCATIONS ON SAID PARCEL NO. 1 OF LOT LINE ADJUSTMENT LL 89-067 AND PARCEL NO. 2 OF LOT LINE ADJUSTMENT LL 88-086, AS MAY BE REASONABLY NECESSARY TO DIRECT PEDESTRIAN AND XENCULAR TRAFFIC TO PARCEL NO. 1 OF LOT LINE ADJUSTMENT LL 89-067 AND TO THE PARKING SPACES LOCATED ON SAID PARCEL NO. 1 OF LOT LINE ADJUSTMENT LL 89-067.

#### PARCEL G:

A NON-EXCLUSIVE EASEMENT APPURTENANT TO PARCUL "A" ABOVE FOR INGRESS AND EGRESS, OVER THAT PORTION OF CANADA GOBERI ADOKA, NOW KNOWN AS COTO DE CAZA DRIVE, WITHIN TRACT NO. 9507, AS SHOWN ON A MAP FILED IN BOOK 432, PAGES 21 THROUGH 38, INCLUSIVE OF MISCELLANEOUS MAPS, RECORDS OF ORANGE COUNTY CALIFORNIA, BEING THAT PORTION VACATED BY RESOLUTION OF THE BOARD OF SUPERVISORS ORANGE COUNTY, CALIFORNIA, RECORDED APRIL 29, 1987 AS INSTRIVIENT. D. 87-237610 OF OFFICIAL RECORDS, LYING EASTERLY OF THE NORTHERLY CONTINUATION OF THE WESTERLY LINE OF LOT L OF SAID TRACT NO. 9507.

APN: 804-231-02

## **SCHEDULE B – SECTION I**

## REQUIREMENTS

- (A) Pay the agreed amounts for the interest in the Land and/or the Mortgage to be insured.
- (B) Pay Us the premiums, fees and charges for the Policy.
- (C) Documents Satisfactory to Us creating the interest in the Land and/or the Mortgage to be insured must be signed, delivered and recorded.
- (D) You must tell us in writing the name of anyone not referred to in this commitment who will get an interest in the Land or who will make a loan on the Land. We may then make additional requirements or exceptions.
- (E) Release(s) or Reconveyance(s) of Item No(s). 23, 24, 25, 26 and 27.
- (F) The Company will require the following documents for review prior to the issuance of any title insurance predicated upon a conveyance or encumbrance from the entity named below:

Limited Liability Company: Coto Valley Office Complex, LLC, a California limited liability company

- a) A copy of its operating agreement, if any, and any and all amendments, supplements and/or modifications thereto, certified by the appropriate manager or member
- b) If a domestic Limited Liability Company, a copy of its Articles of Organization and all amendments thereto with the appropriate filing stamps
- c) If the Limited Liability Company is member-managed, a full and complete current list of members certified by the appropriate manager or member
- d) If the Limited Liability Company was formed in a foreign jurisdiction, evidence, satisfactory to the Company, that it was validly formed is in good standing and authorized to do business in the state of origin
- e) If less than all members, or managers, as appropriate, will be executing the closing documents, furnish evidence of the authority of those signing.

The Company reserves the right to add additional items or make further requirements after review of the requested documentation.



# **SCHEDULE B - Section I** (Continued)

(G) The Company will require the following documents for review prior to the issuance of any title insurance predicated upon a conveyance or encumbrance from the entity named below:

Limited Liability Company: Coto Valley Tennis Complex, LLC

- A copy of its operating agreement, if any, and any and all amendments, supplements and/or modifications a) thereto, certified by the appropriate manager or member
- b) If a domestic Limited Liability Company, a copy of its Articles of Organization and all amendments thereto with the appropriate filing stamps
- If the Limited Liability Company is member-managed, a full and complete current list of members certified c) by the appropriate manager or member
- If the Limited Liability Company was formed in a foreign jurisdiction d) evidence, satisfactory to the Company, that it was validly formed, is in good standing and author ed to do business in the state of origin
- e) If less than all members, or managers, as appropriate, will be executing the closing documents, furnish evidence of the authority of those signing.

The Company reserves the right to add additional items or make further requirements after review of the requested documentation.

(H) The Company will require the following documents for review for to the issuance of any title insurance predicated upon a conveyance or encumbrance from the entity named below:

rand Village, LLC (Buyer) Limited Liability Company: California

- A copy of its operating agreement, and any and all amendments, supplements and/or modifications a) thereto, certified by the appropriate manager or member
- If a domestic Limited Liability Company, a copy of its Articles of Organization and all amendments thereto b) with the appropriate filing stamps
- c) If the Limited Liability Company is member-managed, a full and complete current list of members certified by the appropriate manager or member
- If the Limited Liability Company was formed in a foreign jurisdiction, evidence, satisfactory to the d) Company, that it was validly formed, is in good standing and authorized to do business in the state of origin
- e) If less than all members, or managers, as appropriate, will be executing the closing documents, furnish evidence of the authority of those signing.

The Company reserves the right to add additional items or make further requirements after review of the requested documentation.



ALTA Commitment – 2006

27C101BI (6/06)

# SCHEDULE B – Section I (Continued)

(I) The Company will require the following documents for review prior to the issuance of any title insurance predicated upon a conveyance or encumbrance by the corporation named below:

Name of Corporation: Stonefield Development, Inc.

- a) A Copy of the corporation By-laws and Articles of Incorporation
- b) An original or certified copy of a resolution authorizing the transaction contemplated herein
- c) If the Articles and/or By-laws require approval by a 'parent' organization, a copy of the Articles and By-laws of the parent

The Company reserves the right to add additional items or make further requirements after review of the requested documentation.

(J) In order to complete this report, the Company requires a Statement of Information to be completed by the following party(s),

Party(s): All Parties

The Company reserves the right to add additional items or make furthed requirements after review of the requested Statement of Information.

NOTE: The Statement of Information is necessary to complete the search and examination of title under this order. Any title search includes matters that are indexed by name only, and having a completed Statement of Information assists the Company in the elimination of certain matters which appear to involve the parties but in fact affect another party with the same or similar name. Be assured that the Statement of Information is essential and will be kept strictly confidencial to this file.

(K) Unrecorded matters which may be disclosed by an Owner's Affidavit or Declaration. A form of the Owner's Affidavit/Declaration is attached to this Preliminary Report/Commitment. This Affidavit/Declaration is to be completed by the record owner of the land and submitted for review prior to the closing of this transaction. Your prompt attention to this requirement will help avoid delays in the closing of this transaction. Thank you.

The Company reserves the right to add additional items or make further requirements after review of the requested Affidavit/Declaration.

## END OF SCHEDULE B - SECTION I

27C101BI (6/06) 8 ALTA Commitment – 2006

Converget American Land Title Association All rights reserved. The use of this Form is restricted to ALTA licensees and ALTA

## **SCHEDULE B – SECTION II**

## **EXCEPTIONS**

Schedule B of the policy or policies to be issued will contain exceptions to the following matters unless the same are disposed of to the satisfaction of the Company:

- A. Defects, liens, encumbrances, adverse claims or other matters, if any, created, first appearing in the public records or attaching subsequent to the Effective Date but prior to the date the proposed Insured acquires for value of record the estate or interest or mortgage thereon covered by this Commitment.
- B. Property taxes, which are a lien not yet due and payable, including any assessments collected with taxes to be levied for the fiscal year 2017-2018.
- C. Property taxes, including any personal property taxes and any assessments collected with taxes, are as follows:

Tax Identification No.: 804-231-02 Fiscal Year: 2016-2017 1st Installment: \$5,396.24, PAID

2nd Installment: \$5,396.24, DELINQUENT (Delinquent after April 10)

Penalty and Cost: \$562.62 Homeowners Exemption: \$0.00 Code Area: 82-106

Property taxes, including any personal property taxes and any assessments collected with taxes, are as follows:

Tax Identification No.: 804-231-04 Fiscal Year: 2016-2017 1st Installment: \$2,181.19, PAIR

2nd Installment: \$2,181.19, DELINOCENT (Delinquent after April 10)

Penalty and Cost: \$241.11 Homeowners Exemption: \$0.00 Code Area: \$2-106

- D. The lien of supplemental or escaped assessments of property taxes, if any, made pursuant to the provisions of Chapter 3.5 (commencing with Section 75) or Part 2, Chapter 3, Articles 3 and 4, respectively, of the Revenue and Taxation Code of the State of California as a result of the transfer of title to the vestee named in Schedule A or as a result of changes in ownership or new construction occurring prior to Date of Policy.
- 1. Water rights, claims or title to water, whether or not disclosed by the public records.
- 2. Easement(s) for the purpose(s) shown below and rights incidental thereto, as granted in a document:

Granted to: Southern California Edison Company

Purpose: Public utilities
Recording Date: September 17, 1969

Recording No: Book 9081, Page 434 of Official Records

Affects: A portion of said land as more particularly described in said document

# SCHEDULE B – Section II (Continued)

3. Easement(s) for the purpose(s) shown below and rights incidental thereto as delineated or as offered for dedication, on the map of said <u>Tract No. 6970;</u>

Purpose: Sewer

Affects: Portions of Lots 404 and 415 as shown on said map

4. Recitals as shown on that certain Tract No. 6970, which among other things recites:

The streets within this Tract are not acceptable as public streets, unless the street sections are improved to County standards

Reference is hereby made to said document for full particulars.

5. Recitals as shown on that certain <u>Tract No. 6970</u>, which among other things recites:

This area subject to flood hazard, over portions of Lots 403, 404, 406, 418, 419, 424, 425, 426, 427, 428, 429, 430, 431, 432 and portions of Lots A, C, D, F, L, P, R, S and T.

Reference is hereby made to said document for full particulars,

6. Recitals as shown on that certain <u>Tract No. 6970</u>, which among other things recites:

Land usages per zoning Case No. Z C 69-6 is for clubhouse and recreation facilities purposes.

Note: On August 08, 1995, the Orange County Board of Supervisors adopted the "Coto De Caza Specific Plan, Amendment 3" (Zone Change 92-9) in which the herein described land known as P.A. 20 is designated as Commercial.

Reference is hereby made to said document for full particulars.

7. Covenants, conditions and restrictions but omitting any covenants or restrictions, if any, including but not limited to those based upon race, color, religion, sex, sexual orientation, familial status, marital status, disability, handicap, national origin, citizenship, immigration status, primary language, ancestry, source of income, gender, gender identity, gender expression, medical condition or genetic information, as set forth in applicable state or federal laws, except to the extent that said covenant or restriction is permitted by applicable law, as set forth in the document

Recording Date: February 04, 1970

Recording No: <u>Book 9209, Page 277 of Official Records</u>

Said covenants, conditions and restrictions provide that a violation thereof shall not defeat the lien of any mortgage or deed of trust made in good faith and for value.

Modification(s) of said covenants, conditions and restrictions

Recording Date: March 27, 1974

Recording No: Book 11104, Page 968 of Official Records

#### SCHEDULE B - Section II (Continued)

Modification(s) of said covenants, conditions and restrictions

Recording Date: April 03, 1975

Recording No: Book 11370, Page 1473 of Official Records

Modification(s) of said covenants, conditions and restrictions

Recording Date: December 13, 1977

Recording No: Book 12490, Page 1042 of Official Records

8. A perpetual non-exclusive easement conveyed to Santa Margarita Water District for sewer purposes, together with incidental appurtenances, connections and structures, over a portion of said land and other land, recorded January 30, 1974 in Book 11066, Page 1200 of Official Records, affects a portion of said land.

Note: A portion of the herein described easement was quitclaimed by deed ecorded February 26, 1987 as Instrument No. 87-105354 of Official Records. Reference being hereby nade the record thereof for full particulars.

granted in a document: 9. Easement(s) for the purpose(s) shown below and rights incidental thereto, a

Granted to: Southern California Edison Compan

Public utilities Purpose: Recording Date: August 05, 1974

Recording No: Book 11213, Page 862 of Official

A portion of said land as more particularly described in said document Affects:

10. Easement(s) for the purpose(s) shown below ights incidental thereto, as granted in a document:

Granted to: lectric Company San Diego Gas &

Purpose: Public utilities Recording Date:

June`

Recording No: e 1238 of Official Records Book 1

Affects: portion of said land as more particularly described in said document

11. Easement(s) for the purpos (s) shown below and rights incidental thereto, as granted in a document:

outhern California Edison Company Granted to:

Public utilities Purpose: August 01, 1979 Recording Date:

Recording No: Book 13253, Page 676 of Official Records

A portion of said land as more particularly described in said document Affects:

- 12. The effect of a map purporting to show the land and other property, filed in Book 131, Page 2 of Records of Survey.
- The effect of a development plan, entitled "Second Amendment to the Coto De Caza Specific Plan", as adopted by 13. the Orange County Board of Supervisors, which recorded April 25, 1986 as Instrument No. 86-165530 of Official Records, the second amendment supersedes the original Coto De Caza Specific Plan which recorded November 18, 1982 as Instrument No. 82-406824 of Official Records, and the first revised Coto De Caza Specific Plan which recorded November 14, 1984 as Instrument No. 84-467346 of Official Records.

27C101BII (6/06) ALTA Commitment - 2006

# SCHEDULE B – Section II (Continued)

14. Covenants, conditions and restrictions but omitting any covenants or restrictions, if any, including but not limited to those based upon race, color, religion, sex, sexual orientation, familial status, marital status, disability, handicap, national origin, citizenship, immigration status, primary language, ancestry, source of income, gender, gender identity, gender expression, medical condition or genetic information, as set forth in applicable state or federal laws, except to the extent that said covenant or restriction is permitted by applicable law, as set forth in the document

Recording Date: March 05, 1984

Recording No: 84-092424 of Official Records

Said covenants, conditions and restrictions provide that a violation thereof shall not defeat the lien of any mortgage or deed of trust made in good faith and for value.

and Re-Recording Date: March 21, 2001

and Re-Recording No: 20010161718 of Official Records

15. Covenants, conditions and restrictions but omitting any covenants or restrictions, if any, including but not limited to those based upon race, color, religion, sex, sexual orientation, familial status, marital status, disability, handicap, national origin, citizenship, immigration status, primary language, ancestry, source of income, gender, gender identity, gender expression, medical condition or genetic information, as set forth in applicable state or federal laws, except to the extent that said covenant or restriction is permitted by applicable law, as set forth in the document

Recording Date: October 29, 1987

Recording No: <u>87-603210 of Official Records</u>

Said covenants, conditions and restrictions provide that a violation thereof shall not defeat the lien of any mortgage or deed of trust made in good faith and for value.

16. Easement(s) for the purpose(s) shown below and rights incidental thereto, as granted in a document:

Granted to: Santa Margarita Water District

Purpose: Pipelines

Recording Date: February 24, 1988

Recording No: 88-081343 of Official Records

Affects: A sortion of said land as more particularly described in said document

17. Matters contained in that certain document

Entitled: Coto De Caza Development Agreement

Executed by: Coto De Caza, Ltd., a California limited partnership, and the County of Orange, a

political subdivision

Recording Date: May 05, 1988

Recording No: 88-209172 of Official Records

Reference is hereby made to said document for full particulars.

18. Easements, covenants and conditions contained in the deed from Coto De Caza Ltd., a California limited partnership, as Grantor, to Victor K. Braden and Melody Braden, husband and wife, as community property, as Grantee, recorded October 03, 1989 as <a href="Instrument No. 89-530115">Instrument No. 89-530115</a> of Official Records. Reference being made to said document for full particulars.

# SCHEDULE B – Section II (Continued)

- 19. The terms and provisions contained in the document entitled "Declaration of Development Covenants, Conditions and Restrictions and Right of First Refusal" recorded October 03, 1989 as <u>Instrument No. 89-530116 of Official Records</u>.
- 20. Easement(s) for the purpose(s) shown below and rights incidental thereto, as granted in a document:

Granted to: Pacific Bell Mobile Services

Purpose: Mobile/wireless communication facilities

Recording Date: February 05, 1998

Recording No: 19980064857 of Official Records

Affects: A portion of said land as more particularly described in said document

21. An instrument entitled "Agreement for Drainage Encumbrance"

Executed by: Kevin Doherty
In favor of: The County of Orange
Recording Date: January 18, 2002

Recording No: 20020050529 of Official Records

Reference is hereby made to said document for full particulars

- 22. Easements and the reservation of water rights as contained in the deed from Coto De Caza, Ltd., as Grantor, to Robert C. Pack, as Grantee, recorded December 19, 1997 as Instrument No. 19970654313 of Official Records. Reference being made to said document for full particulars.
- 23. A deed of trust to secure an indebtedness in the amount shown below,

Amount: \$600,000.00 Dated: February 91, 2016

Trustor/Grantor Coto Valley Termis Complex LLC

Trustee: Del Toro Loan Servicing Company Inc.

Beneficiary: Datacom Investment Company Inc., A California Corporation and/or its assigns

Recording Date: Pebruary 26, 2016

Recording No: 2016000080762 of Official Records

A partial assignment of the beneficial interest under said trust deed

From: Datacom Investment Company Inc.

To: Neil Sherman, Trustee of the Neil and Aileen Sherman Family Trust dated 3/30/1993 as

to an undivided 16.667% interest and Eric J. Hoffer and/or Lauren Hoffer, Husband and Wife as Joint Tenants as to an undivided 6.667% interest and H.A. Lamm and/or Joni Lamm, Husband and Wife as Joint Tenants as to an undivided 25% interest and Mike Ameel Properties Retirement Trust as to an undivided 18.332% interest and Richard Irwin and Karen Irwin, Husband and Wife as Joint Tenants as to an undivided 16.667% interest and George Mc Harris and Kathleen Mc Harris, Husband and Wife as Joint

Tenants as to an undivided 16.667% beneficial interest

Recording Date: March 22, 2016

Recording No: 2016000118944 of Official Records

# SCHEDULE B – Section II (Continued)

A partial assignment of the beneficial interest under said trust deed

From: George Mc Harris and Kathleen Mc Harris

To: George Mc Harris and Kathleen Mc Harris, Trustees of the George and Kathleen

McHarris Family Trust Dated 11/04/2016 as to an undivided 16.667% beneficial interest

Recording Date: March 21, 2017

Recording No: 2017000113495 of Official Records

This Company will require that the original note, the original deed of trust and a properly executed request for full reconveyance together with appropriate documentation (i.e., copy of trust, partnership agreement or corporate resolution) be in this office prior to the close of this transaction if the above-mentioned item is to be paid through this transaction or deleted from a policy of title insurance.

Any demands submitted to us for payoff must be signed by all beneficiaries as shown on said deed of trust, and/or any assignments thereto. In the event said demand is submitted by an agent of the beneficiary(s), we will require the written approval of the demand by the beneficiary(s). Servicing agreements do not constitute approval for the purposes of this requirement.

If no amounts remain due under the obligation a zero balance demand will be required along with the reconveyance documents.

In addition, we require the written approval of said demand by the trustor(s) on said deed of trust or the current owners if applicable.

Affects: Parcel 2

24. A deed of trust to secure an indebtedness in the amount shown below,

Amount: \$600,000.00 Dated: February N, 2016

Trustor/Grantor Coto Valley Office Complex, LLC
Trustee: Del Toro Loan Servicing Company Inc.

Beneficiary: atacom Investment Company Inc., A California Corporation and/or its assigns

Recording Date: February 26, 2016

Recording No: 2016000080763 of Official Records

A partial assignment of the beneficial interest under said trust deed

From: Datacom Investment Company Inc.

To: Neil Sherman, Trustee of the Neil and Aileen Sherman Family Trust dated 3/30/1993 as

to an undivided 16.667% interest and Eric J. Hoffer and/or Lauren Hoffer, Husband and Wife as Joint Tenants as to an undivided 6.667% interest and H.A. Lamm and/or Joni Lamm, Husband and Wife as Joint Tenants as to an undivided 25% interest and Mike Ameel Properties Retirement Trust as to an undivided 18.332% interest and Richard Irwin and Karen Irwin, Husband and Wife as Joint Tenants as to an undivided 16.667% interest and George Mc Harris and Kathleen Mc Harris, Husband and Wife as Joint

Tenants as to an undivided 16.667% beneficial interest

Recording Date: March 22, 2016

Recording No: 2016000118943 of Official Records

### **SCHEDULE B - Section II** (Continued)

A partial assignment of the beneficial interest under said trust deed

From: George Mc Harris and Kathleen Mc Harris

To: George Mc Harris and Kathleen Mc Harris, Trustees of the George and Kathleen

McHarris Family Trust Dated 11/04/2016 as to an undivided 16.667% beneficial interest

Recording Date: March 21, 2017

Recording No: 2017000113371 of Official Records

This Company will require that the original note, the original deed of trust and a properly executed request for full reconveyance together with appropriate documentation (i.e., copy of trust, partnership agreement or corporate resolution) be in this office prior to the close of this transaction if the above-mentioned item is to be paid through this transaction or deleted from a policy of title insurance.

Any demands submitted to us for payoff must be signed by all beneficiaries as shown on said deed of trust, and/or any assignments thereto. In the event said demand is submitted by an agent of the expericiary(s), we will require the written approval of the demand by the beneficiary(s). Servicing agreements do not constitute approval for the purposes of this requirement.

If no amounts remain due under the obligation a zero balance demand will be equired along with the reconveyance documents.

In addition, we require the written approval of said demand ustor(s) on said deed of trust or the current owners if applicable.

Affects: Parcel 1

25. A deed of trust to secure an indebtedness in t nount shown below,

> Amount: \$400,000.00 Dated: February

Trustor/Grantor Valley Tennis Complex, LLC, a California limited liability company

Trustee: Fidelity National Title Company

Beneficiary: pex Pacific Asset Management, LLC, a Delaware limited liability company

March 01, 2016 Recording Date:

116000084350 of Official Records Recording No:



# SCHEDULE B – Section II (Continued)

This Company will require that the original note, the original deed of trust and a properly executed request for full reconveyance together with appropriate documentation (i.e., copy of trust, partnership agreement or corporate resolution) be in this office prior to the close of this transaction if the above-mentioned item is to be paid through this transaction or deleted from a policy of title insurance.

Any demands submitted to us for payoff must be signed by all beneficiaries as shown on said deed of trust, and/or any assignments thereto. In the event said demand is submitted by an agent of the beneficiary(s), we will require the written approval of the demand by the beneficiary(s). Servicing agreements do not constitute approval for the purposes of this requirement.

If no amounts remain due under the obligation a zero balance demand will be required along with the reconveyance documents.

In addition, we require the written approval of said demand by the trustor(s) on said deed of trust or the current owners if applicable.

Affects: Parcel 2

26. A deed of trust to secure an indebtedness in the amount shown below

Amount: \$250,000.00 Dated: January 30, 2017

Trustor/Grantor Coto Valley Office Complex, LLC
Trustee: Del Toro Loan Servicing Company Inc

Beneficiary: Sherman Properties LLC Recording Date: February 07, 201

Recording No: 2017000054870 of Official Records

This Company will require that the original note, the original deed of trust and a properly executed request for full reconveyance together with appropriate documentation (i.e., copy of trust, partnership agreement or corporate resolution) be in this office prior to the close of this transaction if the above-mentioned item is to be paid through this transaction or deleted from a policy of title insurance.

Any demands submitted to us for payoff must be signed by all beneficiaries as shown on said deed of trust, and/or any assignments thereto. In the event said demand is submitted by an agent of the beneficiary(s), we will require the written approval of the demand by the beneficiary(s). Servicing agreements do not constitute approval for the purposes of this requirement.

If no amounts remain due under the obligation a zero balance demand will be required along with the reconveyance documents.

In addition, we require the written approval of said demand by the trustor(s) on said deed of trust or the current owners if applicable.

Affects: Parcel 1

# SCHEDULE B – Section II (Continued)

27. A deed of trust to secure an indebtedness in the amount shown below,

Amount: \$250,000.00 Dated: January 30, 2017

Trustor/Grantor Coto Valley Tennis Complex, LLC
Trustee: Del Toro Loan Servicing Company Inc.

Beneficiary: Sherman Properties LLC Recording Date: February 07, 2017

Recording No: 2017000054871 of Official Records

This Company will require that the original note, the original deed of trust and a properly executed request for full reconveyance together with appropriate documentation (i.e., copy of trust, partnership agreement or corporate resolution) be in this office prior to the close of this transaction if the above-mentioned item is to be paid through this transaction or deleted from a policy of title insurance.

Any demands submitted to us for payoff must be signed by all beneficiaries as shown on said deed of trust, and/or any assignments thereto. In the event said demand is submitted by an agent of the beneficiary(s), we will require the written approval of the demand by the beneficiary(s). Servicing agreements do not constitute approval for the purposes of this requirement.

If no amounts remain due under the obligation a zero balance demand will be required along with the reconveyance documents.

In addition, we require the written approval of said demand by the trustor(s) on said deed of trust or the current owners if applicable.

Affects: Parcel 2

Any rights of the parties in possession of a portion of, or all of, said Land, which rights are not disclosed by the public records.

The Company will require, for review, a full and complete copy of any unrecorded agreement, contract, license and/or lease, together with all supplements, assignments and amendments thereto, before issuing any policy of title insurance without excepting this item from coverage.

The Company reserves the right to except additional items and/or make additional requirements after reviewing said documents.

29. Matters which may be disclosed by an inspection and/or by a correct ALTA/NSPS Land Title Survey of said Land that is satisfactory to the Company, and/or by inquiry of the parties in possession thereof.

#### END OF SCHEDULE B – SECTION II

#### **NOTES**

Note: Notwithstanding anything to the contrary in this Commitment, if the policy to be issued is other than an ALTA Owner's Policy (6/17/06) or ALTA Loan Policy (6/17/06), the policy may not contain an arbitration clause, or the terms of the arbitration clause may be different from those set forth in this Commitment. If the policy does contain an arbitration clause, and the Amount of Insurance is less than the amount, if any, set forth in the arbitration clause, all arbitrable matters shall be arbitrated at the options of either the Company or the Insured as the exclusive remedy

of the parties.

Note: The Company is not aware of any matters which would cause it to decline to attach CLTA Endorsement Form 116 indicating that there is located on said Land a commercial property, known as 22000 Plano Trabuco Road, Orange, CA, to an Extended Coverage Loan Policy.

Affects: Parcel 1

The Company is not aware of any matters which would cause it to decline to attach CLTA Endorsement Form 116 indicating that there is located on said Land a commercial property, known as 23333 & 23335 Avenida la Caza, Orange, CA, to an Extended Coverage Loan Policy.

Affects: Parcel 2

Note: There are NO conveyances affecting said Land recorded within 24 months of the date of this report.

END OF NOTES

#### **CONDITIONS**

- 1. The term mortgage, when used herein, shall include deed of trust, trust deed, or other security instrument.
- 2. If the proposed Insured has or acquired actual knowledge of any defect, lien, encumbrance, adverse claim or other matter affecting the estate or interest or mortgage thereon covered by this Commitment other than those shown in Schedule B hereof, and shall fail to disclose such knowledge to the Company in writing, the Company shall be relieved from liability for any loss or damage resulting from any act of reliance hereon to the extent the Company is prejudiced by failure to so disclose such knowledge. If the proposed Insured shall disclose such knowledge to the Company, or if the Company otherwise acquires actual knowledge of any such defect, lien, encumbrance, adverse claim or other matter, the Company at its option may amend Schedule B of this Commitment accordingly, but such amendment shall not relieve the Company from liability previously incurred pursuant to paragraph 3 of these Conditions.
- 3. Liability of the Company under this Commitment shall be only to the named proposed Insured and such parties included under the definition of Insured in the form of policy or policies committed for and only for actual loss incurred in reliance hereon in undertaking in good faith (a) to comply with the requirements hereof, or (b) to eliminate exceptions shown in Schedule B, or (c) to acquire or create the estate or interest or mortgage thereon covered by this Commitment. In no event shall such liability exceed the amount stated in Schedule A for the policy or policies committed for and such liability is subject to the insuring provisions and Conditions and the Exclusions from Coverage of the form of policy or policies committed for in favor of the proposed Insured which are hereby incorporated by reference and are made a part of this Commitment except as expressly modified herein.
- 4. This Commitment is a contract to issue one or more title insurance policies and is not an abstract of title or a report of the condition of title. Any action or actions or rights of action that the proposed Insured may have or may bring against the Company arising out of the status of the title to the estate or interest or the status of the mortgage thereon covered by this Commitment must be based on and are subject to the provisions of this Commitment.
- 5. The policy to be issued contains an arbitration clause. All arbitrable matters when the Amount of Insurance is \$2,000,000 or less shall be arbitrated at the option of either the Company or the Insured as the exclusive remedy of the parties. You may review a copy of the arbitration rules at <a href="http://www.alta.org/">http://www.alta.org/</a>.

OWNER'S DECLARATION The undersigned hereby declares as follows: 1. (Fill in the applicable paragraph and strike the other) Declarant ("Owner") is the owner or lessee, as the case may be, of certain premises located at further described as follows: See Preliminary Report/Commitment No. 002-25006250-1MB for full legal description (the "Land"). Declarant is the b. further described as follows: See Preliminary Report/Commitment No. 002-25006250-1MB for full legal description (the "Land"). (Fill in the applicable paragraph and strike the other) 2. During the period of six months immediately preceding the date of this declaration no work has been done, a. no surveys or architectural or engineering plans have been prepared and no materials have been furnished in connection with the erection, equipment, repair, protection or removal of any building or other structure on the Land or in connection with the improvement of the Land in any manner whatsoever. During the period of six months immediately preceding the date of this declaration certain work has been b. done and materials furnished in connection with , but no work whatever remains to be done and no the Land in the approximate total sum of \$ materials remain to be furnished to complete the construction in full compliance with the plans and specifications, nor are there any unpaid bills incurred for labor and materials used in making such improvements or repairs upon the Land, or for the services of architects, surveyors or engineers, except as by the undersigned Declarant, agrees to and does hereby indemnify and hold harmless Fidelity National Title Insurance Company against any and all claims arising therefrom. Owner has not previously conveyed the Dand, is not a debtor in bankruptcy (and if a partnership, the general partner 3. thereof is not a debtor in bankruptcy); and has not received notice of any pending court action affecting the title to the Land. Except as shown in the above-referenced Preliminary Report/Commitment, there are no unpaid or unsatisfied 4. mortgages, deeds of trust. Uniform Commercial Code financing statements, claims of lien, special assessments, or taxes that constitute a lien against the Land or that affect the Land but have not been recorded in the public records. The Land is currently in use as 5. occupy/occupies the Land; The Land is currently in use as \_\_\_\_\_; \_\_\_\_ and the following are all of the leases or other occupancy rights affecting the Land: There are no other persons or entities that assert an ownership interest in the Land, nor are there unrecorded 6. easements, claims of easement, or boundary disputes that affect the Land. 7. There are no outstanding options to purchase or rights of first refusal affecting the Land. 8. That, to the best of Owners knowledge, (i) the covenants and restrictions, if any, shown in the Commitment have not been violated by the erection of the improvements on the Property or the use of the Property or the use of the Property, (ii) there are no known facts which would cause such violation, and (iii) Owner has not received any notices of any violations thereof. This declaration is made with the intention that Fidelity National Title Insurance Company (the "Company") and its policy issuing agents will rely upon it in issuing their title insurance policies and endorsements. Owner, by the undersigned Declarant, agrees to indemnify the Company against loss or damage (including attorneys fees, expenses, and costs) incurred by the Company as a result of any untrue statement made herein. I declare under penalty of perjury that the foregoing is true and correct and that this declaration was executed on at

Signature:

## FIDELITY NATIONAL FINANCIAL

#### PRIVACY NOTICE

At Fidelity National Financial, Inc., we respect and believe it is important to protect the privacy of consumers and our customers. This Privacy Notice explains how we collect, use, and protect any information that we collect from you, when and to whom we disclose such information, and the choices you have about the use of that information. A summary of the Privacy Notice is below, and we encourage you to review the entirety of the Privacy Notice following this summary. You can opt-out of certain disclosures by following our opt-out procedure set forth at the end of this Privacy Notice.

Types of Information Collected. You may provide us with certain personal information about you, like your contact information, address demographic information, social security number (SSN), driver's license, passport, other government ID numbers and/or financial information. We may also receive browsing information from your Internet browser, computer and/or mobile device if you visit or use our websites or applications.	How Information is Collected. We may collect personal information from you via applications, forms, and correspondence we receive from you and others related to our transactions with you. When you visit our websites from your computer or mobile device, we automatically collect and store certain information available to us through your Internet browser or computer equipment to optimize your website experience.				
Use of Collected Information. We request and use your personal information to provide products and services to you, to improve our products and services, and to communicate with you about these products and services. We may also share your contact information with our affiliates for marketing purposes.	When Information Is Disclosed. We may disclose your information to our affiliates and/or nonaffiliated parties providing services for you or us, to law enforcement agencies or governmental authorities, as required by law, and to parties where interest in title must be determined.				
Choices With Your Information. Your decision to submit information to us is entirely up to you. You can opt-out of certain disclosure or use of your information or choose to not provide any personal information to us.	<b>Information From Children.</b> We do not knowingly collect information from children who are under the age of 13, and our website is not intended to attract children.				
<b>Privacy Outside the Website.</b> We are not responsible for the privacy practices of third parties, even if our website links to those parties' websites.	International Users. By providing us with you information, you consent to its transfer, processing and storage outside of your country of tesidence, as well as the fact that we will handle such information consistent with this Privacy Notice.				
The California Online Privacy Protection Act. Some FNF companies provide services to mortgage loan servicers and, in some cases, their websites collect information on behalf of mortgage loan servicers. The mortgage loan servicer is responsible for taking action or making changes to any consumer information submitted through those websites.					
<b>Your Consent To This Privacy Notice</b> . By submitting information ous or by using our website, you are accepting and agreeing to the terms of this Privacy Notice.	Access and Correction; Contact Us. If you desire to contact us regarding this notice or your information, please contact us at privacy@fnf.com or as directed at the end of this Privacy Notice.				

Privacy Policy Effective Date: 5/1/2008

# FIDELITY NATIONAL FINANCIAL, INC. PRIVACY NOTICE

Fidelity National Financial, Inc. and its majority-owned subsidiary companies providing title insurance, real estate- and loan-related services (collectively, "FNF", "our" or "we") respect and are committed to protecting your privacy. We will take reasonable steps to ensure that your Personal Information and Browsing Information will only be used in compliance with this Privacy Notice and applicable laws. This Privacy Notice is only in effect for Personal Information and Browsing Information collected and/or owned by or on behalf of FNF, including Personal Information and Browsing Information collected through any FNF website, online service or application (collectively, the "Website").

#### **Types of Information Collected**

We may collect two types of information from you: Personal Information and Browsing Information.

Personal Information. FNF may collect the following categories of Personal Information:

- contact information (e.g., name, address, phone number, email address);
- demographic information (e.g., date of birth, gender, marital status);
- social security number (SSN), driver's license, passport, and other government ID numbers;
- financial account information; and
- other personal information needed from you to provide title insurance, real estate- and loan-related services to you.

#### Browsing Information. FNF may collect the following categories of Browsing Information:

- Internet Protocol (or IP) address or device ID/UDID, protocol and sequence information;
- browser language and type;
- domain name system requests;
- browsing history, such as time spent at a domain, time and date of your visit and number of clicks;
- http headers, application client and server banners; and
- operating system and fingerprinting data.

#### **How Information is Collected**

In the course of our business, we may collect Personal Information about you from the following sources:

- applications or other forms we receive from you or your authorized representative;
- the correspondence you and others send to us;
- information we receive through the Website;
- information about your transactions with, or services performed by us our affiliates or nonaffiliated third parties; and
- information from consumer or other reporting agencies and public records maintained by governmental entities that we obtain directly from those entities, our affiliates or others.

If you visit or use our Website, we may collect Browsing Information from you as follows:

- Browser Log Files. Our servers automatically log each visitor to the Website and collect and record certain browsing information about each visitor. The Browsing Information includes generic information and reveals nothing personal about the user.
- Cookies. When you visit our Website, a 'cookie' may be sent to your computer. A cookie is a small piece of data that is sent to your Internet browser from a web server and stored on your computer's hard drive. When you visit a website again, the cookie allows the website to recognize your computer. Cookies may store user preferences and other information. You can choose whether or not to accept cookies by changing your Internet browser settings, which may impair or limit some functionality of the Website.

#### **Use of Collected Information**

Information collected by FNF is used for three main purposes:

- To provide products and services to you or any affiliate or third party who is obtaining services on your behalf or in connection with a transaction involving you.
- To improve our products and services.
- To communicate with you and to inform you about our, our affiliates' and third parties' products and services, jointly or independently.

#### When Information Is Disclosed

We may provide your Personal Information (excluding information we receive from consumer or other credit reporting agencies) and Browsing Information to various individuals and companies, as permitted by law, without obtaining your prior authorization. Such laws do not allow consumers to restrict these disclosures. Please see the section "Choices With Your Personal Information" to learn how to limit the discretionary disclosure of your Personal Information and Browsing Information.

Disclosures of your Personal Information may be made to the following categories of affiliates and nonaffiliated third parties:

- to third parties to provide you with services you have requested, and to enable us to detect or prevent criminal activity, fraud, material misrepresentation, or nondisclosure;
- to our affiliate financial service providers for their use to market their products or services to you;
- to nonaffiliated third party service providers who provide or perform services on our behalf and use the disclosed information only in connection with such services;

27C101 Notes (6/06)

22

ALTA Commitment – 2006

Copyright American Land Title Association. All rights reserved. The use of this Form is restricted to ALTA licensees and ALTA



- to nonaffiliated third party service providers with whom we perform joint marketing, pursuant to an agreement with them to market financial products or services to you;
- to law enforcement or other governmental authority in connection with an investigation, or civil or criminal subpoena or court order;
- to lenders, lien holders, judgment creditors, or other parties claiming an interest in title whose claim or interest must be determined, settled, paid, or released prior to closing; and
- other third parties for whom you have given us written authorization to disclose your Personal Information.

We may disclose Personal Information and/or Browsing Information when required by law or in the good-faith belief that such disclosure is necessary to:

- comply with a legal process or applicable laws;
- · enforce this Privacy Notice;
- investigate or respond to claims that any material, document, image, graphic, logo, design, audio, video or any other information provided by you violates the rights of a third party; or
- protect the rights, property or personal safety of FNF, its users or the public.

We maintain reasonable safeguards to keep your Personal Information secure. When we provide Personal Information to our affiliates or third party service providers as discussed in this Privacy Notice, we expect that these parties process such information in compliance with our Privacy Notice or in a manner that is in compliance with applicable privacy laws. The use of your information by a business partner may be subject to that party's own Privacy Notice. Unless permitted by law, we do not disclose information we collect from consumer or credit reporting agencies with our affiliates or others without your consent.

We reserve the right to transfer your Personal Information, Browsing Information, and any other information, in connection with the sale or other disposition of all or part of the FNF business and/or assets, or in the event of our bankruptcy, recreamcation, insolvency, receivership or an assignment for the benefit of creditors. You expressly agree and consent to the use and/or transfer of the loregoing information in connection with any of the above described proceedings. We cannot and will not be responsible for any breach of security by a third party or for any actions of any third party that receives any of the information that is disclosed to us.

#### **Choices With Your Information**

Whether you submit Personal Information or Browsing Information to NF is entirely up to you. If you decide not to submit Personal Information or Browsing Information, FNF may not be able to provide certain services or products to you. The uses of your Personal Information and/or Browsing Information that, by law, you cannot limit, include:

- for our everyday business purposes to process your transactions, maintain your account(s), to respond to law
- enforcement or other governmental authority in correction with an investigation, or civil or criminal subpoenas or court
- orders, or report to credit bureaus;
- for our own marketing purposes;
- for joint marketing with financial companies; and
- for our affiliates' everyday business purposes information about your transactions and experiences.

You may choose to prevent FNF from disclosing or using your Personal Information and/or Browsing Information under the following circumstances ("opt-out"):

- for our affiliates' everyday business purposes Anformation about your creditworthiness; and
- for our affiliates to market to you.

To the extent permitted above, you may ope out of disclosure or use of your Personal Information and Browsing Information by notifying us by one of the methods at the end of this Privacy Notice. We do not share your personal information with non-affiliates for their direct marketing purposes.

<u>For California Residents</u>: We will not share your Personal Information and Browsing Information with nonaffiliated third parties, except as permitted by California law. Currently, our policy is that we do not recognize "do not track" requests from Internet browsers and similar devices.

<u>For Nevada Residents</u>: You may be placed on our internal Do Not Call List by calling (888) 934-3354 or by contacting us via the information set forth at the end of this Privacy Notice. Nevada law requires that we also provide you with the following contact information: Bureau of Consumer Protection, Office of the Nevada Attorney General, 555 E. Washington St., Suite 3900, Las Vegas, NV 89101; Phone number: (702) 486-3132; email: BCPINFO@ag.state.nv.us.

<u>For Oregon Residents</u>: We will not share your Personal Information and Browsing Information with nonaffiliated third parties for marketing purposes, except after you have been informed by us of such sharing and had an opportunity to indicate that you do not want a disclosure made for marketing purposes.

<u>For Vermont Residents</u>: We will not share your Personal Information and Browsing Information with nonaffiliated third parties, except as permitted by Vermont law, such as to process your transactions or to maintain your account. In addition, we will not share information about your creditworthiness with our affiliates except with your authorization. For joint marketing in Vermont, we will only disclose your name, contact information and information about your transactions.

#### Information From Children

27C101 Notes (6/06) 23 ALTA Commitment – 2006



The Website is meant for adults and is not intended or designed to attract children under the age of thirteen (13). We do not collect Personal Information from any person that we know to be under the age of thirteen (13) without permission from a parent or guardian. By using the Website, you affirm that you are over the age of 13 and will abide by the terms of this Privacy Notice.

#### **Privacy Outside the Website**

The Website may contain links to other websites. FNF is not and cannot be responsible for the privacy practices or the content of any of those other websites.

#### **International Users**

FNF's headquarters is located within the United States. If you reside outside the United States or are a citizen of the European Union, please note that we may transfer your Personal Information and/or Browsing Information outside of your country of residence or the European Union for any of the purposes described in this Privacy Notice. By providing FNF with your Personal Information and/or Browsing Information, you consent to our collection and transfer of such information in accordance with this Privacy Notice.

#### The California Online Privacy Protection Act

For some FNF websites, such as the Customer CareNet ("CCN"), FNF is acting as a third party service provider to a mortgage loan servicer. In those instances, we may collect certain information on behalf of that mortgage loan servicer via the website. The information which we may collect on behalf of the mortgage loan servicer is as follows:

- first and last name:
- property address;
- user name and password;
- loan number:
- social security number masked upon entry;
- email address:
- three security questions and answers; and
- IP address.

The information you submit through the website is then transferred to your mortgage foan servicer by way of CCN. The mortgage loan servicer is responsible for taking action or making changes to any consumer information submitted brough this website. For example, if you believe that your payment or user information is incorrect, you must contact your mortgage loan servicer.

CCN does not share consumer information with third parties, other than (1) hose with which the mortgage loan servicer has contracted to interface with the CCN application, or (2) law enforcement or other governmental authority in connection with an investigation, or civil or criminal subpoenas or court orders. All sections of this Privacy Notice apply to your interaction with CCN, except for the sections titled "Choices with Your Information" and "Access and Correction." If you have questions regarding the choices you have with regard to your personal information or how to access or correct your personal information, you should contact your personal ensemble.

#### **Your Consent To This Privacy Notice**

By submitting Personal Information and/or Browsing Information to FNF, you consent to the collection and use of the information by us in compliance with this Privacy Notice. Amendments to the Privacy Notice will be posted on the Website. Each time you provide information to us, or we receive information about you, following any impendment of this Privacy Notice will signify your assent to and acceptance of its revised terms for all previously collected information and information collected from you in the future. We may use comments, information or feedback that you submit to us in any manner that we may choose without notice or compensation to you.

### Accessing and Correcting Information; Contact Us

If you have questions, would like to access or correct, our Personal Information, or want to opt-out of information sharing with our affiliates for their marketing purposes, please send your requests to privacy@finf.com or by mail or phone to:

Fidelity National Financial, Inc. 601 Riverside Avenue Jacksonville, Florida 32204 Attn: Chief Privacy Officer (888) 934-3354

27C101 Notes (6/06) 24 ALTA Commitment – 2006

Copyright American Land Title Association. All rights reserved. The use of this Form is restricted to ALTA licensees and ALTA



#### **Notice of Available Discounts**

Pursuant to Section 2355.3 in Title 10 of the California Code of Regulations Fidelity National Financial, Inc. and its subsidiaries ("FNF") must deliver a notice of each discount available under our current rate filing along with the delivery of escrow instructions, a preliminary report or commitment. Please be aware that the provision of this notice does not constitute a waiver of the consumer's right to be charged the field rate. As such, your transaction may not qualify for the below discounts.

You are encouraged to discuss the applicability of one or more of the below discounts with a Company representative. These discounts are generally described below; consult the rate manual for a full description of the terms, conditions and requirements for each discount. These discounts only apply to transaction involving services rendered by the FNF Family of Companies. This notice only applies to transactions involving property improved with a one-to-four family residential dwelling.

#### **FNF Underwritten Title Company**

#### **FNF Underwriter**

FNTC - Fidelity National Title Company FNTCCA -Fidelity National Title Company of California FNTIC - Fidelity National Title Insurance Company

#### **Available Discounts**

#### CREDIT FOR PRELIMINARY REPORTS AND/OR COMMITMENTS ON SURSEQUENT POLICIES (FNTIC)

Where no major change in the title has occurred since the issuance of the original epot or commitment, the order may be reopened within 12 or 36 months and all or a portion of the charge previously paid for the report or commitment may be credited on a subsequent policy charge.

#### **DISASTER LOANS (FNTIC)**

The charge for a lender's Policy (Standard or Extended coverage) covering the financing or refinancing by an owner of record, within 24 months of the date of a declaration of a disaster area by the government of the United States or the State of California on any land located in said area, which was partially or totally destroyed in the disaster, will be 50% of the appropriate title insurance rate.

### CHURCHES OR CHARITABLE NON-PROPT OR ANIZATIONS (FNTIC)

On properties used as a church or for charitable purposes within the scope of the normal activities of such entities, provided said charge is normally the church's obligation the charge for an owner's policy shall be 50% to 70% of the appropriate title insurance rate, depending on the type of coverage selected. The charge for a lender's policy shall be 40% to 50% of the appropriate title insurance rate, depending on the type of coverage selected.

CA Discount Notice Effective Date: 12/01/2014

#### ATTACHMENT ONE

#### CALIFORNIA LAND TITLE ASSOCIATION

#### STANDARD COVERAGE POLICY - 1990

#### EXCLUSIONS FROM COVERAGE

The following matters are expressly excluded from the coverage of this policy and the Company will not pay loss or damage, costs, attorneys' fees or expenses which arise by reason of:

- Any law, ordinance or governmental regulation (including but not limited to building or zoning laws, ordinances, or regulations) restricting, regulating, prohibiting or relating (i) the occupancy, use, or enjoyment of the land; (ii) the character, dimensions or location of any improvement now or hereafter erected on the land; (iii) a separation in ownership or a change in the dimensions or area of the land or any parcel of which the land is or was a part; or (iv) environmental protection, or the effect of any violation of these laws, ordinances or governmental regulations, except to the extent that a notice of the enforcement thereof or a notice of a defect, lien, or encumbrance resulting from a violation or alleged violation affecting the land has been recorded in the public records at Date of Policy.
  - (b) Any governmental police power not excluded by (a) above, except to the extent that a notice of the exercise thereof or notice of a defect, lien or encumbrance resulting from a violation or alleged violation affecting the land has been recorded in the public records at Date of Policy.
- Rights of eminent domain unless notice of the exercise thereof has been recorded in the public records at Date of Policy, but not excluding from coverage any taking which has occurred prior to Date of Policy which would be binding on the rights of a purchaser for value without knowledge.
- Defects, liens, encumbrances, adverse claims or other matters:
  - (a) whether or not recorded in the public records at Date of Policy, but created, suffered, assumed or agreed to by the insured claimant;
  - (b) not known to the Company, not recorded in the public records at Date of Policy, but known to the insured claimant and not disclosed in writing to the Company by the insured claimant prior to the date the insured claimant became an insured under this policy;
  - (c) resulting in no loss or damage to the insured claimant;
  - (d) attaching or created subsequent to Date of Policy; or
  - (e) resulting in loss or damage which would not have been sustained if the insured claimant had paid value for the insured mortgage or for the estate or interest insured by this policy.
- 4. Unenforceability of the lien of the insured mortgage because of the inability or failure of the insured at Date of Policy, or the inability or failure of any subsequent owner of the indebtedness, to comply with the applicable doing business laws of the state in which the land is situated.
- 5. Invalidity or unenforceability of the lien of the insured mortgage, or claim thereof, which arises out of the transaction evidenced by the insured mortgage and is based upon usury or any consumer credit protection or truth in lending law.
- 6. Any claim, which arises out of the transaction vesting in the insured the estate of interest insured by this policy or the transaction creating the interest of the insured lender, by reason of the operation of federal bankruptcy, state insolvency or similar creditors light laws.

#### EXCEPTIONS FROM COVERAGE—SCHEDULE B, PART I

This policy does not insure against loss or damage (and the Company will not pay costs, attorneys Tees or expenses) which arise by reason of:

1. Taxes or assessments which are not shown as existing liens by the records of any taxing authority that levies taxes or assessments on real property or by the public records.

Proceedings by a public agency which may result in taxes or assessments, or notices of such proceedings, whether or not shown by the records of such agency or by the public records.

- 2. Any facts, rights, interests, or claims which are not shown by the public records but which could be ascertained by an inspection of the land or which may be asserted by persons in possession thereof.
- 3. Easements, liens or encumbrances, or claims thereof, not shown by the public records.
- 4. Discrepancies, conflicts in boundary lines, shortage in area, encroachments, or any other facts which a correct survey would disclose, and which are not shown by the public records.
- 5. (a) Unpatented mining claims; (b) reservations or exceptions in patents or in Acts authorizing the issuance thereof; (c) water rights, claims or title to water, whether or not the matters excepted under (a), (b) or cover shown by the public records.
- 6. Any lien or right to a lien for services, labor or material not shown by the public records.

#### CLTA YOM WNER'S POLICY OF TITLE INSURANCE (12-02-13) ALLA HOMEOWNER'S POLICY OF TITLE INSURANCE

#### **EXCLUSIONS**

In addition to the Exceptions in Schedule B, You are not insured against loss, costs, attorneys' fees, and expenses resulting from:

- . Governmental police power, and the existence or violation of those portions of any law or government regulation concerning:
  - a. building;
  - b. zoning;
  - c. land use;
  - d. improvements on the Land;
  - e. land division; and
  - f. environmental protection.

This Exclusion does not limit the coverage described in Covered Risk 8.a., 14, 15, 16, 18, 19, 20, 23 or 27.

- The failure of Your existing structures, or any part of them, to be constructed in accordance with applicable building codes. This Exclusion does not limit the coverage described in Covered Risk 14 or 15.
- 3. The right to take the Land by condemning it. This Exclusion does not limit the coverage described in Covered Risk 17.
- 4 Risks:
  - a. that are created, allowed, or agreed to by You, whether or not they are recorded in the Public Records;
  - b. that are Known to You at the Policy Date, but not to Us, unless they are recorded in the Public Records at the Policy Date;
  - c. that result in no loss to You; or
  - d. that first occur after the Policy Date this does not limit the coverage described in Covered Risk 7, 8.e., 25, 26, 27 or 28.
- Failure to pay value for Your Title.
- 6. Lack of a right:
  - a. to any land outside the area specifically described and referred to in paragraph 3 of Schedule A; and
  - b. in streets, alleys, or waterways that touch the Land.

This Exclusion does not limit the coverage described in Covered Risk 11 or 21.

- The transfer of the Title to You is invalid as a preferential transfer or as a fraudulent transfer or conveyance under federal bankruptcy, state insolvency, or similar creditors' rights laws.
- 8. Contamination, explosion, fire, flooding, vibration, fracturing, earthquake, or subsidence.
- 9. Negligence by a person or an Entity exercising a right to extract or develop minerals, water, or any other substances.

#### LIMITATIONS ON COVERED RISKS

Our Maximum Dallar

Your insurance for the following Covered Risks is limited on the Owner's Coverage Statement as follows:

For Covered Risk 16, 18, 19, and 21 Your Deductible Amount and Our Maximum Dollar Limit of Liability shown in Schedule A.

The deductible amounts and maximum dollar limits shown on Schedule A are as follows:

	Your Deductible Amount	Limit of Liability
Covered Risk 16:	1.00% % of Policy Amount Shown in Schedule A or \$2,500.00 (whichever is less)	\$ 10,000.00
Covered Risk 18:	1.00% % of Policy Amount Shown in Schedule A or \$5,000.00 (whichever is less)	\$ 25,000.00
Covered Risk 19:	1.00% of Policy Amount Shown in Schedule A or \$5,000.00 (whichever is less)	\$ 25,000.00
Covered Risk 21:	1.00% of Policy Amount Shown in Schedule A or \$2,500.00 (whichever is less)	\$ 5,000.00

#### 2006 ALTA LOAN POLICY (06-17-06)

#### EXCLUSIONS FROM COVERAGE

The following matters are expressly excluded from the coverage of this policy, and the Company will not pay loss or damage, costs, attorneys' fees, or expenses that arise by reason of:

- 1. (a) Any law, ordinance, permit, or governmental regulation (including those relating to building and zoning) restricting, regulating, prohibiting, or relating to
  - (i) the occupancy, use, or enjoyment of the Land;
  - (ii) the character, dimensions, or location of any improvement erected on the Land
  - (iii) the subdivision of land; or
  - (iv) environmental protection;
  - or the effect of any violation of these laws, ordinances, or governmental regulations. This Exclusion 1(a) does not modify or limit the coverage provided under Covered Risk 5.
  - (b) Any governmental police power. This Exclusion 1(b) does not mostly or limit the coverage provided under Covered Risk 6.
- 2. Rights of eminent domain. This Exclusion does not modify or limit the coverage provided under Covered Risk 7 or 8.
- 3. Defects, liens, encumbrances, adverse claims, or other matters
  - (a) created, suffered, assumed, or agreed to by the Insured
  - (b) not Known to the Company, not recorded in the Public Records at Date of Policy, but Known to the Insured Claimant and not disclosed in writing to the Company by the Insured Claimant prior to the date the Insured Claimant became an Insured under this policy;
  - (c) resulting in no loss or damage to the Insured Claimant;
  - (d) attaching or created subsequent to Date of Policy (however, this does not modify or limit the coverage provided under Covered Risk 11, 13 or 14); or
  - (e) resulting in loss or damage that would not have been sustained if the Insured Claimant had paid value for the Insured Mortgage.
- Unenforceability of the lien of the Insured Mortgage because of the inability or failure of an Insured to comply with applicable doing-business laws of the state where the Land is situated.
- 5. Invalidity or unenforceability in whole or in part of the lien of the Insured Mortgage that arises out of the transaction evidenced by the Insured Mortgage and is based upon usury or any consumer credit protection or truth-in-lending law.
- 6. Any claim, by reason of the operation of federal bankruptcy, state insolvency, or similar creditors' rights laws, that the transaction creating the lien of the Insured Mortgage, is
  - (a) a fraudulent conveyance or fraudulent transfer, or
  - (b) a preferential transfer for any reason not stated in Covered Risk 13(b) of this policy.
- 7. Any lien on the Title for real estate taxes or assessments imposed by governmental authority and created or attaching between Date of Policy and the date of recording of the Insured Mortgage in the Public Records. This Exclusion does not modify or limit the coverage provided under Covered Risk 11(b).

The above policy form may be issued to afford either Standard Coverage or Extended Coverage. In addition to the above Exclusions from Coverage, the Exceptions from Coverage in a Standard Coverage policy will also include the following Exceptions from Coverage:

#### **EXCEPTIONS FROM COVERAGE**

(Except as provided in Schedule B - Part II,( t(or T)his policy does not insure against loss or damage, and the Company will not pay costs, attorneys' fees or expenses, that arise by reason of:

#### (PART I

(The above policy form may be issued to afford either Standard Coverage or Extended Coverage. In addition to the above Exclusions from Coverage, the Exceptions from Coverage in a Standard Coverage policy will also include the following Exceptions from Coverage:

- 1. (a) Taxes or assessments that are not shown as existing liens by the records of any taxing authority that levies taxes or assessments on real property or by the Public Records; (b) proceedings by a public agency that may result in taxes or assessments, or notices of such proceedings, whether or not shown by the records of such agency or by the Public Records.
- 2. Any facts, rights, interests, or claims that are not shown by the Public Records but that could be ascertained by an inspection of the Land or that may be asserted by persons in possession of the Land.
- 3. Easements, liens or encumbrances, or claims thereof, not shown by the Public Records.
- 4. Any encroachment, encumbrance, violation, variation, or adverse circumstance affecting the Title that would be disclosed by an accurate and complete land survey of the Land and not shown by the Public Records.

- (a) Unpatented mining claims; (b) reservations or exceptions in patents or in Acts authorizing the issuance thereof; (c) water rights, claims or title to water, whether or not the matters excepted under (a), (b), or (c) are shown by the Public Records.
- Any lien or right to a lien for services, labor or material not shown by the Public Records.

In addition to the matters set forth in Part I of this Schedule, the Title is subject to the following matters, and the Company insures against loss or damage sustained in the event that they are not subordinate to the lien of the Insured Mortgage:)

#### 2006 ALTA OWNER'S POLICY (06-17-06)

#### EXCLUSIONS FROM COVERAGE

The following matters are expressly excluded from the coverage of this policy, and the Company will not pay loss or damage, costs, attorneys' fees, or expenses that arise by reason of:

- Any law, ordinance, permit, or governmental regulation (including those relating to building and zoning) restricting, regulating, prohibiting, or relating to (a)
  - the occupancy, use, or enjoyment of the Land;
  - the character, dimensions, or location of any improvement erected on the Land;
  - (iii) the subdivision of land; or
  - (iv) environmental protection;

or the effect of any violation of these laws, ordinances, or governmental regulations. This Exclusion 1(a) does not modify or limit the coverage provided under Covered Risk 5.

- (b) Any governmental police power. This Exclusion 1(b) does not modify or limit the coverage provided under Covered Risk 6.
- Rights of eminent domain. This Exclusion does not modify or limit the coverage provided under Covered Risk 7 or 8.
- Defects, liens, encumbrances, adverse claims, or other matters
  - (a) created, suffered, assumed, or agreed to by the Insured Claimant;
  - (b) not Known to the Company, not recorded in the Public Records at Date of Policy, but Known to the Insured Claimant and not disclosed in writing to the Company by the Insured Claimant prior to the date the Insured Claimant became an Insured under the
  - resulting in no loss or damage to the Insured Claimant;
  - attaching or created subsequent to Date of Policy (however, this does not modify or limit the nder Covered Risk 9 and 10); or
- (e) resulting in loss or damage that would not have been sustained if the Insured Claimant had paid value for the Title.

  Any claim, by reason of the operation of federal bankruptcy, state insolvency, or similar creditors' rights laws that the transaction vesting the Title as shown in Schedule A, is
  - (a) a fraudulent conveyance or fraudulent transfer; or
  - (b) a preferential transfer for any reason not stated in Covered Risk 9 of this policy
- Any lien on the Title for real estate taxes or assessments imposed by governmental authority and created or attaching between Date of Policy and the date of recording of the deed or other instrument of transfer in the Public Records that vests Title as shown in Schedule A.

The above policy form may be issued to afford either Standard Coverage or Extended Coverage. In addition to the above Exclusions from Coverage, the Exceptions from Coverage in a Standard Coverage policy will also include the following Exceptions from Coverage:

EXCEPTIONS FROM COVERAGE

This policy does not insure against loss or damage, and the Compa any will not pay costs, attorneys' fees or expenses, that arise by reason of:

(The above policy form may be issued to afford either Standard Coverage or Extended Coverage. In addition to the above Exclusions from Coverage, the

- Exceptions from Coverage in a Standard Coverage policy will also include the following Exceptions from Coverage:

  1. (a) Taxes or assessments that are not shown as existing liens by the records of any taxing authority that levies taxes or assessments on real property or by the Public Records; (b) proceedings by a public agency that may result in taxes or assessments, or notices of such proceedings, whether or not shown by the records of such agency or by the Public Records.
- Any facts, rights, interests, or claims that are not shown in the Public Records but that could be ascertained by an inspection of the Land or that may be asserted by persons in possession of the Land.
- Easements, liens or encumbrances, or claims thereof, not shown by the Public Records.
- Any encroachment, encumbrance, violation, variation, or adverse circumstance affecting the Title that would be disclosed by an accurate and complete land survey of the Land and that are not shown by the Public Records.
- (a) Unpatented mining claims; (b) reservations or exceptions in patents or in Acts authorizing the issuance thereof; (c) water rights, claims or title to water, whether or not the matters excepted under (a), (b), or (c) are shown by the Public Records.
- Any lien or right to a lien for services, labor or material not shown by the Public Records.
- (Variable exceptions such as taxes, easements, CC&R's, etc. shown here.)

#### ALTA EXPANDED COVERAGE RESIDENTIAL LOAN POLICY (04-02-15)

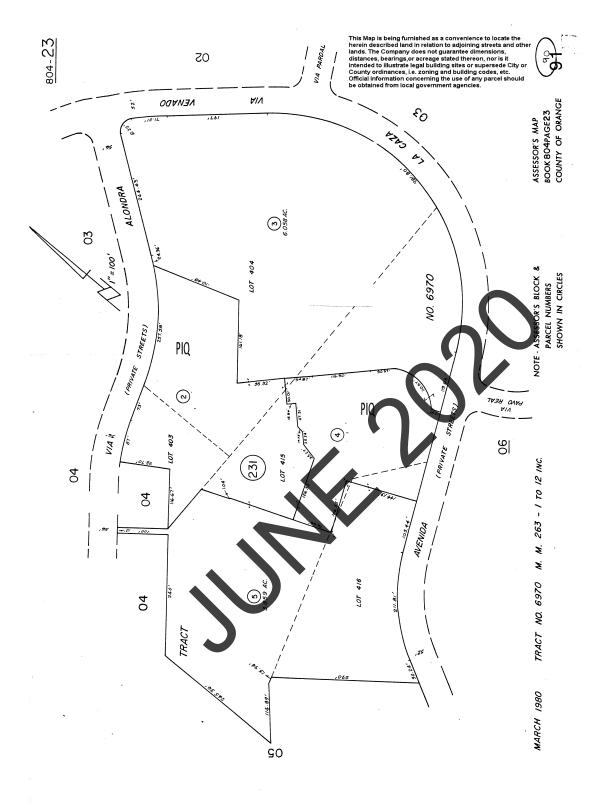
#### EXCLUSIONS FROM COVERAGE

The following matters are expressly excluded from the coverage of this policy and the Company will not pay loss or damage, costs, attorneys' fees or expenses which arise by reason of:

- Any law, ordinance, permit, or governmental regulation (including those relating to building and zoning) restricting, regulating, prohibiting, or relating to
  - (i) the occupancy, use, or enjoyment of the Land;
  - (ii) the character, dimensions, or location of any improvement erected on the Land;
  - (iii) the subdivision of land; or
  - (iv) environmental protection;
  - or the effect of any violation of these laws, ordinances, or governmental regulations. This Exclusion 1(a) does not modify or limit the coverage provided under Covered Risk 5, 6, 13(c), 13(d), 14 or 16.
  - Any governmental police power. This Exclusion 1(b) does not modify or limit the coverage provided under Covered Risk 5, 6, 13(c), 13(d), 14 or 16.
  - Rights of eminent domain. This Exclusion does not modify or limit the coverage provided under Covered Risk 7 or 8.
- Defects, liens, encumbrances, adverse claims, or other matters
  - created, suffered, assumed, or agreed to by the Insured Claimant;
  - not Known to the Company, not recorded in the Public Records at Date of Policy, but Known to the Insured Claimant and not disclosed in writing to the Company by the Insured Claimant prior to the date the Insured Claimant became an Insured under this policy;

- (c) resulting in no loss or damage to the Insured Claimant;
- (d) attaching or created subsequent to Date of Policy (however, this does not modify or limit the coverage provided under Covered Risk 11, 16, 17, 18, 19, 20, 21, 22, 23, 24, 27 or 28); or
- (e) resulting in loss or damage that would not have been sustained if the Insured Claimant had paid value for the Insured Mortgage.
- 4. Unenforceability of the lien of the Insured Mortgage because of the inability or failure of an Insured to comply with applicable doing-business laws of the state where the Land is situated.
- 5. Invalidity or unenforceability in whole or in part of the lien of the Insured Mortgage that arises out of the transaction evidenced by the Insured Mortgage and is based upon usury, or any consumer credit protection or truth-in-lending law. This Exclusion does not modify or limit the coverage provided in Covered Risk 26.
- 6. Any claim of invalidity, unenforceability or lack of priority of the lien of the Insured Mortgage as to Advances or modifications made after the Insured has Knowledge that the vestee shown in Schedule A is no longer the owner of the estate or interest covered by this policy. This Exclusion does not modify or limit the coverage provided in Covered Risk 11.
- 7. Any lien on the Title for real estate taxes or assessments imposed by governmental authority and created or attaching subsequent to Date of Policy. This Exclusion does not modify or limit the coverage provided in Covered Risk 11(b) or 25.
- 8. The failure of the residential structure, or any portion of it, to have been constructed before, on or after Date of Policy in accordance with applicable building codes. This Exclusion does not modify or limit the coverage provided in Covered Risk 5 or 6.
- Any claim, by reason of the operation of federal bankruptcy, state insolvency, or similar creditors' rights laws, that the transaction creating the lien of the Insured Mortgage, is
  - (a) a fraudulent conveyance or fraudulent transfer, or
  - (b) a preferential transfer for any reason not stated in Covered Risk 27(b) of this policy.
- 10. Contamination, explosion, fire, flooding, vibration, fracturing, earthquake, or subsidence.
- 11. Negligence by a person or an Entity exercising a right to extract or develop minerals, water, or any other substances.





OWNER'S DECLARATION The undersigned hereby declares as follows: 1. (Fill in the applicable paragraph and strike the other) Declarant ("Owner") is the owner or lessee, as the case may be, of certain premises located at further described as follows: See Preliminary Report/Commitment No. 25006250-002-RP-1MB for full legal description (the "Land"). Declarant is the b. ("Owner"), which is the owner or lessee, as the case may be, of certain premises located at further described as follows: See Preliminary Report/Commitment No. 25006250-002-RP-1MB for full legal description (the "Land"). 2. (Fill in the applicable paragraph and strike the other) a. During the period of six months immediately preceding the date of this declaration no work has been done, no surveys or architectural or engineering plans have been prepared and no materials have been furnished in connection with the erection, equipment, repair, protection or removal of any building or other structure on the Land or in connection with the improvement of the Land in any manner whatsoever. b. During the period of six months immediately preceding the date of this declaration certain work has been done and materials furnished in connection with the Land in the approximate total sum of \$ , but no work whatever remains to be done and no materials remain to be furnished to complete the construction in full compliance with the plans and specifications, nor are there any unpaid bills incurred for labor and materials used in making such improvements or repairs upon the Land, or for the services of architects, surveyors or engineers, except as by the undersigned Declarant, agrees to and does hereby indemnify and hold harmless Fidelity National Title Company against any and all claims arising therefrom. Owner has not previously conveyed the Land; is not a debtor in bankruptcy (and if a partnership, the general partner thereof is not a debtor in bankruptcy); and has not received notice of any pending court action affecting the title to 3. the Land. Except as shown in the above-referenced Preliminary Report/Commitment, there are no unpaid or unsatisfied 4. mortgages, deeds of trust, Uniform Commercial Code financing statements, regular assessments, special assessments, periodic assessments or any assessment from any source, claims of lien, special assessments, or taxes that constitute a lien against the Land or that affect the Land but have not been recorded in the public records. There are no violations of the coverages, conditions and restrictions as shown in the above-referenced Preliminary Report/Commitment. 5. The Land is currently in use as \_\_\_occupy/occupies the Land; and the following are all of the leases or other occupancy rights affecting the Land:

6.	There are no other persons or entities that assert an ownership interest in the Land, nor are there unrecorded easements, claims of easement, or boundary disputes that affect the Land.
7.	There are no outstanding options to purchase or rights of first refusal affecting the Land.

This declaration is made with the intention that Fidelity National Title Company (the "Company") and its policy issuing agents will rely upon it in issuing their title insurance policies and endorsements. Owner, by the undersigned Declarant, agrees to indemnify the Company against loss or damage (including attorneys fees, expenses, and costs) incurred by the Company as a result of any untrue statement made herein.

I declare under pe	enalty of p	perjury tl	hat the	foregoing	is true	and	correct	and t	that 1	this	declaration	was	executed	on .	 at
		_·													

Signature: \_

APPENDIX B SITE PHOTOGRAPHS



1. View looking at 23333 (left) and 23335 (back) Ave La Caza office spaces.



2. View within 23333 Ave La Caza at several paint containers.

## **Property Photographs**



VCS Environmental, Environmental Site Assessment 23333 and 23335 Ave La Caza Coto de Caza, CA



3. View looking southwest tennis courts next to equipment storage building.



4. View within 23333 Ave La Caza at storage room with training equipment.

### **Property Photographs**




VCS Environmental, Environmental Site Assessment 23333 and 23335 Ave La Caza Coto de Caza, CA

**Group Delta Consultants** 

2 Dolta Consultants PAGE

Project No: EN382

2



5. View within 23335 at design displays for Stonefield Development.



6. View looking north-northwest at unused tennis training equipment.

### **Property Photographs**



VCS Environmental, Environmental Site Assessment 23333 and 23335 Ave La Caza Coto de Caza, CA

**Group Delta Consultants** 



7. View looking at backside of 23335 Ave La Caza at storage area.



8. View looking east at east-adjacent property, County Club pool.

### **Property Photographs**



VCS Environmental, Environmental Site Assessment 23333 and 23335 Ave La Caza Coto de Caza, CA

**Group Delta Consultants** 



9. View looking at drainage course on west side of Site.




10. View looking west on Via Alondra road.


## **Property Photographs**



VCS Environmental, Environmental Site Assessment 23333 and 23335 Ave La Caza Coto de Caza, CA



11. View southeast at parking lot northeast to the Site.



12. View looking east at Ave La Caza road at residential and grassy land.

### **Property Photographs**



VCS Environmental, Environmental Site Assessment 23333 and 23335 Ave La Caza Coto de Caza, CA

**Group Delta Consultants** 

### APPENDIX C


ENVIRONMENTAL DATA RESOURCES, INC. REPORT (RADIUS SEARCH MAP, SANBORN MAPS, AERIAL PHOTOGRAPHS, TOPOGRAPHIC MAPS, & CITY DIRECTORIES)

### California Grand Villages At Coto De Caza

Via Venado Trabuco Canyon, CA 92679

Inquiry Number: 5448481.2s

October 09, 2018



The EDR Radius Man Report with GeoCheck®



6 Armstrong Road, 4th floor Shelton, CT 06484 Toll Free: 800.352.0050 www.edrnet.com

### **TABLE OF CONTENTS**

SECTION	PAGE
Executive Summary.	ES1
Overview Map	2
Detail Map.	3
Map Findings Summary	<b>4</b>
Map Findings.	8
Orphan Summary	15
Government Records Searched/Data Currency Tracking.	GR-1
GEOCHECK ADDENDUM	
Physical Setting Source Addendum	A-1
Physical Setting Source Summary	A-2
Physical Setting SSURGO Soil Map.	A-5
Physical Setting Source Map.	A-15
Physical Setting Source Map Findings	A-17
Physical Setting Source Records Searched	PSGR-1

Thank you for your business.
Please contact EDR at 1-800-352-0050 with any questions or comments.

#### **Disclaimer - Copyright and Trademark Notice**

This Report contains certain information obtained from a variety of public and other sources reasonably available to Environmental Data Resources, Inc. It cannot be concluded from this Report that coverage information for the target and surrounding properties does not exist from other sources. NO WARRANTY EXPRESSED OR IMPLIED, IS MADE WHATSOEVER IN CONNECTION WITH THIS REPORT. ENVIRONMENTAL DATA RESOURCES, INC. SPECIFICALLY DISCLAIMS THE MAKING OF ANY SUCH WARRANTIES, INCLUDING WITHOUT LIMITATION, MERCHANTABILITY OR FITNESS FOR A PARTICULAR USE OR PURPOSE. ALL RISK IS ASSUMED BY THE USER. IN NO EVENT SHALL ENVIRONMENTAL DATA RESOURCES, INC. BE LIABLE TO ANYONE, WHETHER ARISING OUT OF ERRORS OR OMISSIONS, NEGLIGENCE, ACCIDENT OR ANY OTHER CAUSE, FOR ANY LOSS OF DAMAGE, INCLUDING, WITHOUT LIMITATION, SPECIAL, INCIDENTAL, CONSEQUENTIAL, OR EXEMPLARY DAMAGES. ANY LIABILITY ON THE PART OF ENVIRONMENTAL DATA RESOURCES, INC. IS STRICTLY LIMITED TO A REFUND OF THE AMOUNT PAID FOR THIS REPORT. Purchaser accepts this Report "AS IS". Any analyses, estimates, ratings, environmental risk levels or risk codes provided in this Report are provided for illustrative purposes only, and are not intended to provide, nor should they be interpreted as providing any facts regarding, or prediction or forecast of, any environmental risk for any property. Only a Phase I Environmental Site Assessment performed by an environmental professional can provide information regarding the environmental risk for any property. Additionally, the information provided in this Report is not to be construed as legal advice.

Copyright 2018 by Environmental Data Resources, Inc. All rights reserved. Reproduction in any media or format, in whole or in part, of any report or map of Environmental Data Resources, Inc., or its affiliates, is prohibited without prior written permission.

EDR and its logos (including Sanborn and Sanborn Map) are trademarks of Environmental Data Resources, Inc. or its affiliates. All other trademarks used herein are the property of their respective owners.

A search of available environmental records was conducted by Environmental Data Resources, Inc (EDR). The report was designed to assist parties seeking to meet the search requirements of EPA's Standards and Practices for All Appropriate Inquiries (40 CFR Part 312), the ASTM Standard Practice for Environmental Site Assessments (E 1527-13), the ASTM Standard Practice for Environmental Site Assessments for Forestland or Rural Property (E 2247-16), the ASTM Standard Practice for Limited Environmental Due Diligence: Transaction Screen Process (E 1528-14) or custom requirements developed for the evaluation of environmental risk associated with a parcel of real estate.

#### TARGET PROPERTY INFORMATION

#### **ADDRESS**

VIA VENADO TRABUCO CANYON, CA 92679

#### **COORDINATES**

Latitude (North): 33.6232140 - 33° 37' 23.57' Longitude (West): 117.5773320 - 117° 34' 38.3

Universal Tranverse Mercator: Zone 11 UTM X (Meters): 446448.8 3720336.2 UTM Y (Meters):

Elevation: 863 ft. above sea leve

#### USGS TOPOGRAPHIC MAP ASSOCIATED WITH TARGET PROPERT

Target Property Map: 5636467 CANADA G OBERNADORA, CA

Version Date:

SANTIAGO PEAK, CA North Map:

Version Date:

#### **AERIAL PHOTOGRAPHY IN THIS REPO**

Portions of Photo from 20140603 Source:

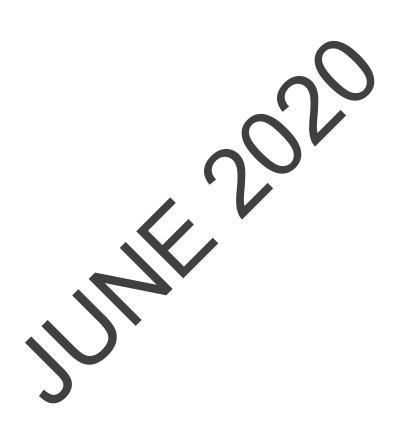
SDA

#### MAPPED SITES SUMMARY

Target Property Address: VIA VENADO TRABUCO CANYON, CA 92679

Click on Map ID to see full detail.

MAP				RELATIVE	DIST (ft. & mi.)
ID	SITE NAME	ADDRESS	DATABASE ACRONYMS	ELEVATION	DIRECTION
1	MOUNTAIN SHADOWS	23333 AVENIDA DE CAZ	WDS, CIWQS	Higher	1 ft.
A2	COTO DE CAZA GENERAL	23472 VISTA DEL VERD	LUST	Lower	1572, 0.298, WSW
A3	COTO DE CAZA GENERAL	23472 VISTA DEL VERD	LUST, ENF, HIST CORTESE	Lower	1572, 0.298, WSW



#### TARGET PROPERTY SEARCH RESULTS

The target property was not listed in any of the databases searched by EDR.

#### **DATABASES WITH NO MAPPED SITES**

No mapped sites were found in EDR's search of available ("reasonably ascertainable ") government records either on the target property or within the search radius around the target property for the following databases:

#### STANDARD ENVIRONMENTAL RECORDS

Federal	NPI	sita	liet

NPL..... National Priority List

Proposed NPL Proposed National Priority List Sites NPL LIENS Federal Superfund Liens

Federal Delisted NPL site list

Delisted NPL..... National Priority List Deletions

Federal CERCLIS list

FEDERAL FACILITY\_\_\_\_\_ Federal Facility Site Information listing SEMS\_\_\_\_\_ Superfund Enterprise Management System

Federal CERCLIS NFRAP site list

SEMS-ARCHIVE..... Superfund Enterprise Management System Archive

Federal RCRA CORRACTS facilities list

CORRACTS..... Corrective Action Report

Federal RCRA non-CORRACTS TSD facilities list

RCRA-TSDF......RCRA - Treatment, Storage and Disposal

Federal RCRA generators list

RCRA-LQG\_\_\_\_\_\_RCRA - Large Quantity Generators RCRA-SQG\_\_\_\_\_\_RCRA - Small Quantity Generators

RCRA-CESQG...... RCRA - Conditionally Exempt Small Quantity Generator

Federal institutional controls / engineering controls registries

LUCIS..... Land Use Control Information System

US ENG CONTROLS..... Engineering Controls Sites List

US INST CONTROL..... Sites with Institutional Controls

Federal ERNS list

ERNS..... Emergency Response Notification System

State- and tribal - equivalent NPL

RESPONSE...... State Response Sites

State- and tribal - equivalent CERCLIS

ENVIROSTOR..... EnviroStor Database

State and tribal landfill and/or solid waste disposal site lists

SWF/LF..... Solid Waste Information System

State and tribal leaking storage tank lists

INDIAN LUST..... Leaking Underground Storage Tanks on Indian Land

CPS-SLIC..... Statewide SLIC Cases

State and tribal registered storage tank lists

FEMA UST...... Underground Storage Tank Listing

UST...... Active UST Facilities

AST...... Aboveground Petroleum Storage Tank Facilities

INDIAN UST...... Underground Storage Tanks on Indian Land

State and tribal voluntary cleanup sites

VCP..... Voluntary Cleanup Program Properties

INDIAN VCP..... Voluntary Cleanup Priority Listing

State and tribal Brownfields sites

BROWNFIELDS..... Considered Brownfieds Sites Listing

ADDITIONAL ENVIRONMENTAL RECORDS

Local Brownfield lists

US BROWNFIELDS..... A Listing of Brownfields Sites

Local Lists of Landfill / Solid Waste Disposal Sites

WMUDS/SWAT...... Waste Management Unit Database

SWRCY..... Recycler Database

HAULERS...... Registered Waste Tire Haulers Listing

INDIAN ODI...... Report on the Status of Open Dumps on Indian Lands

ODI...... Open Dump Inventory

DEBRIS REGION 9..... Torres Martinez Reservation Illegal Dump Site Locations

IHS OPEN DUMPS..... Open Dumps on Indian Land

#### Local Lists of Hazardous waste / Contaminated Sites

US HIST CDL..... Delisted National Clandestine Laboratory Register

HIST Cal-Sites ..... Historical Calsites Database

SCH......School Property Evaluation Program

CDL...... Clandestine Drug Labs Toxic Pits...... Toxic Pits Cleanup Act Sites

#### Local Lists of Registered Storage Tanks

SWEEPS UST..... SWEEPS UST Listing

HIST UST..... Hazardous Substance Storage Container Database

CA FID UST..... Facility Inventory Database

CERS TANKS..... California Environmental Reporting System (CERS). Tanks

#### Local Land Records

LIENS	Environmental Liens Listing
LIENS 2	CERCLA Lien Information
DEED	Deed Restriction Listing

#### Records of Emergency Release Reports

HMIRS	Hazardous Materials Information	Reporting System
CHMIRS	California Hazardous Material In-	cident Report System

LDS.....Land Disposal Sites⊾isting MCS..... Military Cleanup Sites Listing Orange Co. Industrial Site\_\_\_\_ List of Industrial Site Cleanups SPILLS 90 data from FirstSearch

#### Other Ascertainable Records

Formerly Used Defense Sites
Department of Defense Sites
State Coalition for Remediation of Drycleaners Listing
Financial Assurance Information DOD ..

SCRD DRYCLEANERS....

US FIN ASSUR.....

**EPA WATCH LIST** EPA WATCH LIST.....

2020 COR ACTION\_\_\_\_\_\_2020 Corrective Action Program List TSCA\_\_\_\_\_\_Toxic Substances Control Act

TSCA TRIS..... Toxic Chemical Release Inventory System

SSTS..... Section 7 Tracking Systems ROD...... Records Of Decision RMP..... Risk Management Plans

PRP..... Potentially Responsible Parties PADS..... PCB Activity Database System

ICIS...... Integrated Compliance Information System

Act)/TSCA (Toxic Substances Control Act)

MLTS..... Material Licensing Tracking System COAL ASH DOE..... Steam-Electric Plant Operation Data

COAL ASH EPA..... Coal Combustion Residues Surface Impoundments List

PCB TRANSFORMER...... PCB Transformer Registration Database

RADINFO Radiation Information Database

HIST FTTS..... FIFRA/TSCA Tracking System Administrative Case Listing

DOT OPS..... Incident and Accident Data

CONSENT..... Superfund (CERCLA) Consent Decrees

INDIAN RESERV..... Indian Reservations

FUSRAP..... Formerly Utilized Sites Remedial Action Program

UMTRA..... Uranium Mill Tailings Sites

LEAD SMELTERS..... Lead Smelter Sites

US AIRS..... Aerometric Information Retrieval System Facility Subsystem

US MINES..... Mines Master Index File

ABANDONED MINES..... Abandoned Mines

FINDS..... Facility Index System/Facility Registry System

UXO...... Unexploded Ordnance Sites

DOCKET HWC..... Hazardous Waste Compliance Docket Listing ECHO..... Enforcement & Compliance History Information

FUELS PROGRAM..... EPA Fuels Program Registered Listing

CA BOND EXP. PLAN..... Bond Expenditure Plan

Cortese "Cortese" Hazardous Waste & Substances

CUPA Listings\_\_\_\_\_ CUPA Resources List DRYCLEANERS..... Cleaner Facilities EMI..... Emissions Inventory Data

ENF..... Enforcement Action Listing

Financial Assurance Information Lis

HAZNET..... Facility and Manifest Data

ICE.....ICE

HWP..... EnviroStor Permitted Facilities Lis

HWT..... Registered Hazardous Waste Transporter Database

MINES Site Location Listing

MWMP Medical Waste Management Program Listing NPDES Permits Listing

PEST LIC...... Pesticide Regulation Licenses Listing

PROC. Certified Processors Database
Notify 65. Proposition 65 Records

UIC\_\_\_\_\_UIC Listing

WASTEWATER PITS...... Oil Wastewater Pits Listing

OTHER OIL GAS..... OTHER OIL & GAS (GEOTRACKER) PROD WATER PONDS......PROD WATER PONDS (GEOTRACKER)
PROJECT.......PROJECT (GEOTRACKER)

PROJECT....

CERS..... **CERS** 

UIC GEO (GEOTRACKER) UIC GEO.....

Waste Discharge Requirements Listing WELL STIM PROJ...... Well Stimulation Project (GEOTRACKER) SAMPLING POINT..... SAMPLING POINT (GEÒTRACKER)

### **EDR HIGH RISK HISTORICAL RECORDS**

### **EDR Exclusive Records**

EDR MGP..... EDR Proprietary Manufactured Gas Plants

EDR Hist Auto\_\_\_\_\_\_ EDR Exclusive Historical Auto Stations EDR Hist Cleaner.\_\_\_\_ EDR Exclusive Historical Cleaners

#### **EDR RECOVERED GOVERNMENT ARCHIVES**

#### Exclusive Recovered Govt. Archives

RGA LF	Recovered Government Archive Solid Waste Facilities List
RGA LUST	Recovered Government Archive Leaking Underground Storage Tank

#### **SURROUNDING SITES: SEARCH RESULTS**

Surrounding sites were identified in the following databases.

Elevations have been determined from the USGS Digital Elevation Model and should be evaluated on a relative (not an absolute) basis. Relative elevation information between sites of close proximity should be field verified. Sites with an elevation equal to or higher than the target property have been differentiated below from sites with an elevation lower than the target property Page numbers and map identification numbers refer to the EDR Radius Map report where detailed data on individual sites can be reviewed.

Sites listed in **bold italics** are in multiple databases.

Unmappable (orphan) sites are not considered in the foregoing analysis

### STANDARD ENVIRONMENTAL RECORDS

### State and tribal leaking storage tank lists

LUST: Leaking Underground Storage Tank (LUST) Sites included in GeoTracker. GeoTracker is the Water Boards data management system for sites that impact, or have the potential to impact, water quality in California, with emphasis on groundwater.

A review of the LUST list, as provided by EDR, has revealed that there are 2 LUST sites within approximately 0.5 miles of the target property.

Lower Elevation	Address	Direction / Distance	Map ID	Page
COTO DE CAZA GENERAL	23472 VISTA DEL VERD	WSW 1/4 - 1/2 (0.298 mi.)	A2	9
Database: LUST REG 9, Date of G	overnment Version: 03/01/2001			
Closed Date: 3/14/95				
Status: Case Closed				
Case Number: 9UT2861				
COTO DE CAZA GENERAL	23472 VISTA DEL VERD	WSW 1/4 - 1/2 (0.298 mi.)	A3	10
Database: ORANGE CO. LUST, Da	ate of Government Version: 07/13/2018			
Database: LUST, Date of Governm	ent Version: 09/10/2018			

Status: Completed - Case Closed

Facility Id: 94UT041 Global Id: T0605902506

### ADDITIONAL ENVIRONMENTAL RECORDS

### Other Ascertainable Records

HIST CORTESE: The sites for the list are designated by the State Water Resource Control Board [LUST], the Integrated Waste Board [SWF/LS], and the Department of Toxic Substances Control [CALSITES]. This listing is no longer updated by the state agency.

A review of the HIST CORTESE list, as provided by EDR, and dated 04/01/2001 has revealed that there is 1 HIST CORTESE site within approximately 0.5 miles of the target property.

Lower Elevation	Address	Direction / Distance	Map ID	Page
COTO DE CAZA GENERAL	23472 VISTA DEL VERD	WSW 1/4 - 1/2 (0.298 mi.)	A3	10
Reg Id: 9UT2861				

WDS: California Water Resources Control Board - Waste Discharge System

A review of the WDS list, as provided by EDR, and dated 06/19/2007 has revealed that there is 1 WDS site within approximately 0.001 miles of the target property.

Equal/Higher Elevation	Address Direction / Distance	Map ID	Page
MOUNTAIN SHADOWS	23333 AVENIDA DE CAZ 0 - 1/8 (0.000 mi.)	1	8
Facility Status: A Facility Id: 9 000001367			

CIWQS: The California Integrated Water Quality System (CIWQS) is a computer system used by the State and Regional Water Quality Control Boards to track information about places of environmental interest, manage permits and other orders, track inspections, and manage violations and enforcement activities.

A review of the CIWQS list, as provided by EDR, and dated 09/04/2018 has revealed that there is 1 CIWQS site within approximately 2.001 miles of the target property.

Equal/Higher Elevation	Address	Direction / Distance	Map ID	Page
MOUNTAIN SHADOWS	23333 AVENIDA DE CAZ	0 - 1/8 (0.000 mi.)	1	8

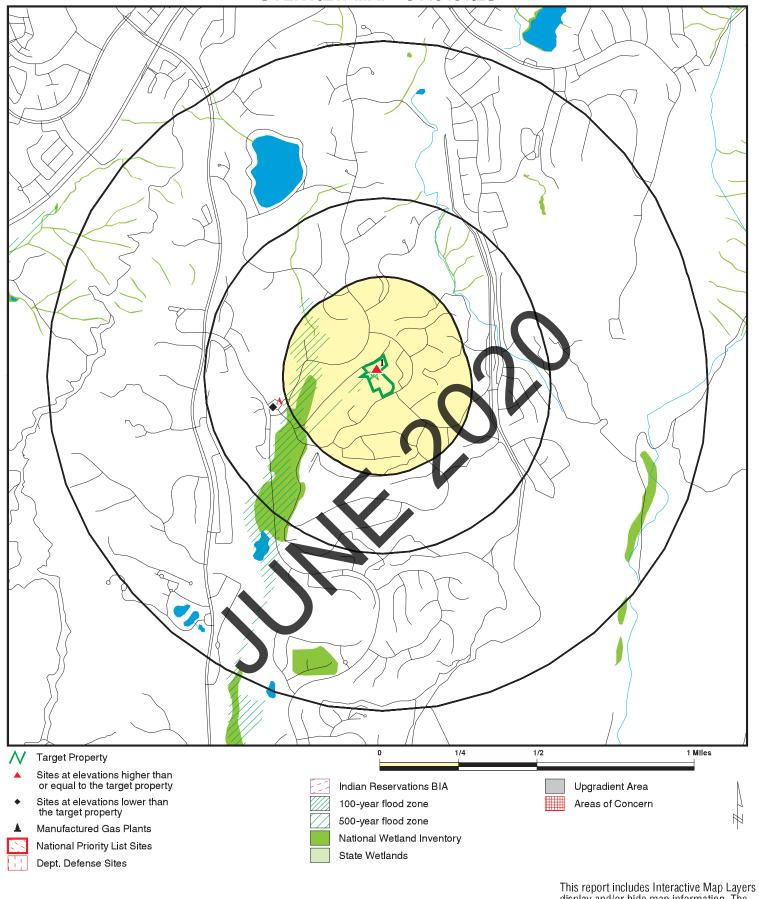
Due to poor or inadequate address information, the following sites were not mapped. Count: 1 records.

Site Name Database(s)

VERIZON WIRELESS: COTO DE CAZA FINDS



# **OVERVIEW MAP - 5448481.2S**



This report includes Interactive Map Layers to display and/or hide map information. The legend includes only those icons for the default map view.

SITE NAME: California Grand Villages At Coto De Caza

ADDRESS: Via Venado

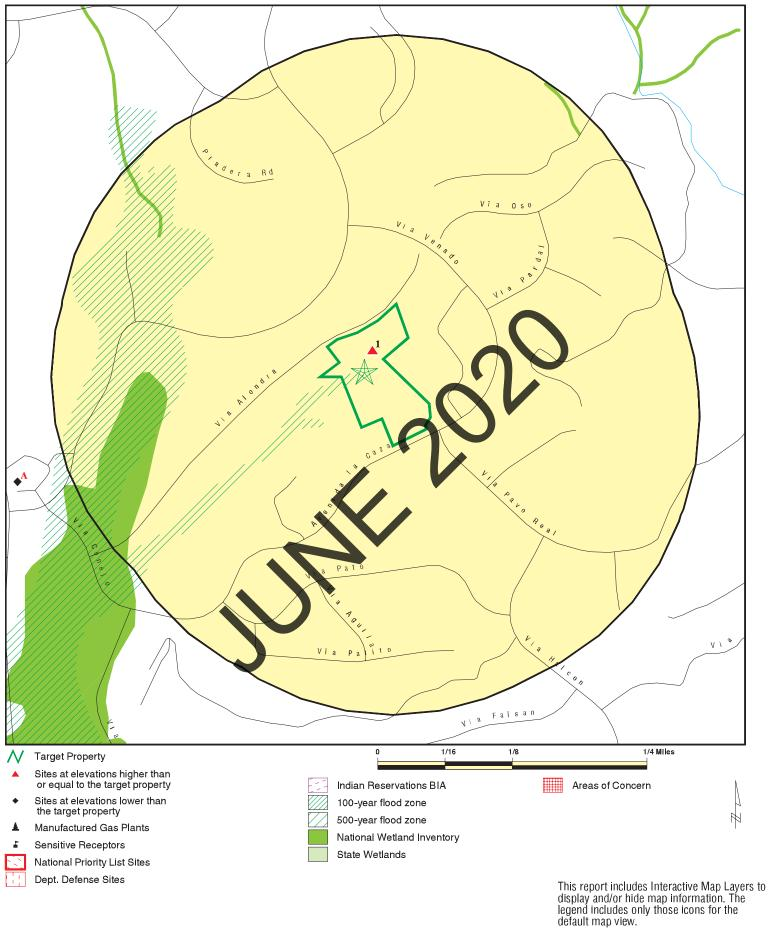
Trabuco Canyon CA 92679 LAT/LONG: 33.623214 / 117.577332

CLIENT: CONTACT: Group Delta Consultants

Elaine Horng INQUIRY #: 5448481.2s

DATE: October 09, 2018 8:38 pm

# **DETAIL MAP - 5448481.2S**



SITE NAME: California Grand Villages At Coto De Caza
ADDRESS: Via Venado
Trabuco Canyon CA 92679
LAT/LONG: 33.623214 / 117.577332

CLIENT: Group Delta Consultants
CONTACT: Elaine Horng
INQUIRY #: 5448481.2s
DATE: October 09, 2018 8:40 pm

Database	Search Distance (Miles)	Target Property	< 1/8	1/8 - 1/4	1/4 - 1/2	1/2 - 1	> 1	Total Plotted
STANDARD ENVIRONMENT	TAL RECORDS							
Federal NPL site list								
NPL Proposed NPL NPL LIENS	1.000 1.000 0.001		0 0 0	0 0 NR	0 0 NR	0 0 NR	NR NR NR	0 0 0
Federal Delisted NPL sit	te list							
Delisted NPL	1.000		0	0	0	0	NR	0
Federal CERCLIS list								
FEDERAL FACILITY SEMS	0.500 0.500		0 0	0 0	0	NR NR	NR NR	0 0
Federal CERCLIS NFRA	P site list				7/			
SEMS-ARCHIVE	0.500		0	0	0	NR	NR	0
Federal RCRA CORRAC	TS facilities li	st						
CORRACTS	1.000		0	0	0	0	NR	0
Federal RCRA non-COR	RACTS TSD fa	acilities list						
RCRA-TSDF	0.500		0	9	0	NR	NR	0
Federal RCRA generator	rs list		•					
RCRA-LQG RCRA-SQG RCRA-CESQG	0.250 0.250 0.250	1	0 0	0 0 0	NR NR NR	NR NR NR	NR NR NR	0 0 0
Federal institutional cor engineering controls re			•					
LUCIS US ENG CONTROLS US INST CONTROL	0.500 0.500 0.500		0 0 0	0 0 0	0 0 0	NR NR NR	NR NR NR	0 0 0
Federal ERNS list								
ERNS	0.001		0	NR	NR	NR	NR	0
State- and tribal - equiva	alent NPL							
RESPONSE	1.000		0	0	0	0	NR	0
State- and tribal - equiva	alent CERCLIS	;						
ENVIROSTOR	1.000		0	0	0	0	NR	0
State and tribal landfill a solid waste disposal site								
SWF/LF	0.500		0	0	0	NR	NR	0
State and tribal leaking	storage tank li	ists						
LUST	0.500		0	0	2	NR	NR	2

Database	Search Distance (Miles)	Target Property	< 1/8	1/8 - 1/4	1/4 - 1/2	<u>1/2 - 1</u>	> 1	Total Plotted
INDIAN LUST CPS-SLIC	0.500 0.500		0 0	0 0	0 0	NR NR	NR NR	0 0
State and tribal registere	d storage tan	k lists						
FEMA UST UST AST INDIAN UST	0.250 0.250 0.250 0.250		0 0 0 0	0 0 0 0	NR NR NR NR	NR NR NR NR	NR NR NR NR	0 0 0
State and tribal voluntary	cleanup site	s						
VCP INDIAN VCP	0.500 0.500		0	0 0	0	NR NR	NR NR	0 0
State and tribal Brownfie	lds sites							
BROWNFIELDS	0.500		0	0	0	NR	NR	0
ADDITIONAL ENVIRONMEN	TAL RECORDS	<b>;</b>			7			
Local Brownfield lists		-						
US BROWNFIELDS	0.500		0	Q	0	NR	NR	0
Local Lists of Landfill / S Waste Disposal Sites	olid			1				
WMUDS/SWAT SWRCY HAULERS INDIAN ODI ODI DEBRIS REGION 9 IHS OPEN DUMPS	0.500 0.500 0.001 0.500 0.500 0.500 0.500		0 0 0 0 0 0 0 0	0 0 NR 0 0 0	0 0 NR 0 0 0	NR NR NR NR NR NR	NR NR NR NR NR NR	0 0 0 0 0
Local Lists of Hazardous Contaminated Sites	waste /							
US HIST CDL HIST Cal-Sites SCH CDL Toxic Pits US CDL CERS HAZ WASTE	0.001 1.000 0.250 0.001 1.000 6.001 0.250	)	0 0 0 0 0	NR 0 0 NR 0 NR 0	NR 0 NR NR 0 NR	NR 0 NR NR 0 NR	NR NR NR NR NR NR	0 0 0 0 0
Local Lists of Registered	Storage Tan	ks						
SWEEPS UST HIST UST CA FID UST CERS TANKS	0.250 0.250 0.250 0.250		0 0 0 0	0 0 0 0	NR NR NR NR	NR NR NR NR	NR NR NR NR	0 0 0 0
Local Land Records								
LIENS LIENS 2	0.001 0.001		0 0	NR NR	NR NR	NR NR	NR NR	0

Database	Search Distance (Miles)	Target Property	< 1/8	1/8 - 1/4	1/4 - 1/2	1/2 - 1	> 1	Total Plotted
DEED	0.500		0	0	0	NR	NR	0
Records of Emergency Re	elease Repo	rts						
HMIRS CHMIRS LDS MCS Orange Co. Industrial Site SPILLS 90	0.001 0.001 0.001 0.001 0.001		0 0 0 0 0	NR NR NR NR NR NR	NR NR NR NR NR	NR NR NR NR NR	NR NR NR NR NR	0 0 0 0 0
Other Ascertainable Reco								
RCRA NonGen / NLR FUDS DOD SCRD DRYCLEANERS US FIN ASSUR EPA WATCH LIST 2020 COR ACTION TSCA TRIS SSTS ROD RMP RAATS PRP PADS ICIS FTTS MLTS COAL ASH DOE COAL ASH EPA PCB TRANSFORMER RADINFO HIST FTTS DOT OPS CONSENT INDIAN RESERV FUSRAP UMTRA LEAD SMELTERS US MINES ABANDONED MINES FINDS UXO DOCKET HWC	0.250 1.000 1.000 1.000 0.500 0.001			0 0 0 0 NR O RR O R PRESENTATION O NR O	NR O O O NR	NR O O NR NR NR NR O R R R R R R R R R R	NR N	
ECHO FUELS PROGRAM CA BOND EXP. PLAN Cortese CUPA Listings	0.001 0.250 1.000 0.500 0.250		0 0 0 0	NR 0 0 0 0	NR NR 0 0 NR	NR NR 0 NR NR	NR NR NR NR NR	0 0 0 0 0

Database	Search Distance (Miles)	Target Property	< 1/8	1/8 - 1/4	1/4 - 1/2	1/2 - 1	> 1	Total Plotted
DRYCLEANERS	0.250		0	0	NR	NR	NR	0
EMI	0.001		0	NR	NR	NR	NR	0
ENF	0.001		0	NR	NR	NR	NR	0
Financial Assurance	0.001		0	NR	NR	NR	NR	0
HAZNET	0.001		0	NR	NR	NR	NR	0
ICE	0.001		0	NR	NR 1	NR NR	NR	0 1
HIST CORTESE HWP	0.500 1.000		0 0	0 0	1 0	0	NR NR	0
HWT	0.250		0	0	NR	NR	NR	0
MINES	0.001		0	NR	NR	NR	NR	Õ
MWMP	0.250		Ö	0	NR	NR	NR	Ö
NPDES	0.001		0	NR	NR	NR	NR	0
PEST LIC	0.001		0	NR	NR	NR	NR	0
PROC	0.500		0	0	0	NR	NR	0
Notify 65	1.000		0	0	0	0	NR	0
UIC WASTEWATER PITS	0.001 0.500		0 0	NR	NR	NR NR	NR NR	0 0
WDS	0.001		1	0 NR	0 NR	NR	NR	1
WIP	0.250		Ö	0	NR	NR	NR	Ö
MILITARY PRIV SITES	0.001		0	NR	NR	NR	NR	Ő
NON-CASE INFO	0.001		0	NR	NR	NR	NR	0
OTHER OIL GAS	0.001		0	NR	NR	NR	NR	0
PROD WATER PONDS	0.001		0	NR	NR	NR	NR	0
PROJECT	0.001		0	NR	NR	NR	NR	0
CERS	0.001		0	NR	NR	NR	NR	0
UIC GEO WDR	0.001 0.001		0	NR NR	NR NR	NR NR	NR NR	0 0
CIWQS	0.001		14	NR	NR	NR	NR	1
WELL STIM PROJ	0.001	/ X	0	NR	NR	NR	NR	Ö
SAMPLING POINT	0.001		0	NR	NR	NR	NR	Ö
EDR HIGH RISK HISTORICA	L RECORDS	7	•					
EDR Exclusive Records								
EDR MGP	1.000	7	0	0	0	0	NR	0
EDR Hist Auto	0.125		0	NR	NR	NR	NR	0
EDR Hist Cleaner	0.125		0	NR	NR	NR	NR	0
EDR RECOVERED GOVERNMENT ARCHIVES								
Exclusive Recovered Govt. Archives								
RGA LF	0.001		0	NR	NR	NR	NR	0
RGA LUST	0.001		0	NR	NR	NR	NR	0
- Totals		0	2	0	3	0	0	5
		-	_	-	<del>-</del>	•	ū	-

### NOTES:

TP = Target Property

NR = Not Requested at this Search Distance

Sites may be listed in more than one database

MAP FINDINGS Map ID

Direction Distance

Elevation Site Database(s) **EPA ID Number** 

1 **MOUNTAIN SHADOWS WDS** S106905458 23333 AVENIDA DE CAZA **CIWQS** N/A

< 1/8 , CA 2679

1 ft.

WDS:

Relative: Facility ID: San Diego 000001367 Higher

Facility Type: Facility Status:

Active - Any facility with a continuous or seasonal discharge that is Actual: under Waste Discharge Requirements.

887 ft.

NPDES Number: Not reported Subregion:

Facility Telephone: 9495814663 Facility Contact: **NEIL MORRISION** 

SADDLEBACK VINEYARDS LLC Agency Name: Agency Address: 23333 AVENIDA DE CAZA Agency City, St, Zip: COTA DE CAZA 92679 **NEIL MORRISION** Agency Contact:

Agency Telephone: 9495814663

Agency Type: SIC Code: 0

SIC Code 2: Not reported Primary Waste Type: Not reported Primary Waste: Not reported Waste Type2: Not reported Waste2: Not reported Primary Waste Type: Not reported

Secondary Waste: Not reported Secondary Waste Type: Not reported

Design Flow: Baseline Flow: 0

Reclamation: Not reported POTW: Not reported

Treat To Water:

Categor C - Facilities having no waste treatment systems, such as dischargers or thosewho must comply through best ment practices, facilities with passive waste treatment and systems, such as septic systems with subsurface disposal, or schargers having waste storage systems with land disposal such as dairy waste ponds.

CIWQS:

Complexity:

Saddleback Vineyards LLC Agency:

Agency Address: Not reported Place/Project Type: Dredge/Fill Site SIC/NAICS: Not reported

Region:

**CERFILLEXC** Program: Regulatory Measure Status: Historical Regulatory Measure Type: 401 Certification Order Number: Not reported 9 000001367 WDID: NPDES Number: Not reported Adoption Date: Not reported Effective Date: 10/10/2004 Termination Date: Not reported Expiration/Review Date: Not reported Design Flow: Not reported Major/Minor: Not reported

**EDR ID Number** 

MAP FINDINGS Map ID

Direction Distance

**EDR ID Number** Elevation Site Database(s) **EPA ID Number** 

**MOUNTAIN SHADOWS (Continued)** 

S106905458

С Complexity: 0 TTWQ: Enforcement Actions within 5 years: 0 Violations within 5 years: 0

Latitude: Not reported Longitude: Not reported

**A2 COTO DE CAZA GENERAL STORE** wsw

1/4-1/2 0.298 mi.

23472 VISTA DEL VERDE COTO DE CAZA, CA 92679

1572 ft. Site 1 of 2 in cluster A

Relative: LUST REG 9: Lower Region:

Actual: 826 ft.

Case Closed Status: Case Number: 9UT2861 Local Case: 94UT41 Substance: Gasoline Not reported Qty Leaked: Abate Method: Not reported Local Agency: Orange Tank Closure How Found: How Stopped: Close Tank

Source: Unknown Cause: Unknown Local Agency Lead Agency: Case Type: Soil only 07/07/1994 Date Found: Date Stopped: 07/07/199

Confirm Date: 8/3/94 Submit Workplan: 10/20/199 Prelim Assess: Desc Pollution: ot reported Remed Plan: Remed Action: reported

Began Monitor: 7/1994 Release Date: Enforce Date: 29/84 Closed Date: 3/14/95

Enforce Type: Cleanup and Abatement Orders

Pilot Program: LOP 901.20 Basin Number: GW Depth: 19

Beneficial Use: Municipal groundwater use

NPDES Number: Not reported Priority: Not reported

File Dispn: File discarded, case closed Interim Remedial Actions: No Cleanup and Abatement order Number: 84-15 Waste Discharge Requirement Number: Not reported LUST S102428406 N/A

Direction Distance

Elevation Site Database(s) EPA ID Number

A3 COTO DE CAZA GENERAL STORE LUST \$105027092

23472 VISTA DEL VERDE ENF N/A

1/4-1/2 COTO DE CAZA, CA 92679 HIST CORTESE

0.298 mi.

**WSW** 

1572 ft. Site 2 of 2 in cluster A

Relative: LUST:

 Lower
 Lead Agency:
 ORANGE COUNTY LOP

 Actual:
 Case Type:
 LUST Cleanup Site

826 ft. Geo Track: http://geotracker.waterboards.ca.gov/profile\_report.asp?global\_id=T0605902506

Global Id: T0605902506 Latitude: 33.621826 Longitude: -117.582574

Status: Completed - Case Closed

Status Date: 03/14/1995 Case Worker: JS RB Case Number: 9UT2861

Local Agency: ORANGE COUNTY LOP

File Location: Local Agency
Local Case Number: 94UT041
Potential Media Affect: Soil
Potential Contaminants of Concern: Gasoline
Site History: Not reported

LUST:

Global Id: T0605902506
Contact Type: Local Agency Caseworker
Contact Name: DENAMARIE BAKER
Organization Name: ORANGE COUNTY LOP

Address: 1241 DYER ROAD, STÉ. 120 City: SANTA AN

Email: dbaker@ochca.c
Phone Number: 7144336255

Global Id: T0605902506

Contact Type:
Contact Name:
Organization Name:
Address:
Local Agency Caseworker
JANJES STROZIER
ORANGE COUNTY LOP
1241 E. DYER ROAD SUITE 120

City: SANTA ANA

Email: jstrozier@ochca.com Phone Number: 7144336273

LUST:

Global Id: T0605902506
Action Type: Other
Date: 07/27/1994
Action: Leak Reported

 Global Id:
 T0605902506

 Action Type:
 Other

 Date:
 07/27/1994

 Action:
 Leak Discovery

LUST:

Global Id: T0605902506

Status: Completed - Case Closed

Status Date: 03/14/1995

**EDR ID Number** 

Direction Distance Elevation

vation Site Database(s) EPA ID Number

#### **COTO DE CAZA GENERAL STORE (Continued)**

S105027092

**EDR ID Number** 

Global Id: T0605902506

Status: Open - Case Begin Date

Status Date: 07/27/1994

ORANGE CO. LUST:

Region: ORANGE Facility Id: 94UT041

Released Substance: Gasoline-Automotive (motor gasoline and additives), leaded & unleaded

Not reported

Date Closed: 03/14/1995 Record ID: RO0001967

ENF:

Region: 9 Facility Id: 215877

Agency Name: Coto De Caza Ltd

Place Type: Facility
Place Subtype: Not reported
Facility Type: Industrial

Agency Type: Privately-Owned Business # Of Agencies: 1

 Place Latitude:
 33.61968 9999

 Place Longitude:
 -117.583116

 SIC Code 1:
 554

SIC Desc 1: Gasoline service stations

SIC Code 2: Not reported SIC Desc 2: reported SIC Code 3: t reported SIC Desc 3: NAICS Code 1: NAICS Desc 1: ot reported NAICS Code 2: Not reported NAICS Desc 2: Not reported NAICS Code 3: Not reported

NAICS Desc 3: # Of Places:

Source Of Facility: Reg Meas Not reported Design Flow: Threat To Water Quali Not reported Complexity: Not reported Pretreatment: Not reported Facility Waste Type: Not reported Facility Waste Type 2: Not reported Facility Waste Type 3: Not reported Facility Waste Type 4: Not reported Program: UST

Program Category1: TANKS
Program Category2: Not reported
# Of Programs: 1

WDID: 9 000250N97
Reg Measure Id: 161629
Reg Measure Type: Unregulated

Region:

Order #: Not reported Npdes# CA#: Not reported Major-Minor: Not reported Not reported Not reported

Direction Distance Elevation

Site EDR ID Number

EDR ID Number

EPA ID Number

### COTO DE CAZA GENERAL STORE (Continued)

S105027092

Npdes Type: Not reported Reclamation: Not reported Dredge Fill Fee: Not reported 301H: Not reported Application Fee Amt Received: Not reported Historical Status: Status Date: 06/17/2005 Not reported Effective Date: Expiration/Review Date: Not reported Termination Date: Not reported WDR Review - Amend: Not reported WDR Review - Revise/Renew: Not reported Not reported WDR Review - Rescind: WDR Review - No Action Required: Not reported WDR Review - Pending: Not reported WDR Review - Planned: Not reported

Status Enrollee: N

Individual/General:
Not reported
Fee Code:
Not reported
Direction/Voice:
Passive
Enforcement Id(EID):
Region:
9
Order / Resolution Number:
96-063

Enforcement Action Type: Clean-up and Abatement Order

Effective Date:

Adoption/Issuance Date:
Achieve Date:
Achieve Date:
Termination Date:
ACL Issuance Date:
EPL Issuance Date:
Status:

12/16/1996
Not reported
Not reported
Not reported
Not reported
Not reported
Historical

Title: Enforcement - 9 000250N97

Description:

Program:

Latest Milestone Completion Date:

UNKNOWN
UST
Not reported

# Of Programs 1 1
Total Assessment Amount: 0
Initial Assessed Amount: 0
Liability \$ Amount: 0
Project \$ Amount: 0
Liability \$ Paid: 0
Project \$ Completed: 0

Total \$ Paid/Completed Amount:

Region: 9 Facility ld: 215877

Agency Name: Coto De Caza Ltd

Place Type: Facility
Place Subtype: Not reported
Facility Type: Industrial

Agency Type: Privately-Owned Business

0

# Of Agencies:

 Place Latitude:
 33.619687999999

 Place Longitude:
 -117.583116

SIC Code 1: 554

SIC Desc 1: Gasoline service stations

SIC Code 2: Not reported

MAP FINDINGS Map ID

Direction Distance Elevation

Site Database(s) **EPA ID Number** 

### **COTO DE CAZA GENERAL STORE (Continued)**

S105027092

**EDR ID Number** 

SIC Desc 2: Not reported SIC Code 3: Not reported SIC Desc 3: Not reported NAICS Code 1: Not reported NAICS Desc 1: Not reported NAICS Code 2: Not reported NAICS Desc 2: Not reported NAICS Code 3: Not reported NAICS Desc 3: Not reported

# Of Places:

Source Of Facility: Reg Meas Design Flow: Not reported Threat To Water Quality: Not reported Complexity: Not reported Pretreatment: Not reported Facility Waste Type: Not reported Facility Waste Type 2: Not reported Facility Waste Type 3: Not reported Facility Waste Type 4: Not reported Program: UST

Program Category1: **TANKS** Program Category2: Not reported # Of Programs:

WDID: 9 000250 Reg Measure Id: 161629 Reg Measure Type: regulated

t report

ot reported

Not reported

Not reported

Region: Order #: Npdes# CA#: Major-Minor: Npdes Type: Reclamation: Dredge Fill Fee:

301H: Application Fee Ant Received

Not reported Historical Status: Status Date: 06/17/2005 Effective Date: Not reported Expiration/Review Date Not reported Termination Date: Not reported WDR Review - Amend Not reported WDR Review - Revise/Renew: Not reported WDR Review - Rescind: Not reported WDR Review - No Action Required: Not reported WDR Review - Pending: Not reported WDR Review - Planned: Not reported

Status Enrollee:

Individual/General: Not reported Fee Code: Not reported Direction/Voice: Passive Enforcement Id(EID): 220524 Region: Order / Resolution Number: 84-015

**Enforcement Action Type:** Clean-up and Abatement Order

Effective Date: 02/29/1984 Adoption/Issuance Date: Not reported Achieve Date: Not reported

Direction Distance Elevation

Site Database(s) EPA ID Number

### COTO DE CAZA GENERAL STORE (Continued)

S105027092

**EDR ID Number** 

Termination Date:

ACL Issuance Date:

EPL Issuance Date:

Status:

Not reported

Not reported

Historical

Title: Enforcement - 9 000250N97

Description: UNKNOWN

Program: UST

Latest Milestone Completion Date: Not reported

# Of Programs1: 1
Total Assessment Amount: 0
Initial Assessed Amount: 0
Liability \$ Amount: 0
Project \$ Amount: 0
Liability \$ Paid: 0
Project \$ Completed: 0
Total \$ Paid/Completed Amount: 0

### HIST CORTESE:

Region: CORTESE Facility County Code: 30
Reg By: LTNKA
Reg Id: 9UT2861

Count: 1 records. ORPHAN SUMMARY

City	EDR ID	Site Name	Site Address	Zip	Database(s)
COTO DE CAZA	1023306057	VERIZON WIRELESS: COTO DE CAZA	32154 VIOLETA LANE (AVENIDA LA	92679	FINDS



To maintain currency of the following federal and state databases, EDR contacts the appropriate governmental agency on a monthly or quarterly basis, as required.

**Number of Days to Update:** Provides confirmation that EDR is reporting records that have been updated within 90 days from the date the government agency made the information available to the public.

### STANDARD ENVIRONMENTAL RECORDS

#### Federal NPL site list

NPL: National Priority List

National Priorities List (Superfund). The NPL is a subset of CERCLIS and identifies over 1,200 sites for priority cleanup under the Superfund Program. NPL sites may encompass relatively large areas. As such, EDR provides polygon coverage for over 1,000 NPL site boundaries produced by EPA's Environmental Photographic Interpretation Center (EPIC) and regional EPA offices.

Date of Government Version: 07/17/2018
Date Data Arrived at EDR: 08/09/2018

Date Made Active in Reports: 09/07/2018 Number of Days to Update: 29 Source: EPA
Telephone: N/A

Last EDR Contact: 10/04/2018
Next Scheduled EDR Contact: 01/14/2018

Data Release Frequency: Quarterly

**NPL Site Boundaries** 

Sources

EPA's Environmental Photographic Interpretation Center (EPIC)

Telephone: 202-564-7333

**EPA Region 1** 

Telephone 617-918-1143

EPA Region 3

Telephone 215-814-5418

EPA Region 4

Telephone 404-562-8033

EPA Region 5

Telephone 312-886-6686

EPA Region 10

Telephone 206-553-8665

EPA Region (

Telephone: 214-655-6659

PA Region 7

Telephone: 913-551-7247

PA Region 8

Telephone: 303-312-6774

EPA Region 9

Telephone: 415-947-4246

Proposed NPL: Proposed National Priority List Sites

A site that has been proposed of listing on the National Priorities List through the issuance of a proposed rule in the Federal Register. EPA then accepts public comments on the site, responds to the comments, and places on the NPL those sites that continue to meet the requirements for listing.

Date of Government Version: 07/17/2018 Date Data Arrived at EDR: 08/09/2018 Date Made Active in Reports: 09/07/2018

Number of Days to Update: 29

Source: EPA Telephone: N/A

Last EDR Contact: 10/04/2018

Next Scheduled EDR Contact: 01/14/2019 Data Release Frequency: Quarterly

NPL LIENS: Federal Superfund Liens

Federal Superfund Liens. Under the authority granted the USEPA by CERCLA of 1980, the USEPA has the authority to file liens against real property in order to recover remedial action expenditures or when the property owner received notification of potential liability. USEPA compiles a listing of filed notices of Superfund Liens.

Date of Government Version: 10/15/1991 Date Data Arrived at EDR: 02/02/1994 Date Made Active in Reports: 03/30/1994

Number of Days to Update: 56

Source: EPA

Telephone: 202-564-4267 Last EDR Contact: 08/15/2011

Next Scheduled EDR Contact: 11/28/2011 Data Release Frequency: No Update Planned

#### Federal Delisted NPL site list

Delisted NPL: National Priority List Deletions

The National Oil and Hazardous Substances Pollution Contingency Plan (NCP) establishes the criteria that the EPA uses to delete sites from the NPL. In accordance with 40 CFR 300.425.(e), sites may be deleted from the NPL where no further response is appropriate.

Date of Government Version: 07/17/2018 Date Data Arrived at EDR: 08/09/2018 Date Made Active in Reports: 09/07/2018

Number of Days to Update: 29

Source: EPA Telephone: N/A

Last EDR Contact: 10/04/2018

Next Scheduled EDR Contact: 01/14/2019 Data Release Frequency: Quarterly

#### Federal CERCLIS list

FEDERAL FACILITY: Federal Facility Site Information listing

A listing of National Priority List (NPL) and Base Realignment and Closure (BRAC) sites found in the Comprehensive Environmental Response, Compensation and Liability Information System (CERCLIS) Database where EPA Federal Facilities Restoration and Reuse Office is involved in cleanup activities.

Date of Government Version: 11/07/2016 Date Data Arrived at EDR: 01/05/2017 Date Made Active in Reports: 04/07/2017

Number of Days to Update: 92

Source: Environmental Protection Agency

Telephone: 703-603-8704

Last EDR Confact: 07/06/2018

Next Scheduled EDR Contact: 10/15/2018

Data Release Frequency Varies

#### SEMS: Superfund Enterprise Management System

SEMS (Superfund Enterprise Management System) tracks hazardous waste sites, potentially hazardous waste sites, and remedial activities performed in support of EPA's Superfund Program across the United States. The list was formerly know as CERCLIS, renamed to SEMS by the EPA'n 2015. The list contains data on potentially hazardous waste sites that have been reported to the USEPA by states, municipalities, private companies and private persons, pursuant to Section 103 of the Comprehensive Environmental Response, Compensation, and Liability Act (CERCLA). This dataset also contains sites which are either proposed to or on the National Priorities List (NPL) and the sites which are in the screening and assessment phase for possible inclusion on the NPL.

Date of Government Version, 97/17/2018 Date Data Arrived at EDR, 08/09/2018 Date Made Active in Reports, 09/07/2018

Number of Days to Update: 29

Source: EPA

Telephone: 800-424-9346 Last EDR Contact: 10/04/2018

Next Scheduled EDR Contact: 10/29/2018 Data Release Frequency: Quarterly

#### Federal CERCLIS NFRAP site list

SEMS-ARCHIVE: Superfund Enterprise Management System Archive

SEMS-ARCHIVE (Superfund Enterprise Management System Archive) tracks sites that have no further interest under the Federal Superfund Program based on available information. The list was formerly known as the CERCLIS-NFRAP, renamed to SEMS ARCHIVE by the EPA in 2015. EPA may perform a minimal level of assessment work at a site while it is archived if site conditions change and/or new information becomes available. Archived sites have been removed and archived from the inventory of SEMS sites. Archived status indicates that, to the best of EPA's knowledge, assessment at a site has been completed and that EPA has determined no further steps will be taken to list the site on the National Priorities List (NPL), unless information indicates this decision was not appropriate or other considerations require a recommendation for listing at a later time. The decision does not necessarily mean that there is no hazard associated with a given site; it only means that, based upon available information, the location is not judged to be potential NPL site.

Date of Government Version: 07/17/2018 Date Data Arrived at EDR: 08/09/2018 Date Made Active in Reports: 09/07/2018

Number of Days to Update: 29

Source: EPA

Telephone: 800-424-9346 Last EDR Contact: 10/04/2018

Next Scheduled EDR Contact: 01/14/2019 Data Release Frequency: Quarterly

#### Federal RCRA CORRACTS facilities list

CORRACTS: Corrective Action Report

CORRACTS identifies hazardous waste handlers with RCRA corrective action activity

Date of Government Version: 03/01/2018 Date Data Arrived at EDR: 03/28/2018 Date Made Active in Reports: 06/22/2018

Number of Days to Update: 86

Source: EPA

Telephone: 800-424-9346 Last EDR Contact: 09/19/2018 Next Scheduled EDR Conta 01/0 Data Release Frequer cy: Quar

#### Federal RCRA non-CORRACTS TSD facilities list

RCRA-TSDF: RCRA - Treatment, Storage and Disposal

stem, providing access to data supporting the Resource Conservation ous and Solid Waste Amendments (HSWA) of 1984. The database RCRAInfo is EPA's comprehensive information system, providing accompanies and accompanies are system, providing accompanies and accompanies are system. and Recovery Act (RCRA) of 1976 and the Hazard includes selective information on sites which get ansport, store, treat and/or dispose of hazardous waste y Act (RCRA). Transporters are individuals or entities that as defined by the Resource Conservation and Red move hazardous waste from the generator offs e to a facility that can recycle, treat, store, or dispose of the waste. TSDFs treat, store, or dispose of the waste

Date of Government Version: 03/01/201 Date Data Arrived at EDR: 03/28/2 Date Made Active in Reports: 06/22/2 Number of Days to Update:

Source: Environmental Protection Agency

Telephone: (415) 495-8895 Last EDR Contact: 09/19/2018

Next Scheduled EDR Contact: 01/07/2019 Data Release Frequency: Quarterly

### Federal RCRA generators list

RCRA-LQG: RCRA - Large Quantity Generators

RCRAInfo is EPA's comprehensive information system, providing access to data supporting the Resource Conservation and Recovery Act (RCRA) of 1976 and the Hazardous and Solid Waste Amendments (HSWA) of 1984. The database includes selective information on sites which generate, transport, store, treat and/or dispose of hazardous waste as defined by the Resource Conservation and Recovery Act (RCRA). Large quantity generators (LQGs) generate over 1,000 kilograms (kg) of hazardous waste, or over 1 kg of acutely hazardous waste per month.

Date of Government Version: 03/01/2018 Date Data Arrived at EDR: 03/28/2018 Date Made Active in Reports: 06/22/2018

Number of Days to Update: 86

Source: Environmental Protection Agency Telephone: (415) 495-8895

Last EDR Contact: 09/19/2018

Next Scheduled EDR Contact: 01/07/2019 Data Release Frequency: Quarterly

#### RCRA-SQG: RCRA - Small Quantity Generators

RCRAInfo is EPA's comprehensive information system, providing access to data supporting the Resource Conservation and Recovery Act (RCRA) of 1976 and the Hazardous and Solid Waste Amendments (HSWA) of 1984. The database includes selective information on sites which generate, transport, store, treat and/or dispose of hazardous waste as defined by the Resource Conservation and Recovery Act (RCRA). Small quantity generators (SQGs) generate between 100 kg and 1,000 kg of hazardous waste per month.

Date of Government Version: 03/01/2018 Date Data Arrived at EDR: 03/28/2018 Date Made Active in Reports: 06/22/2018

Number of Days to Update: 86

Source: Environmental Protection Agency

Telephone: (415) 495-8895 Last EDR Contact: 09/19/2018

Next Scheduled EDR Contact: 01/07/2019
Data Release Frequency: Quarterly

#### RCRA-CESQG: RCRA - Conditionally Exempt Small Quantity Generators

RCRAInfo is EPA's comprehensive information system, providing access to data supporting the Resource Conservation and Recovery Act (RCRA) of 1976 and the Hazardous and Solid Waste Amendments (HSWA) of 1984. The database includes selective information on sites which generate, transport, store, treat and/or dispose of hazardous waste as defined by the Resource Conservation and Recovery Act (RCRA). Conditionally exempt small quantity generators (CESQGs) generate less than 100 kg of hazardous waste, or less than 1 kg of acutely hazardous waste per month.

Date of Government Version: 03/01/2018 Date Data Arrived at EDR: 03/28/2018 Date Made Active in Reports: 06/22/2018

Number of Days to Update: 86

Source: Environmental Protection Agency

Telephone: (415) 495-8895 Last EDR Contact: 09/19/201

Next Scheduled EDR Contact. 01/07/2019
Data Release Frequency: Quarterly

#### Federal institutional controls / engineering controls registries

#### LUCIS: Land Use Control Information System

LUCIS contains records of land use control information pertaining to the former Navy Base Realignment and Closure properties.

Date of Government Version: 05/14/2018 Date Data Arrived at EDR: 05/18/2018 Date Made Active in Reports: 07/20/2018

Number of Days to Update: 63

Source: Department of the Navy Telephone: 843-820-7326 Last E. R. Contact: 07/16/2018

Next Scheduled EDR Contact: 11/26/2018

Data Release Frequency: Varies

### US ENG CONTROLS: Engineering Controls Sites List

A listing of sites with engineering controls in place. Engineering controls include various forms of caps, building foundations, liners, and treatment methods to create pathway elimination for regulated substances to enter environmental media or effect human health.

Date of Government Version: 07/31/2019 Date Data Arrived at EDR: 06/28/2018 Date Made Active in Reports: 06/14/2018

Number of Days to Update 17

Source: Environmental Protection Agency

Telephone: 703-603-0695 Last EDR Contact: 08/28/2018

Next Scheduled EDR Contact: 12/10/2018 Data Release Frequency: Varies

#### US INST CONTROL: Sites with Institutional Controls

A listing of sites with institutional controls in place. Institutional controls include administrative measures, such as groundwater use restrictions, construction restrictions, property use restrictions, and post remediation care requirements intended to prevent exposure to contaminants remaining on site. Deed restrictions are generally required as part of the institutional controls.

Date of Government Version: 07/31/2018 Date Data Arrived at EDR: 08/28/2018 Date Made Active in Reports: 09/14/2018

Number of Days to Update: 17

Source: Environmental Protection Agency

Telephone: 703-603-0695 Last EDR Contact: 08/28/2018

Next Scheduled EDR Contact: 12/10/2018

Data Release Frequency: Varies

#### Federal ERNS list

ERNS: Emergency Response Notification System

Emergency Response Notification System. ERNS records and stores information on reported releases of oil and hazardous substances.

Date of Government Version: 06/18/2018 Date Data Arrived at EDR: 06/27/2018 Date Made Active in Reports: 09/14/2018

Number of Days to Update: 79

Source: National Response Center, United States Coast Guard

Telephone: 202-267-2180 Last EDR Contact: 09/25/2018

Next Scheduled EDR Contact: 01/07/2019 Data Release Frequency: Quarterly

#### State- and tribal - equivalent NPL

RESPONSE: State Response Sites

Identifies confirmed release sites where DTSC is involved in remediation, either in a lead or oversight capacity. These confirmed release sites are generally high-priority and high potential risk.

Date of Government Version: 07/30/2018 Date Data Arrived at EDR: 07/31/2018 Date Made Active in Reports: 09/07/2018

Number of Days to Update: 38

Source: Department of Toxic Substances Control

Telephone: 916-323-3400 Last EDR Contact: 07/31/2018

Next Scheduled EDR Contact: 11/12 Data Release Frequency: Qua

#### State- and tribal - equivalent CERCLIS

**ENVIROSTOR:** EnviroStor Database

The Department of Toxic Substances Control's (DTSC's) Site Mitiga and Brownfields Reuse Program's (SMBRP's) EnviroStor database identifes sites that have known contamination of sites for which there may be reasons to investigate further. The database includes the following site types: Federal Superfund sites (National Priorities List (NPL)); State Response, including Military Facilities and State Superfund; Voluntary Cleanup; and School sites. EnviroStor Sites, and provides additional site information, provides similar information to the information that was available in C including, but not limited to, identification of former y-contaminated properties that have been released for reuse, properties where environmental deed res ctions have been recorded to prevent inappropriate land uses. and risk characterization information that is sess potential impacts to public health and the environment sed to at contaminated sites.

Date of Government Version: 07/30/201 Date Data Arrived at EDR: 07/31/2018 Date Made Active in Reports: 09/07

Number of Days to Update: 38

Department of Toxic Substances Control Source:

elephone: 916-323-3400 Last EDR Contact: 07/31/2018

Next Scheduled EDR Contact: 11/12/2018 Data Release Frequency: Quarterly

#### State and tribal landfill and/or solid waste disposal site lists

SWF/LF (SWIS): Solid Waste Information System

Active, Closed and Inactive and fills. SWF/LF records typically contain an inventory of solid waste disposal facilities or landfills. These may be active or i nactive facilities or open dumps that failed to meet RCRA Section 4004 criteria for solid waste landfills or disposal sites.

Date of Government Version: 08/08/2018 Date Data Arrived at EDR: 08/10/2018 Date Made Active in Reports: 08/24/2018

Number of Days to Update: 14

Source: Department of Resources Recycling and Recovery

Telephone: 916-341-6320 Last EDR Contact: 08/10/2018

Next Scheduled EDR Contact: 11/26/2018 Data Release Frequency: Quarterly

### State and tribal leaking storage tank lists

LUST REG 1: Active Toxic Site Investigation

Del Norte, Humboldt, Lake, Mendocino, Modoc, Siskiyou, Sonoma, Trinity counties. For more current information, please refer to the State Water Resources Control Board's LUST database.

Date of Government Version: 02/01/2001 Date Data Arrived at EDR: 02/28/2001 Date Made Active in Reports: 03/29/2001

Number of Days to Update: 29

Source: California Regional Water Quality Control Board North Coast (1)

Telephone: 707-570-3769 Last EDR Contact: 08/01/2011

Next Scheduled EDR Contact: 11/14/2011 Data Release Frequency: No Update Planned

LUST REG 7: Leaking Underground Storage Tank Case Listing

Leaking Underground Storage Tank locations. Imperial, Riverside, San Diego, Santa Barbara counties.

Date of Government Version: 02/26/2004 Date Data Arrived at EDR: 02/26/2004 Date Made Active in Reports: 03/24/2004

Number of Days to Update: 27

Source: California Regional Water Quality Control Board Colorado River Basin Region (7) Telephone: 760-776-8943

Last EDR Contact: 08/01/2011 Next Scheduled EDR Contact: 11/14/2011

Next Scheduled EDR Contact: 11/14/2011
Data Release Frequency: No Update Planned

LUST: Leaking Underground Fuel Tank Report (GEOTRACKER)

Leaking Underground Storage Tank (LUST) Sites included in GeoTracker. GeoTracker is the Vater Boards data management system for sites that impact, or have the potential to impact, water quality in California, with emphasis on groundwater.

Date of Government Version: 09/10/2018 Date Data Arrived at EDR: 09/12/2018 Date Made Active in Reports: 10/08/2018

Number of Days to Update: 26

Source: State Water Resources Control Board

Telephone: see region list Last EDR Contact: 09/12/2018 Next Scheduled EDR Contact: 12/24/2018 Data Release Frequency: Quarterly

LUST REG 9: Leaking Underground Storage Tank Report

Orange, Riverside, San Diego counties. For more current information, please refer to the State Water Resources

Control Board's LUST database.

Date of Government Version: 03/01/2001 Date Data Arrived at EDR: 04/23/2001 Date Made Active in Reports: 05/21/2001

Number of Days to Update: 28

Source: California Regional Water Quality Control Board San Diego Region (9)

Telephone: 858-637-5595 Last EDR Contact: 09/26/2011

Next Scheduled EDR Contact: 01/09/2012
Data Release Frequency: No Update Planned

LUST REG 6V: Leaking Underground Storage Tank Case Listing

Leaking Underground Storage Tank locations, Inyo, Kern, Los Angeles, Mono, San Bernardino counties.

Date of Government Version 06/07/2005 Date Data Arrived at EDR 06/07/2005 Date Made Active in Reports 06/29/2005

Number of Days to Update: 22

Source: California Regional Water Quality Control Board Victorville Branch Office (6)

Telephone: 760-241-7365 Last EDR Contact: 09/12/2011

Next Scheduled EDR Contact: 12/26/2011 Data Release Frequency: No Update Planned

LUST REG 6L: Leaking Underground Storage Tank Case Listing

For more current information, please refer to the State Water Resources Control Board's LUST database.

Date of Government Version: 09/09/2003 Date Data Arrived at EDR: 09/10/2003 Date Made Active in Reports: 10/07/2003

Number of Days to Update: 27

Source: California Regional Water Quality Control Board Lahontan Region (6)

Telephone: 530-542-5572 Last EDR Contact: 09/12/2011

Next Scheduled EDR Contact: 12/26/2011 Data Release Frequency: No Update Planned

LUST REG 5: Leaking Underground Storage Tank Database

Leaking Underground Storage Tank locations. Alameda, Alpine, Amador, Butte, Colusa, Contra Costa, Calveras, El Dorado, Fresno, Glenn, Kern, Kings, Lake, Lassen, Madera, Mariposa, Merced, Modoc, Napa, Nevada, Placer, Plumas, Sacramento, San Joaquin, Shasta, Solano, Stanislaus, Sutter, Tehama, Tulare, Tuolumne, Yolo, Yuba counties.

Date of Government Version: 07/01/2008 Date Data Arrived at EDR: 07/22/2008 Date Made Active in Reports: 07/31/2008

Number of Days to Update: 9

Source: California Regional Water Quality Control Board Central Valley Region (5)

Telephone: 916-464-4834 Last EDR Contact: 07/01/2011

Next Scheduled EDR Contact: 10/17/2011 Data Release Frequency: No Update Planned

LUST REG 2: Fuel Leak List

Leaking Underground Storage Tank locations. Alameda, Contra Costa, Marin, Napa, San Francisco, San Mateo, Santa Clara, Solano, Sonoma counties.

Date of Government Version: 09/30/2004 Date Data Arrived at EDR: 10/20/2004 Date Made Active in Reports: 11/19/2004

Number of Days to Update: 30

Source: California Regional Water Quality Control Board San Francisco Bay Region (2)

Telephone: 510-622-2433 Last EDR Contact: 09/19/2011

Next Scheduled EDR Contact: 01/02/2012 Data Release Frequency: Quarterly

LUST REG 3: Leaking Underground Storage Tank Database

Leaking Underground Storage Tank locations. Monterey, San Benito, San Luis Obispo, Santa Barbara, Santa Cruz counties.

Date of Government Version: 05/19/2003 Date Data Arrived at EDR: 05/19/2003 Date Made Active in Reports: 06/02/2003

Number of Days to Update: 14

Source: California Regional Water Quality Control Board Central Coast Region (3)

Telephone: 805-542-4786 Last EDR Contact: 07/18/2011 Next Scheduled EDR Contact 10/31/2011 Data Release Frequency: No Update Planned

LUST REG 4: Underground Storage Tank Leak List

Los Angeles, Ventura counties. For more current information, please refer to the State Water Resources Control Board's LUST database.

Date of Government Version: 09/07/2004 Date Data Arrived at EDR: 09/07/2004 Date Made Active in Reports: 10/12/2004

Number of Days to Update: 35

Source: California Regional Water Quality Control Board Los Angeles Region (4)

Telephone: 213-576-6710 Last EDR Contact: 09/06/2011

Next Scheduled EDR Contact: 12/19/2011
Data Release Frequency: No Update Planned

LUST REG 8: Leaking Underground Storage Tanks

California Regional Water Quality Control Board's Ana Region (8). For more current information, please refer to the State Water Resources Control Board's LUST database.

Date of Government Version: 02/14/2005 Date Data Arrived at EDR: 02/15/2005 Date Made Active in Reports 03/28/2005

Number of Days to Update: 41

Source: California Regional Water Quality Control Board Santa Ana Region (8)

Telephone: 909-782-4496 Last EDR Contact: 08/15/2011

Next Scheduled EDR Contact: 11/28/2011 Data Release Frequency: Varies

INDIAN LUST R10: Leaking Underground Storage Tanks on Indian Land LUSTs on Indian land in Alaska, Jdaho, Oregon and Washington.

Date of Government Version: 04/12/2018 Date Data Arrived at EDR: 05/18/2018 Date Made Active in Reports: 07/20/2018

Number of Days to Update: 63

Source: EPA Region 10 Telephone: 206-553-2857 Last EDR Contact: 07/27/2018

Next Scheduled EDR Contact: 11/05/2018 Data Release Frequency: Varies

INDIAN LUST R9: Leaking Underground Storage Tanks on Indian Land LUSTs on Indian land in Arizona, California, New Mexico and Nevada

Date of Government Version: 04/10/2018 Date Data Arrived at EDR: 05/18/2018 Date Made Active in Reports: 07/20/2018

Number of Days to Update: 63

Source: Environmental Protection Agency Telephone: 415-972-3372

Last EDR Contact: 07/27/2018 Next Scheduled EDR Contact: 11/05/2018

Data Release Frequency: Varies

INDIAN LUST R8: Leaking Underground Storage Tanks on Indian Land

LUSTs on Indian land in Colorado, Montana, North Dakota, South Dakota, Utah and Wyoming.

Date of Government Version: 04/25/2018 Date Data Arrived at EDR: 05/18/2018 Date Made Active in Reports: 07/20/2018

Number of Days to Update: 63

Source: EPA Region 8 Telephone: 303-312-6271 Last EDR Contact: 07/27/2018

Next Scheduled EDR Contact: 11/05/2018 Data Release Frequency: Varies

INDIAN LUST R7: Leaking Underground Storage Tanks on Indian Land

LUSTs on Indian land in Iowa, Kansas, and Nebraska

Date of Government Version: 04/24/2018 Date Data Arrived at EDR: 05/18/2018 Date Made Active in Reports: 07/20/2018

Number of Days to Update: 63

Source: EPA Region 7 Telephone: 913-551-7003 Last EDR Contact: 07/27/2018

Next Scheduled EDR Contact: 11/05/2018 Data Release Frequency: Varies

INDIAN LUST R6: Leaking Underground Storage Tanks on Indian Land LUSTs on Indian land in New Mexico and Oklahoma.

Date of Government Version: 04/01/2018 Date Data Arrived at EDR: 05/18/2018 Date Made Active in Reports: 07/20/2018

Number of Days to Update: 63

Source: EPA Region 6 Telephone: 214-665-6597 Last EDR Contact: 07/27/2018

Next Scheduled EDR Contact 11/05/2018
Data Release Frequency: Varies

INDIAN LUST R4: Leaking Underground Storage Tanks on Indian Land LUSTs on Indian land in Florida, Mississippi and North Carolina

Date of Government Version: 05/08/2018 Date Data Arrived at EDR: 05/18/2018 Date Made Active in Reports: 07/20/2018 Number of Days to Update: 63 Source: EPA Region 4
Telephone: 404-562-8677
Last EDR Contact: 07/21/2018

Next Scheduled EDR Contact: 11/05/2018
Data Release Frequency: Varies

INDIAN LUST R1: Leaking Underground Storage Tanks on Indian Land
A listing of leaking underground storage tank locations on Indian Land.

Date of Government Version: 04/18/2010 Date Data Arrived at EDR: 05/18/2018 Date Made Active in Reports: 07/20/201

Number of Days to Update:

Source: EPA Region 1
Telephone: 617-918-1313
Last EDR Contact: 07/27/2018

Next Scheduled EDR Contact: 11/05/2018 Data Release Frequency: Varies

INDIAN LUST R5: Leaking Underground Storage Tanks on Indian Land

Leaking underground storage tanks located on Indian Land in Michigan, Minnesota and Wisconsin.

Date of Government Version: 04/12/2018 Date Data Arrived at EDR: 05/18/2018 Date Made Active in Reports: 07/20/2018

Number of Days to Update: 63

Source: EPA, Region 5 Telephone: 312-886-7439 Last EDR Contact: 07/27/2018

Next Scheduled EDR Contact: 11/05/2018 Data Release Frequency: Varies

CPS-SLIC: Statewide SLIC Cases (GEOTRACKER)

Cleanup Program Sites (CPS; also known as Site Cleanups [SC] and formerly known as Spills, Leaks, Investigations, and Cleanups [SLIC] sites) included in GeoTracker. GeoTracker is the Water Boards data management system for sites that impact, or have the potential to impact, water quality in California, with emphasis on groundwater.

Date of Government Version: 06/11/2018 Date Data Arrived at EDR: 06/13/2018 Date Made Active in Reports: 07/17/2018

Number of Days to Update: 34

Source: State Water Resources Control Board Telephone: 866-480-1028

Last EDR Contact: 12/12/2018

Next Scheduled EDR Contact: 12/24/2018

Data Release Frequency: Varies

SLIC REG 1: Active Toxic Site Investigations

The SLIC (Spills, Leaks, Investigations and Cleanup) program is designed to protect and restore water quality

from spills, leaks, and similar discharges.

Date of Government Version: 04/03/2003 Date Data Arrived at EDR: 04/07/2003 Date Made Active in Reports: 04/25/2003

Number of Days to Update: 18

Source: California Regional Water Quality Control Board, North Coast Region (1)

Telephone: 707-576-2220 Last EDR Contact: 08/01/2011

Next Scheduled EDR Contact: 11/14/2011 Data Release Frequency: No Update Planned

SLIC REG 2: Spills, Leaks, Investigation & Cleanup Cost Recovery Listing

The SLIC (Spills, Leaks, Investigations and Cleanup) program is designed to protect and restore water quality

from spills, leaks, and similar discharges.

Date of Government Version: 09/30/2004 Date Data Arrived at EDR: 10/20/2004 Date Made Active in Reports: 11/19/2004

Number of Days to Update: 30

Source: Regional Water Quality Control Board San Francisco Bay Region (2)

Telephone: 510-286-0457 Last EDR Contact: 09/19/2011

Next Scheduled EDR Contact: 01/02/2012 Data Release Frequency: Quarterly

SLIC REG 3: Spills, Leaks, Investigation & Cleanup Cost Recovery Listing

The SLIC (Spills, Leaks, Investigations and Cleanup) program is designed to protect and restore water quality

from spills, leaks, and similar discharges.

Date of Government Version: 05/18/2006 Date Data Arrived at EDR: 05/18/2006 Date Made Active in Reports: 06/15/2006

Number of Days to Update: 28

Source: California Regional Water Quality Control Board Central Coast Region (3)

Telephone: 805-549-3147 Last EDR Contact: 07/18/201

Next Scheduled EDR Contact: 10/31/2011
Data Release Frequency Semi-Annually

SLIC REG 4: Spills, Leaks, Investigation & Cleanup Cost Recovery Listing

The SLIC (Spills, Leaks, Investigations and Cleanup) program is designed to protect and restore water quality

from spills, leaks, and similar discharges.

Date of Government Version: 11/17/2004 Date Data Arrived at EDR: 11/18/2004 Date Made Active in Reports: 01/04/2005

Number of Days to Update: 47

Source: Region Water Quality Control Board Los Angeles Region (4)

Last EDR Contact: 07/01/2011

Next Scheduled EDR Contact: 10/17/2011

Data Release Frequency: Varies

SLIC REG 5: Spills, Leaks, Investigation & Cleanup Cost Recovery Listing

The SLIC (Spills, Leaks, Investigations and Cleanup) program is designed to protect and restore water quality

from spills, leaks, and similar discharges.

Date of Government Version 04/01/2005 Date Data Arrived at EDR: 04/05/2005 Date Made Active in Reports: 04/21/2005

Number of Days to Update:

Source: Regional Water Quality Control Board Central Valley Region (5)

Telephone: 916-464-3291 Last EDR Contact: 09/12/2011

Next Scheduled EDR Contact: 12/26/2011 Data Release Frequency: Semi-Annually

SLIC REG 6V: Spills, Leaks, Investigation & Cleanup Cost Recovery Listing

The SLIC (Spills, Leaks, Investigations and Cleanup) program is designed to protect and restore water quality

from spills, leaks, and similar discharges.

Date of Government Version: 05/24/2005 Date Data Arrived at EDR: 05/25/2005 Date Made Active in Reports: 06/16/2005

Number of Days to Update: 22

Source: Regional Water Quality Control Board, Victorville Branch

Telephone: 619-241-6583 Last EDR Contact: 08/15/2011

Next Scheduled EDR Contact: 11/28/2011 Data Release Frequency: Semi-Annually

SLIC REG 6L: SLIC Sites

The SLIC (Spills, Leaks, Investigations and Cleanup) program is designed to protect and restore water quality

from spills, leaks, and similar discharges.

Date of Government Version: 09/07/2004 Date Data Arrived at EDR: 09/07/2004 Date Made Active in Reports: 10/12/2004

Number of Days to Update: 35

Source: California Regional Water Quality Control Board, Lahontan Region

Telephone: 530-542-5574 Last EDR Contact: 08/15/2011

Next Scheduled EDR Contact: 11/28/2011 Data Release Frequency: No Update Planned

SLIC REG 7: SLIC List

The SLIC (Spills, Leaks, Investigations and Cleanup) program is designed to protect and restore water quality

from spills, leaks, and similar discharges.

Date of Government Version: 11/24/2004 Date Data Arrived at EDR: 11/29/2004 Date Made Active in Reports: 01/04/2005

Number of Days to Update: 36

Source: California Regional Quality Control Board, Colorado River Basin Region

Telephone: 760-346-7491 Last EDR Contact: 08/01/2011

Next Scheduled EDR Contact: 11/14/2011 Data Release Frequency: No Update Planned

SLIC REG 8: Spills, Leaks, Investigation & Cleanup Cost Recovery Listing

The SLIC (Spills, Leaks, Investigations and Cleanup) program is designed to protect and restore water quality

from spills, leaks, and similar discharges.

Date of Government Version: 04/03/2008 Date Data Arrived at EDR: 04/03/2008 Date Made Active in Reports: 04/14/2008

Number of Days to Update: 11

Source: California Region Water Quality Control Board Santa Ana Region (8)

Telephone: 951-782-3298 Last EDR Contact: 09/12/201

Next Scheduled EDR Contact: 12/26/2011 Data Release Frequency: Semi-Annually

SLIC REG 9: Spills, Leaks, Investigation & Cleanup Cost Recovery Listing

The SLIC (Spills, Leaks, Investigations and Cleanup) program is designed to protect and restore water quality

from spills, leaks, and similar discharges.

Date of Government Version: 09/10/2007 Date Data Arrived at EDR: 09/11/2007 Date Made Active in Reports: 09/28/2007

Number of Days to Update: 17

Source: California Regional Water Quality Control Board San Diego Region (9)

Telephone: 858-467-2980 Last EDR Contact: 08/08/2011

Vext Scheduled EDR Contact: 11/21/2011
Data Release Frequency: Annually

#### State and tribal registered storage tank lists

FEMA UST: Underground Storage Tank Listing

A listing of all FEMA owned underground storage tanks.

Date of Government Version: 05/15/2017 Date Data Arrived at EDR: 05/30/2017 Date Made Active in Reports 10/13/2017

Number of Days to Update: 136

Source: FEMA

Telephone: 202-646-5797 Last EDR Contact: 07/11/2018

Next Scheduled EDR Contact: 10/22/2018 Data Release Frequency: Varies

MILITARY UST SITES: Military UST Sites (GEOTRACKER)

Military ust sites

Date of Government Version: 06/11/2018 Date Data Arrived at EDR: 06/13/2018 Date Made Active in Reports: 07/18/2018

Number of Days to Update: 35

Source: State Water Resources Control Board

Telephone: 866-480-1028 Last EDR Contact: 12/12/2018

Next Scheduled EDR Contact: 12/24/2018

Data Release Frequency: Varies

UST: Active UST Facilities

Active UST facilities gathered from the local regulatory agencies

Date of Government Version: 09/10/2018 Date Data Arrived at EDR: 09/12/2018 Date Made Active in Reports: 10/03/2018

Number of Days to Update: 21

Source: SWRCB Telephone: 916-341-5851 Last EDR Contact: 09/12/2018

Next Scheduled EDR Contact: 12/24/2018 Data Release Frequency: Semi-Annually

UST CLOSURE: Proposed Closure of Underground Storage Tank (UST) Cases

UST cases that are being considered for closure by either the State Water Resources Control Board or the Executive Director have been posted for a 60-day public comment period. UST Case Closures being proposed for consideration by the State Water Resources Control Board. These are primarily UST cases that meet closure criteria under the decisional framework in State Water Board Resolution No. 92-49 and other Board orders. UST Case Closures proposed for consideration by the Executive Director pursuant to State Water Board Resolution No. 2012-0061. These are cases that meet the criteria of the Low-Threat UST Case Closure Policy. UST Case Closure Review Denials and Approved Orders.

Date of Government Version: 09/10/2018 Date Data Arrived at EDR: 09/12/2018 Date Made Active in Reports: 10/03/2018

Number of Days to Update: 21

Source: State Water Resources Control Board

Telephone: 916-327-7844 Last EDR Contact: 09/12/2018 Next Scheduled EDR Contact: 12/24/2018 Data Release Frequency: Varies

AST: Aboveground Petroleum Storage Tank Facilities

A listing of aboveground storage tank petroleum storage tank location

Date of Government Version: 07/06/2016 Date Data Arrived at EDR: 07/12/2016 Date Made Active in Reports: 09/19/2016

Number of Days to Update: 69

Source: California Environmental Protection Agency

Telephone: 916-327 5092 Last EDR Contact: 09/17/2018

Next Scheduled EDR Contact: 12/31/2018
Data Release Frequency: Quarterly

INDIAN UST R10: Underground Storage Tanks on Indian Land

The Indian Underground Storage Tank (UST) database provides information about underground storage tanks on Indian land in EPA Region 10 (Alaska, Idaho, Oregon, Washington, and Tribal Nations).

Date of Government Version: 04/12/2018 Date Data Arrived at EDR: 05/18/2018 Date Made Active in Reports: 07/20/2018

Number of Days to Update: 63

Source: EPA Region 10 Telephone: 206-553-2857 Last EDR Contact: 07/27/2018

Next Scheduled EDR Contact: 11/05/2018

Data Release Frequency: Varies

INDIAN UST R9: Underground Storage Tanks on Indian Land

The Indian Underground Storage Tank (UST) database provides information about underground storage tanks on Indian land in EPA Region 9 (Arizona, California, Hawaii, Nevada, the Pacific Islands, and Tribal Nations).

Date of Government Version 14/10/2018 Date Data Arrived at EDR: 05/18/2018 Date Made Active in Reports: 07/20/2018

Number of Days to Update: 63

Source: EPA Region 9 Telephone: 415-972-3368 Last EDR Contact: 07/27/2018

Next Scheduled EDR Contact: 11/05/2018

Data Release Frequency: Varies

INDIAN UST R8: Underground Storage Tanks on Indian Land

The Indian Underground Storage Tank (UST) database provides information about underground storage tanks on Indian land in EPA Region 8 (Colorado, Montana, North Dakota, South Dakota, Utah, Wyoming and 27 Tribal Nations).

Date of Government Version: 04/25/2018 Date Data Arrived at EDR: 05/18/2018 Date Made Active in Reports: 07/20/2018

Number of Days to Update: 63

Source: EPA Region 8 Telephone: 303-312-6137 Last EDR Contact: 07/27/2018

Next Scheduled EDR Contact: 11/05/2018 Data Release Frequency: Varies

#### INDIAN UST R1: Underground Storage Tanks on Indian Land

The Indian Underground Storage Tank (UST) database provides information about underground storage tanks on Indian land in EPA Region 1 (Connecticut, Maine, Massachusetts, New Hampshire, Rhode Island, Vermont and ten Tribal Nations).

Date of Government Version: 04/13/2018 Date Data Arrived at EDR: 05/18/2018 Date Made Active in Reports: 07/20/2018

Number of Days to Update: 63

Source: EPA, Region 1 Telephone: 617-918-1313 Last EDR Contact: 07/27/2018

Next Scheduled EDR Contact: 11/05/2018 Data Release Frequency: Varies

#### INDIAN UST R7: Underground Storage Tanks on Indian Land

The Indian Underground Storage Tank (UST) database provides information about underground storage tanks on Indian land in EPA Region 7 (Iowa, Kansas, Missouri, Nebraska, and 9 Tribal Nations).

Date of Government Version: 04/24/2018 Date Data Arrived at EDR: 05/18/2018 Date Made Active in Reports: 07/20/2018

Number of Days to Update: 63

Source: EPA Region 7 Telephone: 913-551-7003 Last EDR Contact: 07/27/2018

Next Scheduled EDR Contact: 11/05/2018
Data Release Frequency: Varies

#### INDIAN UST R6: Underground Storage Tanks on Indian Land

The Indian Underground Storage Tank (UST) database provides information about underground storage tanks on Indian land in EPA Region 6 (Louisiana, Arkansas, Oklahoma, New Mexico, Texas and 65 Tribes).

Date of Government Version: 04/01/2018 Date Data Arrived at EDR: 05/18/2018 Date Made Active in Reports: 07/20/2018

Number of Days to Update: 63

Source: EPA Region 6 Telephone: 214-665-7591 Last EDR Contact: 07/27/2018

Next Scheduled EDR Contact: 1 /05/2018 Data Release Frequency: Varies

#### INDIAN UST R5: Underground Storage Tanks on Indian Land

The Indian Underground Storage Tank (UST) database provides information about underground storage tanks on Indian land in EPA Region 5 (Michigan, Minnesota and Wisconsin and Tribal Nations).

Date of Government Version: 04/12/2018 Date Data Arrived at EDR: 05/18/2018 Date Made Active in Reports: 07/20/2018

Number of Days to Update: 63

Source: EPA Region 5 Telephone: 312-886-6136 Last EDR Contact: 07/27/2018

Next Scheduled EDR Contact: 11/05/2018

Data Release Frequency: Varies

### INDIAN UST R4: Underground Storage Tanks on Indian Land

The Indian Underground Storage Tank (UST) database provides information about underground storage tanks on Indian land in EPA Region 4 (Alabama, Florida Georgia, Kentucky, Mississippi, North Carolina, South Carolina, Tennessee and Tribal Nations)

Date of Government Version: 05/08/2018
Date Data Arrived at EDR: 05/08/2018
Date Made Active in Reports: 07/20/2018

Number of Days to Update: 63

Source: EPA Region 4 Telephone: 404-562-9424 Last EDR Contact: 07/27/2018

Next Scheduled EDR Contact: 11/05/2018 Data Release Frequency: Varies

#### State and tribal voluntary cleanup sites

### VCP: Voluntary Cleanup Program Properties

Contains low threat level properties with either confirmed or unconfirmed releases and the project proponents have request that DTSC oversee investigation and/or cleanup activities and have agreed to provide coverage for DTSC's costs.

Date of Government Version: 07/30/2018 Date Data Arrived at EDR: 07/31/2018 Date Made Active in Reports: 09/07/2018

Number of Days to Update: 38

Source: Department of Toxic Substances Control

Telephone: 916-323-3400 Last EDR Contact: 07/31/2018

Next Scheduled EDR Contact: 11/12/2018 Data Release Frequency: Quarterly

INDIAN VCP R1: Voluntary Cleanup Priority Listing

A listing of voluntary cleanup priority sites located on Indian Land located in Region 1.

Date of Government Version: 07/27/2015 Date Data Arrived at EDR: 09/29/2015 Date Made Active in Reports: 02/18/2016

Number of Days to Update: 142

Source: EPA, Region 1 Telephone: 617-918-1102 Last EDR Contact: 09/24/2018

Next Scheduled EDR Contact: 01/07/2019 Data Release Frequency: Varies

INDIAN VCP R7: Voluntary Cleanup Priority Lisitng

A listing of voluntary cleanup priority sites located on Indian Land located in Region 7.

Date of Government Version: 03/20/2008 Date Data Arrived at EDR: 04/22/2008 Date Made Active in Reports: 05/19/2008

Number of Days to Update: 27

Source: EPA, Region 7 Telephone: 913-551-7365 Last EDR Contact: 04/20/2009 Next Scheduled EDR Contact: 07/20/20

Data Release Frequency: Varies

#### State and tribal Brownfields sites

BROWNFIELDS: Considered Brownfieds Sites Listing

A listing of sites the SWRCB considers to be Brownfields since these are sites have come to them through the MOA Process.

Date of Government Version: 06/25/2018 Date Data Arrived at EDR: 06/27/2018 Date Made Active in Reports: 08/06/2018

Number of Days to Update: 40

Source: State Water Resources Control Board

Telephone: 916-323-7905 Last EDR Contact: 09/25/2018

Next Scheduled EDR Contact: 01/07/2019
Data Release Frequency: Quarterly

### ADDITIONAL ENVIRONMENTAL RECORDS

#### Local Brownfield lists

US BROWNFIELDS: A Listing of Brownfields Site

Brownfields are real property, the expansion, redevelopment, or reuse of which may be complicated by the presence or potential presence of a hazardous substance, pollutant, or contaminant. Cleaning up and reinvesting in these properties takes development pressures off of undeveloped, open land, and both improves and protects the environment. Assessment, Cleanup and Redevelopment Exchange System (ACRES) stores information reported by EPA Brownfields grant recipients on brownfields properties assessed or cleaned up with grant funding as well as information on Targeted Brownfields Assessments performed by EPA Regions. A listing of ACRES Brownfield sites is obtained from Cleanups in My Community. Cleanups in My Community provides information on Brownfields properties for which information is reported back to EPA, as well as areas served by Brownfields grant programs.

Date of Government Version: 06/18/2018 Date Data Arrived at EDR: 06/20/2018 Date Made Active in Reports: 09/14/2018

Number of Days to Update: 86

Source: Environmental Protection Agency

Telephone: 202-566-2777 Last EDR Contact: 09/18/2018

Next Scheduled EDR Contact: 12/31/2018 Data Release Frequency: Semi-Annually

### Local Lists of Landfill / Solid Waste Disposal Sites

WMUDS/SWAT: Waste Management Unit Database

Waste Management Unit Database System. WMUDS is used by the State Water Resources Control Board staff and the Regional Water Quality Control Boards for program tracking and inventory of waste management units. WMUDS is composed of the following databases: Facility Information, Scheduled Inspections Information, Waste Management Unit Information, SWAT Program Information, SWAT Report Summary Information, SWAT Report Summary Data, Chapter 15 (formerly Subchapter 15) Information, Chapter 15 Monitoring Parameters, TPCA Program Information, RCRA Program Information, Closure Information, and Interested Parties Information.

Date of Government Version: 04/01/2000 Date Data Arrived at EDR: 04/10/2000 Date Made Active in Reports: 05/10/2000

Number of Days to Update: 30

Source: State Water Resources Control Board

Telephone: 916-227-4448 Last EDR Contact: 07/24/2018

Next Scheduled EDR Contact: 11/12/2018
Data Release Frequency: No Update Planned

SWRCY: Recycler Database

A listing of recycling facilities in California.

Date of Government Version: 06/11/2018 Date Data Arrived at EDR: 06/13/2018 Date Made Active in Reports: 08/06/2018

Number of Days to Update: 54

Source: Department of Conservation

Telephone: 916-323-3836 Last EDR Contact: 09/12/2018

Next Scheduled EDR Contact: 12/24/2018
Data Release Frequency: Quarterly

HAULERS: Registered Waste Tire Haulers Listing A listing of registered waste tire haulers.

Date of Government Version: 05/29/2018 Date Data Arrived at EDR: 05/30/2018 Date Made Active in Reports: 07/17/2018

Number of Days to Update: 48

Source: Integrated Waste Management Board

Telephone: 916-341-6422 Last EDR Contact: 08/07/2018

Next Scheduled EDR Contact: 11/26/2018
Data Release Frequency: Varies

INDIAN ODI: Report on the Status of Open Dumps on Indian Lands

Location of open dumps on Indian land.

Date of Government Version: 12/31/1998 Date Data Arrived at EDR: 12/03/2007 Date Made Active in Reports: 01/24/2008

Number of Days to Update: 52

Source: Environmental Protection Agency

Telephone: 703-308-8245 Last EDR Contact: 07/30/2018

Next Scheduled EDR Contact: 11/12/2018
Data Release Frequency: Varies

DEBRIS REGION 9: Torres Martinez Reservation Illegal Dump Site Locations

A listing of illegal dump sites location on the Torres Martinez Indian Reservation located in eastern Riverside County and northern Imperial County, California.

Date of Government Version: 01/12/2009 Date Data Arrived at EDR: 05/07/2009

Date Made Active in Reports: 09/21/2009 Number of Days to Update: 137 Source: EPA, Region 9
Telephone: 415-947-4219
Last EDR Contact: 07/17/2018

Next Scheduled EDR Contact: 11/05/2018

Data Release Frequency: No Update Planned

ODI: Open Dump Inventory

An open dump is defined as a disposal facility that does not comply with one or more of the Part 257 or Part 258 Subtitle D Criteria.

Date of Government Version 36/30/1985 Date Data Arrived at EDR: 08/09/2004 Date Made Active in Reports: 09/17/2004

Number of Days to Update: 39

Source: Environmental Protection Agency

Telephone: 800-424-9346 Last EDR Contact: 06/09/2004 Next Scheduled EDR Contact: N/A

Data Release Frequency: No Update Planned

IHS OPEN DUMPS: Open Dumps on Indian Land

A listing of all open dumps located on Indian Land in the United States.

Date of Government Version: 04/01/2014 Date Data Arrived at EDR: 08/06/2014 Date Made Active in Reports: 01/29/2015

Number of Days to Update: 176

Source: Department of Health & Human Serivces, Indian Health Service

Telephone: 301-443-1452 Last EDR Contact: 08/03/2018

Next Scheduled EDR Contact: 11/12/2018

Data Release Frequency: Varies

#### Local Lists of Hazardous waste / Contaminated Sites

US HIST CDL: National Clandestine Laboratory Register

A listing of clandestine drug lab locations that have been removed from the DEAs National Clandestine Laboratory Register.

Date of Government Version: 05/18/2018 Date Data Arrived at EDR: 06/20/2018 Date Made Active in Reports: 09/14/2018

Number of Days to Update: 86

Source: Drug Enforcement Administration

Telephone: 202-307-1000 Last EDR Contact: 08/28/2018

Next Scheduled EDR Contact: 12/10/2018

Data Release Frequency: No Update Planned

#### HIST CAL-SITES: Calsites Database

The Calsites database contains potential or confirmed hazardous substance release properties. In 1996, California EPA reevaluated and significantly reduced the number of sites in the Calsites database. No longer updated by the state agency. It has been replaced by ENVIROSTOR.

Date of Government Version: 08/08/2005 Date Data Arrived at EDR: 08/03/2006 Date Made Active in Reports: 08/24/2006

Number of Days to Update: 21

Source: Department of Toxic Substance Control

Telephone: 916-323-3400 Last EDR Contact: 02/23/2009

Next Scheduled EDR Contact: 05/25/2009

Data Release Frequency: No Update Planned

#### SCH: School Property Evaluation Program

This category contains proposed and existing school sites that are being evaluated by DTSC for possible hazardous materials contamination. In some cases, these properties may be listed in the CalSites category depending on the level of threat to public health and safety or the environment they pose

Date of Government Version: 07/30/2018 Date Data Arrived at EDR: 07/31/2018 Date Made Active in Reports: 09/07/2018

Number of Days to Update: 38

Source: Department of Toxic Substances Control

Telephone: 916-323-3400 Last EDR Contact: 07/31/2018

Next Scheduled EDR Contact: 11/12/2018
Data Release Frequency: Quarterly

#### CDL: Clandestine Drug Labs

A listing of drug lab locations. Listing of a location in this database does not indicate that any illegal drug lab materials were or were not present there, and does not constitute a determination that the location either requires or does not require additional cleanup work.

Date of Government Version: 12/31/2017 Date Data Arrived at EDR: 06/12/2018 Date Made Active in Reports 08/06/2018

Number of Days to Update: 55

Source: Department of Toxic Substances Control

Telephone: 916-255-6504 Last EDR Contact: 10/05/2018

Next Scheduled EDR Contact: 01/21/2019 Data Release Frequency: Varies

#### TOXIC PITS: Toxic Pits Cleanup Act Sites

Toxic PITS Cleanup Act Sites DXIC PITS identifies sites suspected of containing hazardous substances where cleanup has not yet been completed.

Date of Government Version: 07/01/1995 Date Data Arrived at EDR: 08/30/1995 Date Made Active in Reports: 09/26/1995

Number of Days to Update: 27

Source: State Water Resources Control Board

Telephone: 916-227-4364 Last EDR Contact: 01/26/2009

Next Scheduled EDR Contact: 04/27/2009 Data Release Frequency: No Update Planned

#### US CDL: Clandestine Drug Labs

A listing of clandestine drug lab locations. The U.S. Department of Justice ("the Department") provides this web site as a public service. It contains addresses of some locations where law enforcement agencies reported they found chemicals or other items that indicated the presence of either clandestine drug laboratories or dumpsites. In most cases, the source of the entries is not the Department, and the Department has not verified the entry and does not guarantee its accuracy. Members of the public must verify the accuracy of all entries by, for example, contacting local law enforcement and local health departments.

Date of Government Version: 05/18/2018 Date Data Arrived at EDR: 06/20/2018 Date Made Active in Reports: 09/14/2018

Number of Days to Update: 86

Source: Drug Enforcement Administration

Telephone: 202-307-1000 Last EDR Contact: 08/28/2018

Next Scheduled EDR Contact: 12/10/2018 Data Release Frequency: Quarterly

CERS HAZ WASTE: CERS HAZ WASTE

List of sites in the California Environmental Protection Agency (CalEPA) Regulated Site Portal which fall under the Hazardous Chemical Management, Hazardous Waste Onsite Treatment, Household Hazardous Waste Collection, Hazardous Waste Generator, and RCRA LQ HW Generator programs.

Date of Government Version: 07/23/2018 Date Data Arrived at EDR: 07/25/2018 Date Made Active in Reports: 09/05/2018

Number of Days to Update: 42

Source: CalEPA Telephone: 916-323-2514 Last EDR Contact: 07/25/2018

Next Scheduled EDR Contact: 11/05/2018 Data Release Frequency: Quarterly

### Local Lists of Registered Storage Tanks

SWEEPS UST: SWEEPS UST Listing

Statewide Environmental Evaluation and Planning System. This underground storage tank listing was updated and maintained by a company contacted by the SWRCB in the early 1990's. The listing is no longer updated or maintained. The local agency is the contact for more information on a site on the SWEEPS list.

Date of Government Version: 06/01/1994

Date Of Government Version: 06/07/1994
Date Data Arrived at EDR: 07/07/2005
Date Made Active in Reports: 08/11/2005

Number of Days to Update: 35

Source: State Water Resources Control Board

Telephone: N/A

Last EDR Contact: 06/03/2005 Next Scheduled EDR Contact: N

Data Release Frequency: No Update Planned

UST MENDOCINO: Mendocino County UST Database

A listing of underground storage tank locations in Mendocino County

Date of Government Version: 03/28/2018 Date Data Arrived at EDR: 05/25/2018 Date Made Active in Reports: 07/10/2018

Number of Days to Update: 46

Source: Department of Public Health Telephone: 707-463-4466

Last EDR Contact: 08/24/2018
Next Scheduled EDR Contact: 12/10/2018

Data Release Frequency: Annually

HIST UST: Hazardous Substance Storage Container Database

The Hazardous Substance Storage Container Database is a historical listing of UST sites. Refer to local/county source for current data.

Date of Government Version: 10/15/1990 Date Data Arrived at EDR: 0/25/1991 Date Made Active in Reports: 02/12/1991

Number of Days to Update: 18

Source: State Water Resources Control Board

Telephone: 916-341-5851 Last EDR Contact: 07/26/2001 Next Scheduled EDR Contact: N/A

Data Release Frequency: No Update Planned

SAN FRANCISCO AST: Aboveground Storage Tank Site Listing

Aboveground storage tank sites

Date of Government Version: 04/19/2018 Date Data Arrived at EDR: 04/24/2018 Date Made Active in Reports: 05/04/2018

Number of Days to Update: 10

Source: San Francisco County Department of Public Health

Telephone: 415-252-3896 Last EDR Contact: 08/01/2018

Next Scheduled EDR Contact: 11/19/2018

Data Release Frequency: Varies

CA FID UST: Facility Inventory Database

The Facility Inventory Database (FID) contains a historical listing of active and inactive underground storage tank locations from the State Water Resource Control Board. Refer to local/county source for current data.

Date of Government Version: 10/31/1994 Date Data Arrived at EDR: 09/05/1995 Date Made Active in Reports: 09/29/1995

Number of Days to Update: 24

Source: California Environmental Protection Agency

Telephone: 916-341-5851 Last EDR Contact: 12/28/1998 Next Scheduled EDR Contact: N/A

Data Release Frequency: No Update Planned

CERS TANKS: California Environmental Reporting System (CERS) Tanks

List of sites in the California Environmental Protection Agency (CalEPA) Regulated Site Portal which fall under the Aboveground Petroleum Storage and Underground Storage Tank regulatory programs.

Date of Government Version: 07/23/2018 Date Data Arrived at EDR: 07/25/2018 Date Made Active in Reports: 09/05/2018

Number of Days to Update: 42

Source: California Environmental Protection Agency

Telephone: 916-323-2514 Last EDR Contact: 07/25/2018

Next Scheduled EDR Contact: 11/05/2018 Data Release Frequency: Quarterly

### Local Land Records

LIENS: Environmental Liens Listing

A listing of property locations with environmental liens for California where DTSC is a fen heder.

Date of Government Version: 08/29/2018 Date Data Arrived at EDR: 08/30/2018 Date Made Active in Reports: 10/01/2018

Number of Days to Update: 32

Source: Department of Toxic Substances Control

Telephone: 916-323-3400 Last EDR Contact: 08/29/2018

Next Scheduled EDR Contact: 12/17/2018
Data Release Frequency: Varies

#### LIENS 2: CERCLA Lien Information

A Federal CERCLA ('Superfund') lien can exist by operation of law at any site of property at which EPA has spent Superfund monies. These monies are spent to investigate and address releases and threatened releases of contamination. CERCLIS provides information as to the identity of these sites and properties.

Date of Government Version: 07/17/2018 Date Data Arrived at EDR: 08/09/2018 Date Made Active in Reports: 10/05/2018

Number of Days to Update: 57

Source: Environmental Protection Agency

Telephone: 202-564-6023 Last EDR Contact: 10/04/2018

Next Scheduled EDR Contact: 01/14/2019
Data Release Frequency: Semi-Annually

#### **DEED: Deed Restriction Listing**

Site Mitigation and Brownfields Reuse Program Facility Sites with Deed Restrictions & Hazardous Waste Management Program Facility Sites with Deed / Land Use Restriction. The DTSC Site Mitigation and Brownfields Reuse Program (SMBRP) list includes sites cleaned up under the program's oversight and generally does not include current or former hazardous waste facilities that required a hazardous waste facility permit. The list represents deed restrictions that are active. Some sites have multiple deed restrictions. The DTSC Hazardous Waste Management Program (HWMP) has developed a list of current or former hazardous waste facilities that have a recorded land use restriction at the local county recorder's office. The land use restrictions on this list were required by the DTSC HWMP as a result of the presence of hazardous substances that remain on site after the facility (or part of the facility) has been closed or cleaned up. The types of land use restriction include deed notice, deed restriction, or a land use restriction that binds current and future owners.

Date of Government Version: 09/04/2018 Date Data Arrived at EDR: 09/05/2018 Date Made Active in Reports: 10/02/2018

Number of Days to Update: 27

Source: DTSC and SWRCB Telephone: 916-323-3400 Last EDR Contact: 09/05/2018

Next Scheduled EDR Contact: 12/17/2018 Data Release Frequency: Semi-Annually

### Records of Emergency Release Reports

HMIRS: Hazardous Materials Information Reporting System

Hazardous Materials Incident Report System. HMIRS contains hazardous material spill incidents reported to DOT.

Date of Government Version: 03/26/2018 Date Data Arrived at EDR: 03/27/2018 Date Made Active in Reports: 06/08/2018

Number of Days to Update: 73

Source: U.S. Department of Transportation

Telephone: 202-366-4555 Last EDR Contact: 09/25/2018

Next Scheduled EDR Contact: 01/07/2019 Data Release Frequency: Quarterly

CHMIRS: California Hazardous Material Incident Report System

California Hazardous Material Incident Reporting System. CHMIRS contains information on reported hazardous material

incidents (accidental releases or spills).

Date of Government Version: 04/06/2018 Date Data Arrived at EDR: 04/24/2018 Date Made Active in Reports: 06/14/2018

Number of Days to Update: 51

Source: Office of Emergency Services

Telephone: 916-845-8400 Last EDR Contact: 07/27/2018

Next Scheduled EDR Contact: 11/05/2018 Data Release Frequency: Semi-Annually

LDS: Land Disposal Sites Listing (GEOTRACKER)

Land Disposal sites (Landfills) included in GeoTracker. GeoTracker is the Water Boards data management system for sites that impact, or have the potential to impact, water quality in California, with en shasis or groundwater.

Date of Government Version: 09/10/2018 Date Data Arrived at EDR: 09/12/2018 Date Made Active in Reports: 10/08/2018

Number of Days to Update: 26

Source: State Water Quality Control Board

Telephone: 866-480-1028
Last EDR Contact: 12/12/2018
Next Scheduled EDR Contact: 12/24/2018
Data Release Frequency: Quarterly

MCS: Military Cleanup Sites Listing (GEOTRACKER)

Military sites (consisting of: Military UST sites; Military Privatized sites; and Military Cleanup sites [formerly known as DoD non UST]) included in GeoTracker. GeoTracker is the Water Boards data management system for sites that impact, or have the potential to impact, water guality in California with emphasis on groundwater.

Date of Government Version: 06/11/2018 Date Data Arrived at EDR: 06/13/2018 Date Made Active in Reports: 07/17/2018

Number of Days to Update: 34

Source: State Water Resources Control Board

Telephone: 866-480-1028 Last EDR Contact: 12/12/2018

Next Scheduled EDR Contact: 12/24/2018
Data Release Frequency: Quarterly

SPILLS 90: SPILLS90 data from FirstSearch

Spills 90 includes those spill and release records available exclusively from FirstSearch databases. Typically, they may include chemical, oil and/or hazardous substance spills recorded after 1990. Duplicate records that are already included in EDR incident and release records are not included in Spills 90.

Date of Government Version: 16/06/2012 Date Data Arrived at EDR: 01/03/2013 Date Made Active in Reports 12/22/2013

Number of Days to Update: 50

Source: FirstSearch Telephone: N/A

Last EDR Contact: 01/03/2013 Next Scheduled EDR Contact: N/A

Data Release Frequency: No Update Planned

### Other Ascertainable Records

RCRA NonGen / NLR: RCRA - Non Generators / No Longer Regulated

RCRAInfo is EPA's comprehensive information system, providing access to data supporting the Resource Conservation and Recovery Act (RCRA) of 1976 and the Hazardous and Solid Waste Amendments (HSWA) of 1984. The database includes selective information on sites which generate, transport, store, treat and/or dispose of hazardous waste as defined by the Resource Conservation and Recovery Act (RCRA). Non-Generators do not presently generate hazardous waste.

Date of Government Version: 03/01/2018 Date Data Arrived at EDR: 03/28/2018 Date Made Active in Reports: 06/22/2018

Number of Days to Update: 86

Source: Environmental Protection Agency

Telephone: (415) 495-8895 Last EDR Contact: 09/19/2018

Next Scheduled EDR Contact: 01/07/2019 Data Release Frequency: Quarterly

FUDS: Formerly Used Defense Sites

The listing includes locations of Formerly Used Defense Sites properties where the US Army Corps of Engineers is actively working or will take necessary cleanup actions.

Date of Government Version: 01/31/2015 Date Data Arrived at EDR: 07/08/2015 Date Made Active in Reports: 10/13/2015

Number of Days to Update: 97

Source: U.S. Army Corps of Engineers

Telephone: 202-528-4285 Last EDR Contact: 08/24/2018

Next Scheduled EDR Contact: 12/03/2018 Data Release Frequency: Varies

DOD: Department of Defense Sites

This data set consists of federally owned or administered lands, administered by the Department of Defense, that have any area equal to or greater than 640 acres of the United States, Puerto Rico, and the U.S. Virgin Islands.

Date of Government Version: 12/31/2005 Date Data Arrived at EDR: 11/10/2006 Date Made Active in Reports: 01/11/2007

Number of Days to Update: 62

Source: USGS

Telephone: 888-275-8747 Last EDR Contact: 07/11/2018

Next Scheduled EDR Contact. 10/22/2018

Data Release Frequency: Semi-Annually

FEDLAND: Federal and Indian Lands

Federally and Indian administrated lands of the United States. Lands included are administrated by: Army Corps of Engineers, Bureau of Reclamation, National Wild and Scente River, National Wildlife Refuge, Public Domain Land, Wilderness, Wilderness Study Area, Wildlife Management Area, Bureau of Indian Affairs, Bureau of Land Management, Department of Justice, Forest Service, Fish and Wildlife Service, National Park Service.

Date of Government Version: 12/31/2005 Date Data Arrived at EDR: 02/06/2006 Date Made Active in Reports: 01/11/2007

Number of Days to Update: 339

Source: U.S. Geological Survey Telephone: 888-275-8747 Last E.R. Contact: 07/13/2018

Next Scheduled EDR Contact: 10/22/2018

Data Release Frequency: N/A

SCRD DRYCLEANERS: State Coalition for Remediation of Drycleaners Listing

The State Coalition for Remediation of Drys leaners was established in 1998, with support from the U.S. EPA Office of Superfund Remediation and Technology Intervation. It is comprised of representatives of states with established drycleaner remediation programs. Currently the member states are Alabama, Connecticut, Florida, Illinois, Kansas, Minnesota, Missouri, North Carolina, Oregon, South Carolina, Tennessee, Texas, and Wisconsin.

Date of Government Version 01/01/2017 Date Data Arrived at EDR: 02/03/2017 Date Made Active in Reports: 04/07/2017

Number of Days to Update: 63

Source: Environmental Protection Agency

Telephone: 615-532-8599 Last EDR Contact: 08/17/2018

Next Scheduled EDR Contact: 11/26/2018 Data Release Frequency: Varies

US FIN ASSUR: Financial Assurance Information

All owners and operators of facilities that treat, store, or dispose of hazardous waste are required to provide proof that they will have sufficient funds to pay for the clean up, closure, and post-closure care of their facilities.

Date of Government Version: 05/31/2018 Date Data Arrived at EDR: 06/27/2018 Date Made Active in Reports: 10/05/2018

Number of Days to Update: 100

Source: Environmental Protection Agency

Telephone: 202-566-1917 Last EDR Contact: 09/25/2018

Next Scheduled EDR Contact: 01/07/2019 Data Release Frequency: Quarterly

#### EPA WATCH LIST: EPA WATCH LIST

EPA maintains a "Watch List" to facilitate dialogue between EPA, state and local environmental agencies on enforcement matters relating to facilities with alleged violations identified as either significant or high priority. Being on the Watch List does not mean that the facility has actually violated the law only that an investigation by EPA or a state or local environmental agency has led those organizations to allege that an unproven violation has in fact occurred. Being on the Watch List does not represent a higher level of concern regarding the alleged violations that were detected, but instead indicates cases requiring additional dialogue between EPA, state and local agencies - primarily because of the length of time the alleged violation has gone unaddressed or unresolved.

Date of Government Version: 08/30/2013 Date Data Arrived at EDR: 03/21/2014 Date Made Active in Reports: 06/17/2014

Number of Days to Update: 88

Source: Environmental Protection Agency

Telephone: 617-520-3000 Last EDR Contact: 08/03/2018

Next Scheduled EDR Contact: 11/19/2018 Data Release Frequency: Quarterly

#### 2020 COR ACTION: 2020 Corrective Action Program List

The EPA has set ambitious goals for the RCRA Corrective Action program by creating the 2020 Corrective Action Universe. This RCRA cleanup baseline includes facilities expected to need corrective action. The 2020 universe contains a wide variety of sites. Some properties are heavily contaminated while others were contaminated but have since been cleaned up. Still others have not been fully investigated yet, and may require little or no remediation. Inclusion in the 2020 Universe does not necessarily imply failure on the part of a facility to meet its RCRA obligations.

Date of Government Version: 09/30/2017 Date Data Arrived at EDR: 05/08/2018 Date Made Active in Reports: 07/20/2018

Number of Days to Update: 73

Source: Environmental Protection Agency

Telephone: 703-308-4044 Last EDR Contact: 08/10/2018

Next Scheduled EDR Contact: 11/19/2018
Data Release Frequency: Varies

#### TSCA: Toxic Substances Control Act

Toxic Substances Control Act. TSCA identifies manufacturers and importers of chemical substances included on the TSCA Chemical Substance Inventory list. It includes data on the production volume of these substances by plant site.

Date of Government Version: 12/31/2016 Date Data Arrived at EDR: 06/21/2017 Date Made Active in Reports: 01/05/2018

Number of Days to Update: 198

Source: PA

Telephone: 202-260-5521 Last EDR Contact: 09/21/2018

Next Scheduled EDR Contact: 12/31/2018

Data Release Frequency: Every 4 Years

### TRIS: Toxic Chemical Release Inventory System

Toxic Release Inventory System. TRIS identifies facilities which release toxic chemicals to the air, water and land in reportable quantities inder SARA Title III Section 313.

Date of Government Version: 12/31/2016
Date Data Arrived at EDR: 01/10/2018
Date Made Active in Reports: 01/12/2018

Number of Days to Update 2

Source: EPA

Telephone: 202-566-0250 Last EDR Contact: 08/24/2018

Next Scheduled EDR Contact: 12/03/2018 Data Release Frequency: Annually

#### SSTS: Section 7 Tracking Systems

Section 7 of the Federal Insecticide, Fungicide and Rodenticide Act, as amended (92 Stat. 829) requires all registered pesticide-producing establishments to submit a report to the Environmental Protection Agency by March 1st each year. Each establishment must report the types and amounts of pesticides, active ingredients and devices being produced, and those having been produced and sold or distributed in the past year.

Date of Government Version: 12/31/2009 Date Data Arrived at EDR: 12/10/2010 Date Made Active in Reports: 02/25/2011

Number of Days to Update: 77

Source: EPA

Telephone: 202-564-4203 Last EDR Contact: 07/27/2018

Next Scheduled EDR Contact: 11/05/2018 Data Release Frequency: Annually

ROD: Records Of Decision

Record of Decision. ROD documents mandate a permanent remedy at an NPL (Superfund) site containing technical and health information to aid in the cleanup.

Date of Government Version: 07/17/2018 Date Data Arrived at EDR: 08/09/2018 Date Made Active in Reports: 10/05/2018

Number of Days to Update: 57

Source: EPA

Telephone: 703-416-0223 Last EDR Contact: 10/04/2018

Next Scheduled EDR Contact: 12/17/2018 Data Release Frequency: Annually

#### RMP: Risk Management Plans

When Congress passed the Clean Air Act Amendments of 1990, it required EPA to publish regulations and guidance for chemical accident prevention at facilities using extremely hazardous substances. The Risk Management Program Rule (RMP Rule) was written to implement Section 112(r) of these amendments. The rule, which built upon existing industry codes and standards, requires companies of all sizes that use certain flammable and toxic substances to develop a Risk Management Program, which includes a(n): Hazard assessment that details the potential effects of an accidental release, an accident history of the last five years, and an evaluation of worst-case and alternative accidental releases; Prevention program that includes safety precautions and maintenance, monitoring, and employee training measures; and Emergency response program that spells out emergency health care, employee training measures and procedures for informing the public and response agencies (e.g the fire department) should an accident occur.

Date of Government Version: 08/01/2018 Date Data Arrived at EDR: 08/22/2018 Date Made Active in Reports: 10/05/2018

Number of Days to Update: 44

Source: Environmental Protection Agency Telephone: 202-564-8600

Last EDR Contact: 07/20/201

Next Scheduled EDR Contact: 11/05/2018
Data Release Frequency: Varies

### RAATS: RCRA Administrative Action Tracking System

RCRA Administration Action Tracking System. RAATS contains records based on enforcement actions issued under RCRA pertaining to major violators and includes administrative and civil actions brought by the EPA. For administration actions after September 30, 1995, data entry in the RAATS database was discontinued. EPA will retain a copy of the database for historical records. It was necessary to terminate RAATS because a decrease in agency resources made it impossible to continue to update the information contained in the database.

Date of Government Version: 04/17/1995 Date Data Arrived at EDR: 07/03/1995 Date Made Active in Reports: 08/07/1995

Number of Days to Update: 35

Source: EPA

Telephone: 202-564-4104 Lest EDR Contact: 06/02/2008

Next Scheduled EDR Contact: 09/01/2008 Data Release Frequency: No Update Planned

PRP: Potentially Responsible Parties

A listing of verified Potentially Responsible Parties

Date of Government Version: 10/25/201 Date Data Arrived at EDR: 10/17/2014 Date Made Active in Reports: 10/20/2014

Number of Days to Update 3

Source: EPA

Telephone: 202-564-6023 Last EDR Contact: 10/04/2018

Next Scheduled EDR Contact: 11/19/2018 Data Release Frequency: Quarterly

PADS: PCB Activity Database System

PCB Activity Database. PADS Identifies generators, transporters, commercial storers and/or brokers and disposers of PCB's who are required to notify the EPA of such activities.

Date of Government Version: 06/01/2017 Date Data Arrived at EDR: 06/09/2017 Date Made Active in Reports: 10/13/2017

Number of Days to Update: 126

Source: EPA

Telephone: 202-566-0500 Last EDR Contact: 07/13/2018

Next Scheduled EDR Contact: 10/22/2018 Data Release Frequency: Annually

ICIS: Integrated Compliance Information System

The Integrated Compliance Information System (ICIS) supports the information needs of the national enforcement and compliance program as well as the unique needs of the National Pollutant Discharge Elimination System (NPDES) program.

Date of Government Version: 11/18/2016 Date Data Arrived at EDR: 11/23/2016 Date Made Active in Reports: 02/10/2017

Number of Days to Update: 79

Source: Environmental Protection Agency

Telephone: 202-564-2501 Last EDR Contact: 07/09/2018

Next Scheduled EDR Contact: 10/22/2018 Data Release Frequency: Quarterly

FTTS: FIFRA/ TSCA Tracking System - FIFRA (Federal Insecticide, Fungicide, & Rodenticide Act)/TSCA (Toxic Substances Control Act)

FTTS tracks administrative cases and pesticide enforcement actions and compliance activities related to FIFRA, TSCA and EPCRA (Emergency Planning and Community Right-to-Know Act). To maintain currency, EDR contacts the Agency on a quarterly basis.

Date of Government Version: 04/09/2009 Date Data Arrived at EDR: 04/16/2009 Date Made Active in Reports: 05/11/2009

Number of Days to Update: 25

Source: EPA/Office of Prevention, Pesticides and Toxic Substances

Telephone: 202-566-1667 Last EDR Contact: 08/18/2017

Next Scheduled EDR Contact: 12/04/2 Data Release Frequency: Quarterly

FTTS INSP: FIFRA/TSCA Tracking System - FIFRA (Federal Insecticide, Fungicide, & Rodenticide Act)/TSCA (Toxic Substances Control Act)

A listing of FIFRA/TSCA Tracking System (FTTS) inspections and enforcements.

Date of Government Version: 04/09/2009 Date Data Arrived at EDR: 04/16/2009 Date Made Active in Reports: 05/11/2009

Number of Days to Update: 25

Source: EPA Telephone: 202-566-166

Last EDR Contact: 08/18/2017

Next Scheduled EDR Contact: 12/04/2017
Data Release Frequency: Quarterly

MLTS: Material Licensing Tracking System

MLTS is maintained by the Nuclear Regulatory Commission and contains a list of approximately 8,100 sites which possess or use radioactive materials and which are subject to NRC licensing requirements. To maintain currency,

EDR contacts the Agency on a quarterly basis.

Date of Government Version: 08/30/2016 Date Data Arrived at EDR: 09/08/2016 Date Made Active in Reports: 10/21/2016

Number of Days to Update: 43

Source: Nuclear Regulatory Commission

Telephone: 301-415-7169 Last EDR Contact: 09/28/2018

Next Scheduled EDR Contact: 11/05/2018
Data Release Frequency: Quarterly

COAL ASH DOE: Steam-Electric Plant Operation Data
A listing of power plants that store ash in surface ponds.

Date of Government Version: 2/31/2005 Date Data Arrived at EDR: 08/07/2009 Date Made Active in Reports 10/22/2009

Number of Days to Update: 76

Source: Department of Energy Telephone: 202-586-8719 Last EDR Contact: 09/07/2018

Next Scheduled EDR Contact: 12/17/2018 Data Release Frequency: Varies

COAL ASH EPA: Coal Combustion Residues Surface Impoundments List

A listing of coal combustion residues surface impoundments with high hazard potential ratings.

Date of Government Version: 07/01/2014 Date Data Arrived at EDR: 09/10/2014 Date Made Active in Reports: 10/20/2014

Number of Days to Update: 40

Source: Environmental Protection Agency

Telephone: N/A

Last EDR Contact: 09/04/2018

Next Scheduled EDR Contact: 12/17/2018

Data Release Frequency: Varies

PCB TRANSFORMER: PCB Transformer Registration Database

The database of PCB transformer registrations that includes all PCB registration submittals.

Date of Government Version: 05/24/2017 Date Data Arrived at EDR: 11/30/2017 Date Made Active in Reports: 12/15/2017

Number of Days to Update: 15

Source: Environmental Protection Agency

Telephone: 202-566-0517 Last EDR Contact: 07/27/2018

Next Scheduled EDR Contact: 11/05/2018 Data Release Frequency: Varies

RADINFO: Radiation Information Database

The Radiation Information Database (RADINFO) contains information about facilities that are regulated by U.S.

Environmental Protection Agency (EPA) regulations for radiation and radioactivity.

Date of Government Version: 07/02/2018 Date Data Arrived at EDR: 07/05/2018 Date Made Active in Reports: 10/05/2018

Number of Days to Update: 92

Source: Environmental Protection Agency

Telephone: 202-343-9775 Last EDR Contact: 10/03/2018

Next Scheduled EDR Contact: 01/14/2019 Data Release Frequency: Quarterly

HIST FTTS: FIFRA/TSCA Tracking System Administrative Case Listing

A complete administrative case listing from the FIFRA/TSCA Tracking System (FTTS for all ten EPA regions. The information was obtained from the National Compliance Database (NCDB). NCDB sup forts the implementation of FIFRA (Federal Insecticide, Fungicide, and Rodenticide Act) and TSCA (Toxic Substances Control Act). Some EPA regions are now closing out records. Because of that, and the fact that some EPA regions are not previding EPA Headquarters with updated records, it was decided to create a HIST FTTS database. It included records that may not be included in the newer FTTS database updates. This database is no longer updated.

Date of Government Version: 10/19/2006 Date Data Arrived at EDR: 03/01/2007 Date Made Active in Reports: 04/10/2007

Number of Days to Update: 40

Source: Environmental Protection Agency

Telephone: 202-564-2501 Last EDR Contact: 12/17/200

Next Scheduled EDR Contact: 03/17/2008

Data Release Frequency: No Update Planned

HIST FTTS INSP: FIFRA/TSCA Tracking System Inspection & Enforcement Case Listing

A complete inspection and enforcement case listing from the FIERA/TSCA Tracking System (FTTS) for all ten EPA regions. The information was obtained from the National Compliance Database (NCDB). NCDB supports the implementation of FIFRA (Federal Insecticide, Fungicide, and Rodenticide Act) and TSCA (Toxic Substances Control Act). Some EPA regions are now closing out records. Because of that, and the fact that some EPA regions are not providing EPA Headquarters with updated records it was decided to create a HIST FTTS database. It included records that may not be included in the newer FTTS database updates. This database is no longer updated.

Date of Government Version 10/19/200 Date Data Arrived at EDR: 03/01/2007 Date Made Active in Reports: 04/19/200

Number of Days to Update: 4

Source: Environmental Protection Agency

Telephone: 202-564-2501 Last EDR Contact: 12/17/2008

Next Scheduled EDR Contact: 03/17/2008 Data Release Frequency: No Update Planned

DOT OPS: Incident and Accident Data

Department of Transporation, Office of Pipeline Safety Incident and Accident data.

Date of Government Version: 07/31/2012 Date Data Arrived at EDR: 08/07/2012 Date Made Active in Reports: 09/18/2012

Number of Days to Update: 42

Source: Department of Transporation, Office of Pipeline Safety

Telephone: 202-366-4595 Last EDR Contact: 08/09/2018

Next Scheduled EDR Contact: 11/12/2018 Data Release Frequency: Varies

CONSENT: Superfund (CERCLA) Consent Decrees

Major legal settlements that establish responsibility and standards for cleanup at NPL (Superfund) sites. Released periodically by United States District Courts after settlement by parties to litigation matters.

Date of Government Version: 06/30/2018 Date Data Arrived at EDR: 07/17/2018 Date Made Active in Reports: 10/05/2018

Number of Days to Update: 80

Source: Department of Justice, Consent Decree Library

Telephone: Varies

Last EDR Contact: 10/01/2018

Next Scheduled EDR Contact: 12/31/2018 Data Release Frequency: Varies

#### **BRS: Biennial Reporting System**

The Biennial Reporting System is a national system administered by the EPA that collects data on the generation and management of hazardous waste. BRS captures detailed data from two groups: Large Quantity Generators (LQG) and Treatment, Storage, and Disposal Facilities.

Date of Government Version: 12/31/2015
Date Data Arrived at EDR: 02/22/2017
Date Made Active in Reports: 09/28/2017

Number of Days to Update: 218

Source: EPA/NTIS Telephone: 800-424-9346 Last EDR Contact: 08/24/2018

Next Scheduled EDR Contact: 12/03/2018 Data Release Frequency: Biennially

### INDIAN RESERV: Indian Reservations

This map layer portrays Indian administered lands of the United States that have any area equal to or greater than 640 acres.

Date of Government Version: 12/31/2014
Date Data Arrived at EDR: 07/14/2015
Date Made Active in Reports: 01/10/2017

Number of Days to Update: 546

Source: USGS

Telephone: 202-208-3710 Last EDR Contact: 07/11/201

Next Scheduled EDR Contact: 10/22/2018
Data Release Frequency: Semi-Annually

#### FUSRAP: Formerly Utilized Sites Remedial Action Program

DOE established the Formerly Utilized Sites Remedial Action frogram (FUSRAT) in 1974 to remediate sites where radioactive contamination remained from Manhattan Project and early U.S. Atomic Energy Commission (AEC) operations.

Date of Government Version: 08/08/2017 Date Data Arrived at EDR: 09/11/2018 Date Made Active in Reports: 09/14/2018

Number of Days to Update: 3

Source: Department of Energy Telephone: 202-586 3559 Last EDP Contact: 09/11/2018

Next Scheduled EDR Contact: 11/19/2018
Data Release Frequency: Varies

### UMTRA: Uranium Mill Tailings Sites

Uranium ore was mined by private companies for federal government use in national defense programs. When the mills shut down, large piles of the sand-like material (mill tailings) remain after uranium has been extracted from the ore. Levels of human exposure to radioactive materials from the piles are low; however, in some cases tailings were used as construction materials before the potential health hazards of the tailings were recognized.

Date of Government Version: 06/28/2017 Date Data Arrived at EDR: 10/11/2017 Date Made Active in Reports: 11/03/2017

Number of Days to Update: 23

Source: Department of Energy Telephone: 505-845-0011 Last EDR Contact: 08/20/2018

Next Scheduled EDR Contact: 12/03/2018 Data Release Frequency: Varies

#### LEAD SMELTER 1: Lead Smelter Sites

A listing of former lead smelter site locations.

Date of Government Version: 07/17/2018 Date Data Arrived at EDR: 08/09/2018 Date Made Active in Reports: 10/05/2018

Number of Days to Update: 57

Source: Environmental Protection Agency

Telephone: 703-603-8787 Last EDR Contact: 10/04/2018

Next Scheduled EDR Contact: 01/14/2019 Data Release Frequency: Varies

## LEAD SMELTER 2: Lead Smelter Sites

A list of several hundred sites in the U.S. where secondary lead smelting was done from 1931and 1964. These sites may pose a threat to public health through ingestion or inhalation of contaminated soil or dust

Date of Government Version: 04/05/2001 Date Data Arrived at EDR: 10/27/2010 Date Made Active in Reports: 12/02/2010

Number of Days to Update: 36

Source: American Journal of Public Health

Telephone: 703-305-6451 Last EDR Contact: 12/02/2009 Next Scheduled EDR Contact: N/A

Data Release Frequency: No Update Planned

US AIRS (AFS): Aerometric Information Retrieval System Facility Subsystem (AFS)

The database is a sub-system of Aerometric Information Retrieval System (AIRS). AFS contains compliance data on air pollution point sources regulated by the U.S. EPA and/or state and local air regulatory agencies. This information comes from source reports by various stationary sources of air pollution, such as electric power plants, steel mills, factories, and universities, and provides information about the air pollutants they produce. Action, air program, air program pollutant, and general level plant data. It is used to track emissions and compliance data from industrial plants.

Date of Government Version: 10/12/2016 Date Data Arrived at EDR: 10/26/2016 Date Made Active in Reports: 02/03/2017

Number of Days to Update: 100

Source: EPA

Telephone: 202-564-2496 Last EDR Contact: 09/26/2017

Next Scheduled EDR Contact: 01/08/2018 Data Release Frequency: Annually

US AIRS MINOR: Air Facility System Data A listing of minor source facilities.

> Date of Government Version: 10/12/2016 Date Data Arrived at EDR: 10/26/2016 Date Made Active in Reports: 02/03/2017 Number of Days to Update: 100

Source: EPA

Telephone: 202-564-249 Last EDR Contact: 09 Next Scheduled EDR ontact Data Release F Annua

US MINES: Mines Master Index File

Contains all mine identification numbers issued for mines active or open since 1971. The data also includes violation information.

Date of Government Version: 08/01/2018 Date Data Arrived at EDR: 08/29/2018 Date Made Active in Reports: 10/05/2018

Number of Days to Update: 37

pepartment of Labor, Mine Safety and Health Administration

one: 303-231-5959 DR Contact: 08/29/2018

duled EDR Contact: 12/10/2018 Release Frequency: Semi-Annually

US MINES 2: Ferrous and Nonferrous Me tal Mines Database Listing

This map layer includes ferrous metal prines are facilities that extract ferrous metals, such as iron ore or molybdenum) and nonterrous (Non errous metal mines are facilities that extract nonferrous metals, such as gold, silver, copper, z etal mines in the United States. an ead) m

Date of Government Version Date Data Arrived at EDR: 02/2 Date Made Active in Reports 18/2008

Number of Days to Update: 4

Source: USGS

Telephone: 703-648-7709 Last EDR Contact: 08/31/2018

Next Scheduled EDR Contact: 12/10/2018 Data Release Frequency: Varies

US MINES 3: Active Mines & Mineral Plants Database Listing

Active Mines and Mineral Processing Plant operations for commodities monitored by the Minerals Information Team of the USGS.

Date of Government Version: 04/14/2011 Date Data Arrived at EDR: 06/08/2011 Date Made Active in Reports: 09/13/2011

Number of Days to Update: 97

Source: USGS

Telephone: 703-648-7709 Last EDR Contact: 08/31/2018

Next Scheduled EDR Contact: 12/10/2018

Data Release Frequency: Varies

#### ABANDONED MINES: Abandoned Mines

An inventory of land and water impacted by past mining (primarily coal mining) is maintained by OSMRE to provide information needed to implement the Surface Mining Control and Reclamation Act of 1977 (SMCRA). The inventory contains information on the location, type, and extent of AML impacts, as well as, information on the cost associated with the reclamation of those problems. The inventory is based upon field surveys by State, Tribal, and OSMRE program officials. It is dynamic to the extent that it is modified as new problems are identified and existing problems are reclaimed.

Date of Government Version: 09/10/2018 Date Data Arrived at EDR: 09/11/2018 Date Made Active in Reports: 09/14/2018

Number of Days to Update: 3

Source: Department of Interior Telephone: 202-208-2609 Last EDR Contact: 09/10/2018

Next Scheduled EDR Contact: 12/24/2018 Data Release Frequency: Quarterly

#### FINDS: Facility Index System/Facility Registry System

Facility Index System. FINDS contains both facility information and 'pointers' to other sources that contain more detail. EDR includes the following FINDS databases in this report: PCS (Permit Compliance System), AIRS (Aerometric Information Retrieval System), DOCKET (Enforcement Docket used to manage and track information on civil judicial enforcement cases for all environmental statutes), FURS (Federal Underground Injection Control), C-DOCKET (Criminal Docket System used to track criminal enforcement actions for all environmental statutes), FLIS (Federal Facilities Information System), STATE (State Environmental Laws and Statutes), and PADS (PCB Activity Data System).

Date of Government Version: 08/07/2018 Date Data Arrived at EDR: 09/05/2018 Date Made Active in Reports: 10/05/2018

Number of Days to Update: 30

Source: EPA

Telephone: (415) 947-8000 Last EDR Contact: 09/18/2018 Next Scheduled EDR Contact: 12/17/2018 Data Release Frequency: Quarterly

#### **UXO: Unexploded Ordnance Sites**

A listing of unexploded ordnance site locations

Date of Government Version: 09/30/2017 Date Data Arrived at EDR: 06/19/2018 Date Made Active in Reports: 09/14/2018

Number of Days to Update: 87

Source: Department of Defense Telephone: 703-704-1564 Last EDR Contact: 07/13/2018

Next Scheduled EDR Contact: 10/29/2018
Data Release Frequency: Varies

### ECHO: Enforcement & Compliance History Information

ECHO provides integrated compliance and enforcement information for about 800,000 regulated facilities nationwide.

Date of Government Version: 09/02/2018 Date Data Arrived at EDR: 09/05/2018 Date Made Active in Reports: 09/14/2018

Number of Days to Update 9

Source: Environmental Protection Agency

Telephone: 202-564-2280 Last EDR Contact: 09/05/2018

Next Scheduled EDR Contact: 12/17/2018 Data Release Frequency: Quarterly

### DOCKET HWC: Hazardous Waste Compliance Docket Listing

A complete list of the Federal Agency Hazardous Waste Compliance Docket Facilities.

Date of Government Version: 05/31/2018 Date Data Arrived at EDR: 07/26/2018 Date Made Active in Reports: 10/05/2018

Number of Days to Update: 71

Source: Environmental Protection Agency

Telephone: 202-564-0527 Last EDR Contact: 08/31/2018

Next Scheduled EDR Contact: 12/10/2018 Data Release Frequency: Varies

### FUELS PROGRAM: EPA Fuels Program Registered Listing

This listing includes facilities that are registered under the Part 80 (Code of Federal Regulations) EPA Fuels Programs. All companies now are required to submit new and updated registrations.

Date of Government Version: 08/22/2018 Date Data Arrived at EDR: 08/22/2018 Date Made Active in Reports: 10/05/2018

Number of Days to Update: 44

Source: EPA

Telephone: 800-385-6164 Last EDR Contact: 08/22/2018

Next Scheduled EDR Contact: 12/03/2018 Data Release Frequency: Quarterly

CA BOND EXP. PLAN: Bond Expenditure Plan

Department of Health Services developed a site-specific expenditure plan as the basis for an appropriation of

Hazardous Substance Cleanup Bond Act funds. It is not updated.

Date of Government Version: 01/01/1989 Date Data Arrived at EDR: 07/27/1994 Date Made Active in Reports: 08/02/1994

Number of Days to Update: 6

Source: Department of Health Services

Telephone: 916-255-2118 Last EDR Contact: 05/31/1994 Next Scheduled EDR Contact: N/A

Data Release Frequency: No Update Planned

CORTESE: "Cortese" Hazardous Waste & Substances Sites List

The sites for the list are designated by the State Water Resource Control Board (LUST), the Integrated Waste

Board (SWF/LS), and the Department of Toxic Substances Control (Cal-Sites).

Date of Government Version: 06/25/2018 Date Data Arrived at EDR: 06/27/2018 Date Made Active in Reports: 08/06/2018

Number of Days to Update: 40

Source: CAL EPA/Office of Emergency Information

Telephone: 916-323-3400 Last EDR Contact: 09/25/2018

Next Scheduled EDR Contact 01/07/2019
Data Release Frequency: Quarterly

CUPA SAN FRANCISCO CO: CUPA Facility Listing

Cupa facilities

Date of Government Version: 09/11/2018 Date Data Arrived at EDR: 09/12/2018 Date Made Active in Reports: 09/19/2018

Number of Days to Update: 7

Source: San Francisco County Department of Environmental Health

Telephone: 415-252-3896 Last EDR Contact: 08/01/2018

Next Scheduled EDR Contact: 11/19/2018
Data Release Frequency: Varies

CUPA LIVERMORE-PLEASANTON: CUPA Facility Listing

list of facilities associated with the various CUPA programs in Livermore-Pleasanton

Date of Government Version: 04/03/20 Date Data Arrived at EDR: 05/07/2018
Date Made Active in Reports: 06/15/2018

Number of Days to Update:

Source: Livermore-Pleasanton Fire Department

Telephone: 925-454-2361 Last EDR Contact: 08/24/2018

Next Scheduled EDR Contact: 11/26/2018

Data Release Frequency: Varies

DRYCLEAN SOUTH COAST: South Coast Air Quality Management District Drycleaner Listing

A listing of dry cleaners in the South Coast Air Quality Management District

Date of Government Version 08/24/2018 Date Data Arrived at EDR: 08/30/2018 Date Made Active in Reports: 10/01/2018

Number of Days to Update: 32

Source: South Coast Air Quality Management District

Telephone: 909-396-3211 Last EDR Contact: 10/05/2018

Next Scheduled EDR Contact: 12/10/2018

Data Release Frequency: Varies

**DRYCLEANERS: Cleaner Facilities** 

A list of drycleaner related facilities that have EPA ID numbers. These are facilities with certain SIC codes: power laundries, family and commercial; garment pressing and cleaner's agents; linen supply; coin-operated laundries and cleaning; drycleaning plants, except rugs; carpet and upholster cleaning; industrial launderers; laundry and garment services.

Date of Government Version: 05/31/2018 Date Data Arrived at EDR: 06/20/2018 Date Made Active in Reports: 08/06/2018

Number of Days to Update: 47

Source: Department of Toxic Substance Control

Telephone: 916-327-4498 Last EDR Contact: 08/29/2018

Next Scheduled EDR Contact: 12/17/2018 Data Release Frequency: Annually

DRYCLEAN AVAQMD: Antelope Valley Air Quality Management District Drycleaner Listing A listing of dry cleaners in the Antelope Valley Air Quality Management District.

Date of Government Version: 06/25/2018 Date Data Arrived at EDR: 06/28/2018 Date Made Active in Reports: 08/06/2018

Number of Days to Update: 39

Source: Antelope Valley Air Quality Management District

Telephone: 661-723-8070 Last EDR Contact: 10/01/2018

Next Scheduled EDR Contact: 12/17/2018 Data Release Frequency: Varies

EMI: Emissions Inventory Data

Toxics and criteria pollutant emissions data collected by the ARB and local air pollution agencies.

Date of Government Version: 12/31/2017 Date Data Arrived at EDR: 06/20/2018 Date Made Active in Reports: 08/06/2018

Number of Days to Update: 47

Source: California Air Resources Board

Telephone: 916-322-2990 Last EDR Contact: 09/21/2018

Next Scheduled EDR Contact: 12/31/2018
Data Release Frequency: Varies

**ENF: Enforcement Action Listing** 

A listing of Water Board Enforcement Actions. Formal is everything except Oral/Verbal Communication, Notice of Violation, Expedited Payment Letter, and Staff Enforcement Letter.

Date of Government Version: 08/01/2018 Date Data Arrived at EDR: 08/02/2018 Date Made Active in Reports: 09/07/2018

Number of Days to Update: 36

Source: State Water Resoruces Control Board

Telephone: 916-445-9379 Last EDR Contact: 08/01/2018

Next Scheduled EDR Contact: 11/05/2018
Data Release Frequency: Varies

Financial Assurance 1: Financial Assurance Information Listing

Financial Assurance information

Date of Government Version: 07/17/2018 Date Data Arrived at EDR: 07/24/2018 Date Made Active in Reports: 09/10/2018

Number of Days to Update: 48

Source: Department of Toxic Substances Control

Telephone: 916-255-3628 Last EDR Contact: 07/17/2018

Next Scheduled EDR Contact: 11/05/2018

Data Release Frequency: Varies

Financial Assurance 2: Financial Assurance Information Listing

A listing of financial assurance information for solid waste facilities. Financial assurance is intended to ensure that resources are available to pay for the cost of closure, post-closure care, and corrective measures if the owner or operator of a regulated facility is unable or unwilling to pay.

Date of Government Version: 08/14/2018 Date Data Arrived at EDR: 08/16/2018 Date Made Active in Reports: 09/10/2018

Number of Days to Update: 25

Source: California Integrated Waste Management Board

Telephone: 916-341-6066 Last EDR Contact: 08/07/2018

Next Scheduled EDR Contact: 11/26/2018 Data Release Frequency: Varies

HAZNET: Facility and Manifest Data

Facility and Manifest Data. The data is extracted from the copies of hazardous waste manifests received each year by the DTSC. The annual volume of manifests is typically 700,000 - 1,000,000 annually, representing approximately 350,000 - 500,000 shipments. Data are from the manifests submitted without correction, and therefore many contain some invalid values for data elements such as generator ID, TSD ID, waste category, and disposal method. This database begins with calendar year 1993.

Date of Government Version: 12/31/2016 Date Data Arrived at EDR: 07/12/2017 Date Made Active in Reports: 10/17/2017

Number of Days to Update: 97

Source: California Environmental Protection Agency

Telephone: 916-255-1136 Last EDR Contact: 07/13/2018

Next Scheduled EDR Contact: 10/22/2018 Data Release Frequency: Annually

ICE: ICE

Contains data pertaining to the Permitted Facilities with Inspections / Enforcements sites tracked in Envirostor.

Date of Government Version: 08/20/2018 Date Data Arrived at EDR: 08/21/2018 Date Made Active in Reports: 09/10/2018

Number of Days to Update: 20

Source: Department of Toxic Subsances Control

Telephone: 877-786-9427 Last EDR Contact: 08/21/2018

Next Scheduled EDR Contact: 12/03/2018 Data Release Frequency: Quarterly

HIST CORTESE: Hazardous Waste & Substance Site List

The sites for the list are designated by the State Water Resource Control Board [LUST], the Integrated Waste Board [SWF/LS], and the Department of Toxic Substances Control [CALSITES]. This listing is no longer updated by the

state agency.

Date of Government Version: 04/01/2001 Date Data Arrived at EDR: 01/22/2009 Date Made Active in Reports: 04/08/2009

Number of Days to Update: 76

Source: Department of Toxic Substances Control

Telephone: 916-323-3400 Last EDR Contact: 01/22/2003 Next Scheduled EDR Contact. N/A

Data Release Frequency: No Update Planned

HWP: EnviroStor Permitted Facilities Listing

Detailed information on permitted hazardous waste facilities and corrective action ("cleanups") tracked in EnviroStor.

Date of Government Version: 08/20/2018 Date Data Arrived at EDR: 08/21/2018 Date Made Active in Reports: 09/10/2018

Number of Days to Update: 20

Source: Department of Toxic Substances Control

Telephone: 916-323-3400 Last FDR Contact: 08/21/2018

Next Scheduled EDR Contact: 12/03/2018
Data Release Frequency: Quarterly

HWT: Registered Hazardous Waste Transporter Database

A listing of hazardous waste transporters. In California, unless specifically exempted, it is unlawful for any person to transport hazardous wastes unless the person holds a valid registration issued by DTSC. A hazardous waste transporter registration is valid for one year and is assigned a unique registration number.

Date of Government Version: 07/09/2018 Date Data Arrived at EDR: 07/11/2018 Date Made Active in Reports: 08/24/2018

Number of Days to Update: 44

Source: Department of Toxic Substances Control

Telephone: 916-440-7145 Last EDR Contact: 07/11/2018

Next Scheduled EDR Contact: 10/22/2018
Data Release Frequency: Quarterly

MINES: Mines Site Location Listing

A listing of mine site locations from the Office of Mine Reclamation.

Date of Government Version: 06/11/2018 Date Data Arrived at EDR: 06/13/2018 Date Made Active in Reports: 08/06/2018

Number of Days to Update: 54

Source: Department of Conservation

Telephone: 916-322-1080 Last EDR Contact: 09/12/2018

Next Scheduled EDR Contact: 12/24/2018 Data Release Frequency: Quarterly

MWMP: Medical Waste Management Program Listing

The Medical Waste Management Program (MWMP) ensures the proper handling and disposal of medical waste by permitting and inspecting medical waste Offsite Treatment Facilities (PDF) and Transfer Stations (PDF) throughout the state. MWMP also oversees all Medical Waste Transporters.

Date of Government Version: 08/28/2018 Date Data Arrived at EDR: 09/05/2018 Date Made Active in Reports: 10/03/2018

Number of Days to Update: 28

Source: Department of Public Health Telephone: 916-558-1784

Next Scheduled EDR Contact: 12/17/2018

Data Release Frequency: Varies

Last EDR Contact: 09/05/2018

NPDES: NPDES Permits Listing

A listing of NPDES permits, including stormwater.

Date of Government Version: 08/09/2018 Date Data Arrived at EDR: 08/10/2018 Date Made Active in Reports: 09/10/2018

Number of Days to Update: 31

Source: State Water Resources Control Board

Telephone: 916-445-9379 Last EDR Contact: 08/10/2018

Next Scheduled EDR Contact: 11/26/2018 Data Release Frequency: Quarterly

PEST LIC: Pesticide Regulation Licenses Listing

A listing of licenses and certificates issued by the Department of Pesticide Regulation. The DPR issues licenses and/or certificates to: Persons and businesses that apply or sell pesticides; Pest control dealers and brokers; Persons who advise on agricultural pesticide applications.

Date of Government Version: 09/04/2018 Date Data Arrived at EDR: 09/05/2018 Date Made Active in Reports: 10/03/2018

Number of Days to Update: 28

Source: Department of Pesticide Regulation

Telephone: 916-445-4038 Last EDR Contact: 09/05/2018

Next Scheduled EDR Contact. 12/17/2018

Data Release Frequency: Quarterly

PROC: Certified Processors Database A listing of certified processors.

> Date of Government Version: 06/11/2018 Date Data Arrived at EDR: 06/13/2018 Date Made Active in Reports: 08/06/2018

Number of Days to Update: 54

Source: Department of Conservation

Telephone: 916-323-3836 Last EDR Contact: 09/12/2018

Next Scheduled EDR Contact: 12/24/2018
Data Release Frequency: Quarterly

NOTIFY 65: Proposition 65 Records

Listings of all Proposition 65 incidents reported to counties by the State Water Resources Control Board and the Regional Water Quality Control Board. This database is no longer updated by the reporting agency.

Date of Government Version: 06/18/2018 Date Data Arrived at EDR: 06/20/2018 Date Made Active in Reports 08/06/2018

Number of Days to Update: 47

Source: State Water Resources Control Board

Telephone: 916-445-3846 Last EDR Contact: 09/17/2018

Next Scheduled EDR Contact: 12/31/2018
Data Release Frequency: No Update Planned

UIC: UIC Listing

A listing of wells identified as underground injection wells, in the California Oil and Gas Wells database.

Date of Government Version: 04/27/2018 Date Data Arrived at EDR: 06/13/2018 Date Made Active in Reports: 07/17/2018

Number of Days to Update: 34

Source: Deaprtment of Conservation Telephone: 916-445-2408

Last EDR Contact: 09/13/2018

Next Scheduled EDR Contact: 12/24/2018 Data Release Frequency: Varies

Data Nelease Frequency.

WASTEWATER PITS: Oil Wastewater Pits Listing

Water officials discovered that oil producers have been dumping chemical-laden wastewater into hundreds of unlined pits that are operating without proper permits. Inspections completed by the Central Valley Regional Water Quality Control Board revealed the existence of previously unidentified waste sites. The water boards review found that more than one-third of the region's active disposal pits are operating without permission.

Date of Government Version: 05/08/2018 Date Data Arrived at EDR: 07/11/2018 Date Made Active in Reports: 09/13/2018

Number of Days to Update: 64

Source: RWQCB, Central Valley Region

Telephone: 559-445-5577 Last EDR Contact: 07/11/2018

Next Scheduled EDR Contact: 10/22/2018 Data Release Frequency: Varies

WDS: Waste Discharge System

Sites which have been issued waste discharge requirements.

Date of Government Version: 06/19/2007 Date Data Arrived at EDR: 06/20/2007 Date Made Active in Reports: 06/29/2007

Number of Days to Update: 9

Source: State Water Resources Control Board

Telephone: 916-341-5227 Last EDR Contact: 08/17/2018

Next Scheduled EDR Contact: 12/03/2018 Data Release Frequency: Quarterly

WIP: Well Investigation Program Case List

Well Investigation Program case in the San Gabriel and San Fernando Valley area.

Date of Government Version: 07/03/2009 Date Data Arrived at EDR: 07/21/2009 Date Made Active in Reports: 08/03/2009

Number of Days to Update: 13

Source: Los Angeles Water Quality Control Board

Telephone: 213-576-6726 Last EDR Contact: 09/25/2018

Next Scheduled EDR Contact: 01/07/2019
Data Release Frequency: Varies

MILITARY PRIV SITES: Military Privatized Sites (GEOTRACKER)

Military privatized sites

Date of Government Version: 06/11/2018 Date Data Arrived at EDR: 06/13/2018 Date Made Active in Reports: 07/18/2018

Number of Days to Update: 35

Source: State Water Resources Control Board

Telephone: 866-480-1028 Last EDR Contact: 12/12/2018

Next Scheduled EDR Contact: 12/24/2018

Data Release Frequency: Varies

NON-CASE INFO: Non-Case Information Sites (GEQTRACKER)

Non-Case Information sites

Date of Government Version: 06/11/2018 Date Data Arrived at EDR: 06/13/2018 Date Made Active in Reports: 07/18/2018

Number of Days to Update: 35

Source: State Water Resources Control Board

Telephone: 866-480-1028 Last EDR Contact: 12/12/2018

Next Scheduled EDR Contact: 12/24/2018

Data Release Frequency: Varies

OTHER OIL GAS: Other Oil & Gas Projects Sites (GEOTRACKER)

Other Oil & Gas Projects sites

Date of Government Version: 06/11/2018
Date Data Arrived at EDR: 06/13/2018
Date Made Active in Reports 17/18/2018

Number of Days to Update: 35

Source: State Water Resources Control Board

Telephone: 866-480-1028 Last EDR Contact: 12/12/2018

Next Scheduled EDR Contact: 12/24/2018 Data Release Frequency: Varies

CIWQS: California Integrated Water Quality System

The California Integrated Water Quality System (CIWQS) is a computer system used by the State and Regional Water Quality Control Boards to track information about places of environmental interest, manage permits and other orders, track inspections, and manage violations and enforcement activities.

Date of Government Version: 09/04/2018 Date Data Arrived at EDR: 09/05/2018 Date Made Active in Reports: 10/02/2018

Number of Days to Update: 27

Source: State Water Resources Control Board

Telephone: 866-794-4977 Last EDR Contact: 09/05/2018

Next Scheduled EDR Contact: 12/17/2018 Data Release Frequency: Varies

#### WDR: Waste Discharge Requirements Listing

In general, the Waste Discharge Requirements (WDRs) Program (sometimes also referred to as the "Non Chapter 15 (Non 15) Program") regulates point discharges that are exempt pursuant to Subsection 20090 of Title 27 and not subject to the Federal Water Pollution Control Act. Exemptions from Title 27 may be granted for nine categories of discharges (e.g., sewage, wastewater, etc.) that meet, and continue to meet, the preconditions listed for each specific exemption. The scope of the WDRs Program also includes the discharge of wastes classified as inert, pursuant to section 20230 of Title 27.

Date of Government Version: 06/11/2018 Date Data Arrived at EDR: 06/13/2018 Date Made Active in Reports: 09/14/2018

Number of Days to Update: 93

Source: State Water Resources Control Board

Telephone: 916-341-5810 Last EDR Contact: 09/12/2018

Next Scheduled EDR Contact: 12/24/2018 Data Release Frequency: Quarterly

### WELL STIM PROJ: Well Stimulation Project (GEOTRACKER)

Includes areas of groundwater monitoring plans, a depiction of the monitoring network, and the facilities, boundaries, and subsurface characteristics of the oilfield and the features (oil and gas wells, produced water ponds, UIC wells, water supply wells, etc?) being monitored

Date of Government Version: 06/11/2018 Date Data Arrived at EDR: 06/13/2018 Date Made Active in Reports: 07/18/2018

Number of Days to Update: 35

Source: State Water Resources Control Board

Telephone: 866-480-1028 Last EDR Contact: 12/12/2018 Next Scheduled EDR Contact: 12/24/2018 Data Release Frequency: Valles

## PROD WATER PONDS: Produced Water Ponds Sites (GEOTRACKER)

Produced water ponds sites

Date of Government Version: 06/11/2018 Date Data Arrived at EDR: 06/13/2018 Date Made Active in Reports: 07/18/2018

Number of Days to Update: 35

Source: State Water Resources Control Board

Telephone: 866-480-1028 Last EDR Contact: 12/12/2018

Next Scheduled EDR Contact: 12/24/2018
Data Release Frequency: Varies

#### UIC GEO: Underground Injection Control Sites (GEOTRACKER

Underground control injection sites

Date of Government Version: 06/11/2018
Date Data Arrived at EDR: 06/13/2018
Date Made Active in Reports: 07/18/2018

Number of Days to Update: 35

Source: State Water Resource Control Board

Telephone: 866-480-1028 Last EDR Contact: 12/12/2018

Next Scheduled EDR Contact: 12/24/2018

Data Release Frequency: Varies

## SAMPLING POINT: Sampling Point ? Public Sites (GEOTRACKER)

Sampling point - public sites

Date of Government Version: 06/11/2018 Date Data Arrived at EDR: 06/13/2018 Date Made Active in Reports: 07/18/2018

Number of Days to Update: 35

Source: State Water Resources Control Board

Telephone: 866-480-1028 Last EDR Contact: 12/12/2018

Next Scheduled EDR Contact: 12/24/2018 Data Release Frequency: Varies

#### CERS: CalEPA Regulated Site Portal Data

The CalEPA Regulated Site Portal database combines data about environmentally regulated sites and facilities in California into a single database. It combines data from a variety of state and federal databases, and provides an overview of regulated activities across the spectrum of environmental programs for any given location in California. These activities include hazardous materials and waste, state and federal cleanups, impacted ground and surface waters, and toxic materials

Date of Government Version: 07/23/2018 Date Data Arrived at EDR: 07/25/2018 Date Made Active in Reports: 09/05/2018

Number of Days to Update: 42

PROJECT: Project Sites (GEOTRACKER)

Projects sites

Date of Government Version: 06/11/2018 Date Data Arrived at EDR: 06/13/2018 Date Made Active in Reports: 07/18/2018

Number of Days to Update: 35

Source: California Environmental Protection Agency

Telephone: 916-323-2514 Last EDR Contact: 07/25/2018

Next Scheduled EDR Contact: 11/05/2018

Data Release Frequency: Varies

Source: State Water Resources Control Board

Telephone: 866-480-1028 Last EDR Contact: 12/12/2018

Next Scheduled EDR Contact: 12/24/2018

Data Release Frequency: Varies

### **EDR HIGH RISK HISTORICAL RECORDS**

#### **EDR Exclusive Records**

EDR MGP: EDR Proprietary Manufactured Gas Plants

The EDR Proprietary Manufactured Gas Plant Database includes records of coal gas manufactured gas plants) compiled by EDR's researchers. Manufactured gas sites were used in the United Sta 1800's to 1950's from' to produce a gas that could be distributed and used as fuel. These plants used rosin, al, or a mixture of coal, oil, and water that also produced a significant amount of waste. Many of the gas production, such as coal tar (oily waste containing volatile and non-volatile chemicals), sludges, ils and other compounds are potentially hazardous to human health and the environment. The by ct from this process was frequently disposed of directly at the plant site and can remain or spread slowly, atinuous source of soil and groundwater contamination.

Date of Government Version: N/A Date Data Arrived at EDR: N/A Date Made Active in Reports: N/A Number of Days to Update: N/A

Source: EDR Telephone: N Last EDR Contact: N

cheduled ED ontact: N/A

Release Frequency: No Update Planned

EDR Hist Auto: EDR Exclusive Historical Auto Stations

directories and has collected listings of potential EDR has searched selected national collection of bu gas station/filling station/service station sites that were a vallable to EDR researchers. EDR's review was limited to those categories of sources that might ininion, include gas station/filling station/service station establishments. The categories reviewed included, but were not limited to gas, gas station, gasoline station, filling station, auto, automobile repair, auto service station, service station, etc. This database falls within a category of information EDR classifies s "High Risk Historical Records", or HRHR. EDR's HRHR effort presents unique and sometimes proprie ary data about past sites and operations that typically create environmental concerns, but may not show up in cu rent g erna ent records searches.

Date of Government Version: Date Data Arrived at EDR: N/A Date Made Active in Reports

Number of Days to Update: N/A

Source: EDR, Inc. Telephone: N/A Last EDR Contact: N/A

Next Scheduled EDR Contact: N/A Data Release Frequency: Varies

EDR Hist Cleaner: EDR Exclusive Historical Cleaners

EDR has searched selected national collections of business directories and has collected listings of potential dry cleaner sites that were available to EDR researchers. EDR's review was limited to those categories of sources that might, in EDR's opinion, include dry cleaning establishments. The categories reviewed included, but were not limited to dry cleaners, cleaners, laundry, laundromat, cleaning/laundry, wash & dry etc. This database falls within a category of information EDR classifies as "High Risk Historical Records", or HRHR. EDR's HRHR effort presents unique and sometimes proprietary data about past sites and operations that typically create environmental concerns, but may not show up in current government records searches.

Date of Government Version: N/A
Date Data Arrived at EDR: N/A
Date Made Active in Reports: N/A
Number of Days to Update: N/A

Source: EDR, Inc. Telephone: N/A Last EDR Contact: N/A

Next Scheduled EDR Contact: N/A Data Release Frequency: Varies

#### **EDR RECOVERED GOVERNMENT ARCHIVES**

#### **Exclusive Recovered Govt. Archives**

RGA LF: Recovered Government Archive Solid Waste Facilities List

The EDR Recovered Government Archive Landfill database provides a list of landfills derived from historical databases and includes many records that no longer appear in current government lists. Compiled from Records formerly available from the Department of Resources Recycling and Recovery in California.

Date of Government Version: N/A
Date Data Arrived at EDR: 07/01/2013
Date Made Active in Reports: 01/13/2014
Number of Days to Update: 196

Source: Department of Resources Recycling and Recovery Telephone: N/A

Last EDR Contact: 06/01/2012 Next Scheduled EDR Contact: N/A Data Release Frequency: Varies

RGA LUST: Recovered Government Archive Leaking Underground Storage Tank

The EDR Recovered Government Archive Leaking Underground Storage Tank database provides a list of LUST incidents derived from historical databases and includes many records that no longer appear in current government lists. Compiled from Records formerly available from the State Water Resources Control Board in California.

Date of Government Version: N/A
Date Data Arrived at EDR: 07/01/2013
Date Made Active in Reports: 12/30/2013
Number of Days to Update: 182

Source: State Water Resources Control Board

Telephone: N/A
Last EDR Contact: 06/01/2012
Next Scheduled EDR Contact: N
Data Release Frequency: Varies

### **COUNTY RECORDS**

### ALAMEDA COUNTY:

CS ALAMEDA: Contaminated Sites

A listing of contaminated sites overseen by the Toxic Release Program (oil and groundwater contamination from chemical releases and spills) and the Leaking Underground Storage Tank Program (soil and ground water contamination from leaking petroleum USTs).

Date of Government Version: 08/03/2011 Date Data Arrived at EDR: 08/06/2018 Date Made Active in Reports: 09/05/2011 Number of Days to Update: 30

Source: Alameda County Environmental Health Services

Telephone: 510-567-6700 Last EDR Contact: 10/05/2018

Next Scheduled EDR Contact: 01/21/2019 Data Release Frequency: Semi-Annually

UST ALAMEDA: Underground Tanks

Number of Days to Update: 63

Underground storage tank sites located in Alameda county.

Date of Government Version: 07/06/2018 Date Data Arrived at EDR: 07/10/2018 Date Made Active in Reports: 09/11/2018

Source: Alameda County Environmental Health Services

Telephone: 510-567-6700 Last EDR Contact: 10/05/2018

Next Scheduled EDR Contact: 04/24/2047 Data Release Frequency: Semi-Annually

AMADOR COUNTY:

CUPA AMADOR: CUPA Facility List

Cupa Facility List

Date of Government Version: 07/01/2018 Date Data Arrived at EDR: 07/24/2018 Date Made Active in Reports: 08/20/2018

Number of Days to Update: 27

Source: Amador County Environmental Health

Telephone: 209-223-6439 Last EDR Contact: 08/29/2018

Next Scheduled EDR Contact: 12/17/2018

Data Release Frequency: Varies

#### **BUTTE COUNTY:**

CUPA BUTTE: CUPA Facility Listing

Cupa facility list.

Date of Government Version: 04/21/2017 Date Data Arrived at EDR: 04/25/2017 Date Made Active in Reports: 08/09/2017

Number of Days to Update: 106

Source: Public Health Department Telephone: 530-538-7149 Last EDR Contact: 10/05/2018

Next Scheduled EDR Contact: 01/21/2019
Data Release Frequency: No Update Planned

#### CALVERAS COUNTY:

CUPA CALVERAS: CUPA Facility Listing

Cupa Facility Listing

Date of Government Version: 08/02/2018 Date Data Arrived at EDR: 08/06/2018 Date Made Active in Reports: 08/20/2018

Number of Days to Update: 14

Source: Calveras County Environmental Health

Telephone: 209-754-6399 Last EDR Contact: 09/24/2018

Next Scheduled EDR Contact: 01/07/2019
Data Release Frequency: Quarterly

#### COLUSA COUNTY:

CUPA COLUSA: CUPA Facility List

Cupa facility list.

Date of Government Version: 05/21/2018
Date Data Arrived at EDR: 05/24/2018
Date Made Active in Reports 07/13/2018

Number of Days to Update: 50

Source: Health & Human Services Telephone: 530-458-0396 Last EDR Contact: 08/17/2018

Next Scheduled EDR Contact: 11/19/2018 Data Release Frequency: Semi-Annually

### CONTRA COSTA COUNTY:

SL CONTRA COSTA: Site List

List includes sites from the underground tank, hazardous waste generator and business plan/2185 programs.

Date of Government Version: 08/20/2018 Date Data Arrived at EDR: 08/21/2018 Date Made Active in Reports: 09/11/2018

Number of Days to Update: 21

Source: Contra Costa Health Services Department

Telephone: 925-646-2286 Last EDR Contact: 07/30/2018

Next Scheduled EDR Contact: 11/12/2018 Data Release Frequency: Semi-Annually

## DEL NORTE COUNTY:

CUPA DEL NORTE: CUPA Facility List

Cupa Facility list

Date of Government Version: 04/27/2018 Date Data Arrived at EDR: 05/02/2018 Date Made Active in Reports: 06/15/2018

Number of Days to Update: 44

Source: Del Norte County Environmental Health Division

Telephone: 707-465-0426 Last EDR Contact: 07/24/2018

Next Scheduled EDR Contact: 11/12/2018

Data Release Frequency: Varies

#### EL DORADO COUNTY:

CUPA EL DORADO: CUPA Facility List CUPA facility list.

Date of Government Version: 09/04/2018 Date Data Arrived at EDR: 09/05/2018 Date Made Active in Reports: 09/18/2018

Number of Days to Update: 13

Source: El Dorado County Environmental Management Department

Telephone: 530-621-6623 Last EDR Contact: 07/30/2018

Next Scheduled EDR Contact: 11/12/2018
Data Release Frequency: Varies

#### FRESNO COUNTY:

CUPA FRESNO: CUPA Resources List

Certified Unified Program Agency. CUPA's are responsible for implementing a unified hazardous materials and hazardous waste management regulatory program. The agency provides oversight of businesses that deal with hazardous materials, operate underground storage tanks or aboveground storage tanks.

Date of Government Version: 07/11/2018 Date Data Arrived at EDR: 07/17/2018 Date Made Active in Reports: 08/30/2018

Number of Days to Update: 44

Source: Dept of Community Health Telephone: 559-445 3271 Last EDR Contact: 10/0 2019

Next Scheduled EDR Contact: 01/14/2019 Data Release Frequency: Semi-Annually

## GLENN COUNTY:

CUPA GLENN: CUPA Facility List

Cupa facility list

Date of Government Version 01/22/2010 Date Data Arrived at EDR: 01/24/2018 Date Made Active in Reports: 03/14/201

Number of Days to Update: 4

Source: Glenn County Air Pollution Control District

Telephone: 830-934-6500 Last EDR Contact: 07/17/2018

Next Scheduled EDR Contact: 11/05/2018 Data Release Frequency: Varies

## HUMBOLDT COUNTY:

CUPA HUMBOLDT: CUPA Facility List

CUPA facility list.

Date of Government Version: 07/11/2018 Date Data Arrived at EDR: 07/13/2018 Date Made Active in Reports: 08/22/2018

Number of Days to Update: 40

Source: Humboldt County Environmental Health

Telephone: N/A

Last EDR Contact: 08/20/2018

Next Scheduled EDR Contact: 12/03/2018 Data Release Frequency: Semi-Annually

### IMPERIAL COUNTY:

CUPA IMPERIAL: CUPA Facility List

Cupa facility list.

Date of Government Version: 07/17/2018 Date Data Arrived at EDR: 07/24/2018 Date Made Active in Reports: 09/05/2018

Number of Days to Update: 43

Source: San Diego Border Field Office

Telephone: 760-339-2777 Last EDR Contact: 07/17/2018

Next Scheduled EDR Contact: 11/05/2018 Data Release Frequency: Varies

INYO COUNTY:

CUPA INYO: CUPA Facility List

Cupa facility list.

Date of Government Version: 04/02/2018 Date Data Arrived at EDR: 04/03/2018 Date Made Active in Reports: 06/14/2018

Number of Days to Update: 72

Source: Inyo County Environmental Health Services

Telephone: 760-878-0238 Last EDR Contact: 10/01/2018

Next Scheduled EDR Contact: 12/03/2018 Data Release Frequency: Varies

KERN COUNTY:

UST KERN: Underground Storage Tank Sites & Tank Listing

Kern County Sites and Tanks Listing.

Date of Government Version: 07/20/2018 Date Data Arrived at EDR: 07/25/2018 Date Made Active in Reports: 09/12/2018

Number of Days to Update: 49

Source: Kern County nt Health Services Department ovironm

Telephone: 66 Last EDR Contact: 0

ect: 11/19/2018 Next Scheduled EDF Release Frequ

KINGS COUNTY:

CUPA KINGS: CUPA Facility List

A listing of sites included in the county ied Unified Program Agency database. California's Secretary for Environmental Protection established the unified hazardous materials and hazardous waste regulatory program as required by chapter 6.11 of the ifornic Health and Safety Code. The Unified Program consolidates the administration, permits, inspections, and enforcement

Date of Government Version: Date Data Arrived at EDR Date Made Active in Reports

Number of Days to Update: 25

Source: Kings County Department of Public Health

Telephone: 559-584-1411 Last EDR Contact: 08/17/2018

Next Scheduled EDR Contact: 12/03/2018 Data Release Frequency: Varies

LAKE COUNTY:

CUPA LAKE: CUPA Facility List

Cupa facility list

Date of Government Version: 08/08/2018 Date Data Arrived at EDR: 08/09/2018 Date Made Active in Reports: 08/22/2018

Number of Days to Update: 13

Source: Lake County Environmental Health

Telephone: 707-263-1164 Last EDR Contact: 07/16/2018

Next Scheduled EDR Contact: 10/29/2018

Data Release Frequency: Varies

LASSEN COUNTY:

CUPA LASSEN: CUPA Facility List

Cupa facility list

Date of Government Version: 07/27/2018 Date Data Arrived at EDR: 08/06/2018 Date Made Active in Reports: 09/05/2018

Number of Days to Update: 30

Source: Lassen County Environmental Health

Telephone: 530-251-8528 Last EDR Contact: 08/01/2018

Next Scheduled EDR Contact: 11/05/2018 Data Release Frequency: Varies

LOS ANGELES COUNTY:

AOCONCERN: San Gabriel Valley Areas of Concern

San Gabriel Valley areas where VOC contamination is at or above the MCL as designated by region 9 EPA office.

Date of Government Version: 03/30/2009 Date Data Arrived at EDR: 03/31/2009 Date Made Active in Reports: 10/23/2009

Number of Days to Update: 206

Source: EPA Region 9 Telephone: 415-972-3178 Last EDR Contact: 09/17/2018

Next Scheduled EDR Contact: 12/31/2018

Data Release Frequency: No Update Planned

HMS LOS ANGELES: HMS: Street Number List

Industrial Waste and Underground Storage Tank Sites.

Date of Government Version: 07/02/2018 Date Data Arrived at EDR: 07/13/2018 Date Made Active in Reports: 09/10/2018

Number of Days to Update: 59

Source: Department of Public Works

Telephone: 626-458-3517 Last EDR Contact: 10/05/201

Next Scheduled EDR Contact: 0 1/21/2019
Data Release Frequency Semi-Annually

LF LOS ANGELES: List of Solid Waste Facilities Solid Waste Facilities in Los Angeles County.

> Date of Government Version: 07/16/2018 Date Data Arrived at EDR: 07/18/2018 Date Made Active in Reports: 08/24/2018

Number of Days to Update: 37

Source: La County Department of Public Works

Telephone: 818-458-5185 Last EDR Contact: 07/18/2018

Next Scheduled EDR Contact: 10/29/2018

Data Release Frequency: Varies

LF LOS ANGELES CITY: City of Los Angeles Landfills

Landfills owned and maintained by the City of Los Angeles.

Date of Government Version, 01/01/2018
Date Data Arrived at EDR, 05/0, 2018
Date Made Active in Reports 05/14/2018

Number of Days to Update: 13

Source: Engineering & Construction Division

Telephone: 213-473-7869 Last EDR Contact: 07/11/2018

Next Scheduled EDR Contact: 10/29/2018 Data Release Frequency: Varies

SITE MIT LOS ANGELES: Site Mitigation List

Industrial sites that have had some sort of spill or complaint.

Date of Government Version: 04/01/2018 Date Data Arrived at EDR: 04/17/2018 Date Made Active in Reports: 06/19/2018

Number of Days to Update: 63

Source: Community Health Services Telephone: 323-890-7806 Last EDR Contact: 07/20/2018

Next Scheduled EDR Contact: 10/29/2018 Data Release Frequency: Annually

UST EL SEGUNDO: City of El Segundo Underground Storage Tank
Underground storage tank sites located in El Segundo city.

Date of Government Version: 01/21/2017 Date Data Arrived at EDR: 04/19/2017 Date Made Active in Reports: 05/10/2017

Number of Days to Update: 21

Source: City of El Segundo Fire Department

Telephone: 310-524-2236 Last EDR Contact: 07/11/2018

Next Scheduled EDR Contact: 10/29/2018 Data Release Frequency: Semi-Annually

UST LONG BEACH: City of Long Beach Underground Storage Tank
Underground storage tank sites located in the city of Long Beach.

Date of Government Version: 03/09/2017 Date Data Arrived at EDR: 03/10/2017 Date Made Active in Reports: 05/03/2017

Number of Days to Update: 54

Source: City of Long Beach Fire Department

Telephone: 562-570-2563 Last EDR Contact: 07/17/2018

Next Scheduled EDR Contact: 11/05/2018 Data Release Frequency: Annually

UST TORRANCE: City of Torrance Underground Storage Tank
Underground storage tank sites located in the city of Torrance.

Date of Government Version: 01/04/2018 Date Data Arrived at EDR: 01/05/2018 Date Made Active in Reports: 01/18/2018

Number of Days to Update: 13

Source: City of Torrance Fire Department

Telephone: 310-618-2973 Last EDR Contact: 10/05/2018

Next Scheduled EDR Contact: 10/22/2018 Data Release Frequency: Semi-Annually

#### MADERA COUNTY:

CUPA MADERA: CUPA Facility List

A listing of sites included in the county's Certified Unified Program Agency tratabase. California's Secretary for Environmental Protection established the unified hazardous materials and hazardous waste regulatory program as required by chapter 6.11 of the California Health and Safety Code. The Unified Program consolidates the administration, permits, inspections, and enforcement activities.

Date of Government Version: 08/30/2018 Date Data Arrived at EDR: 09/04/2018 Date Made Active in Reports: 09/19/2018

Number of Days to Update: 15

Source: Madera County Environmental Health

Telephone: 559-675-7823 Last EDR Contact: 08/17/2018

Next Scheduled EDR Contact: 12/03/2018
Data Release Frequency: Varies

### MARIN COUNTY:

UST MARIN: Underground Storage Tank Sites Currently permitted USTs in Marin County

> Date of Government Version: 0 11/2018 Date Data Arrived at EDR: 07/17/2018 Date Made Active in Reports: 09/12/2018

Number of Days to Update: 57

Source: Public Works Department Waste Management

Telephone: 415-473-6647 Last EDR Contact: 10/01/2018

Next Scheduled EDR Contact: 01/14/2019 Data Release Frequency: Semi-Annually

## MERCED COUNTY:

CUPA MERCED: CUPA Facility List CUPA facility list.

Date of Government Version: 08/29/2018 Date Data Arrived at EDR: 08/31/2018 Date Made Active in Reports: 09/19/2018

Number of Days to Update: 19

Source: Merced County Environmental Health

Telephone: 209-381-1094 Last EDR Contact: 08/29/2018

Next Scheduled EDR Contact: 12/03/2018

Data Release Frequency: Varies

### MONO COUNTY:

CUPA MONO: CUPA Facility List CUPA Facility List

> Date of Government Version: 07/18/2018 Date Data Arrived at EDR: 09/04/2018 Date Made Active in Reports: 09/19/2018

Number of Days to Update: 15

Source: Mono County Health Department

Telephone: 760-932-5580 Last EDR Contact: 08/24/2018

Next Scheduled EDR Contact: 12/10/2018 Data Release Frequency: Varies

#### MONTEREY COUNTY:

CUPA MONTEREY: CUPA Facility Listing

CUPA Program listing from the Environmental Health Division.

Date of Government Version: 07/30/2018 Date Data Arrived at EDR: 08/02/2018 Date Made Active in Reports: 09/05/2018

Number of Days to Update: 34

Source: Monterey County Health Department

Telephone: 831-796-1297 Last EDR Contact: 10/01/2018

Next Scheduled EDR Contact: 01/14/2019
Data Release Frequency: Varies

#### NAPA COUNTY:

LUST NAPA: Sites With Reported Contamination

A listing of leaking underground storage tank sites located in Napa county.

Date of Government Version: 01/09/2017 Date Data Arrived at EDR: 01/11/2017 Date Made Active in Reports: 03/02/2017

Number of Days to Update: 50

Source: Napa County Department of Environmental Management

Telephone: 707-253-4269 Last EDR Contact: 08/24/2018

Next Scheduled EDR Contact: 12/10/2018

Data Release Frequency: No Update Planned

UST NAPA: Closed and Operating Underground Storage Tank Sites

Underground storage tank sites located in Napa count

Date of Government Version: 08/27/2018
Date Data Arrived at EDR: 08/28/2018
Date Made Active in Reports: 10/03/2018

Number of Days to Update: 36

Source: Napa County Department of Environmental Management

Telephone: 707-253-4269 Last EDR Contact: 08/24/2018

Next Scheduled EDR Contact: 12/10/2018

Data Release Frequency: No Update Planned

## NEVADA COUNTY:

CUPA NEVADA: CUPA Facility List CUPA facility list.

Date of Government Version: 07/31/2018 Date Data Arrived at EDR: 08/02/2018 Date Made Active in Reports: 09/05/2018

Number of Days to Update: 34

Source: Community Development Agency

Telephone: 530-265-1467 Last EDR Contact: 07/24/2018

Next Scheduled EDR Contact: 11/12/2018 Data Release Frequency: Varies

## ORANGE COUNTY:

IND\_SITE ORANGE: List of Industrial Site Cleanups

Petroleum and non-petroleum spills.

Date of Government Version: 07/13/2018 Date Data Arrived at EDR: 08/08/2018 Date Made Active in Reports: 09/10/2018

Number of Days to Update: 33

Source: Health Care Agency Telephone: 714-834-3446 Last EDR Contact: 05/07/2018

Next Scheduled EDR Contact: 11/19/2018 Data Release Frequency: Annually

LUST ORANGE: List of Underground Storage Tank Cleanups Orange County Underground Storage Tank Cleanups (LUST).

Date of Government Version: 07/13/2018 Date Data Arrived at EDR: 08/08/2018 Date Made Active in Reports: 09/10/2018

Number of Days to Update: 33

Source: Health Care Agency Telephone: 714-834-3446 Last EDR Contact: 08/03/2018

Next Scheduled EDR Contact: 11/19/2018 Data Release Frequency: Quarterly

UST ORANGE: List of Underground Storage Tank Facilities
Orange County Underground Storage Tank Facilities (UST).

Date of Government Version: 07/13/2018
Date Data Arrived at EDR: 08/06/2018
Date Made Active in Reports: 09/12/2018

Number of Days to Update: 37

Source: Health Care Agency Telephone: 714-834-3446 Last EDR Contact: 08/06/2018 Next Scheduled EDR Contact: 11/19/2018 Data Release Frequency: Quarterly

### PLACER COUNTY:

MS PLACER: Master List of Facilities

List includes aboveground tanks, underground tanks and cleanup sites

Date of Government Version: 09/04/2018 Date Data Arrived at EDR: 09/06/2018 Date Made Active in Reports: 10/03/2018

Number of Days to Update: 27

Source: Placer County Health and Human Services

Telephone: 530-745-2363 Last EDR Contact: 08/29/2018

Next Scheduled EDR Contact: 12/17/2018
Data Release Frequency: Semi-Annually

## PLUMAS COUNTY:

CUPA PLUMAS: CUPA Facility List
Plumas County CUPA Program facilities

Date of Government Version: 07/19/2018
Date Data Arrived at EDR: 07/25/2018
Date Made Active in Reports: 09/05/2018

Number of Days to Update: 42

Source: Plumas County Environmental Health

Telephone: 530-283-6355 Last EDR Contact: 07/17/2018

Next Scheduled EDR Contact: 11/05/2018 Data Release Frequency: Varies

#### RIVERSIDE COUNTY:

LUST RIVERSIDE: Listing of Underground Tank Cleanup Sites Riverside County Underground Storage Tank Cleanup Sites (LUST).

Date of Government Version: 07/09/2018 Date Data Arrived at EDR: 07/13/2018 Date Made Active in Reports: 08/24/2018

Number of Days to Update: 42

Source: Department of Environmental Health

Telephone: 951-358-5055 Last EDR Contact: 09/17/2018

Next Scheduled EDR Contact: 12/31/2018 Data Release Frequency: Quarterly

UST RIVERSIDE: Underground Storage Tank Tank List

Underground storage tank sites located in Riverside county.

Date of Government Version: 07/09/2018 Date Data Arrived at EDR: 07/13/2018 Date Made Active in Reports: 09/12/2018

Number of Days to Update: 61

Source: Department of Environmental Health

Telephone: 951-358-5055 Last EDR Contact: 09/17/2018

Next Scheduled EDR Contact: 12/31/2018 Data Release Frequency: Quarterly

#### SACRAMENTO COUNTY:

CS SACRAMENTO: Toxic Site Clean-Up List

List of sites where unauthorized releases of potentially hazardous materials have occurred.

Date of Government Version: 05/07/2018 Date Data Arrived at EDR: 07/03/2018 Date Made Active in Reports: 08/13/2018

Number of Days to Update: 41

Source: Sacramento County Environmental Management

Telephone: 916-875-8406 Last EDR Contact: 10/02/2018

Next Scheduled EDR Contact: 01/14/2019 Data Release Frequency: Quarterly

ML SACRAMENTO: Master Hazardous Materials Facility List

Any business that has hazardous materials on site - hazardous material storage nd storage tanks, waste generators.

Date of Government Version: 05/14/2018 Date Data Arrived at EDR: 07/03/2018 Date Made Active in Reports: 08/13/2018

Number of Days to Update: 41

Source: Sacramento mental Management Enviro

an Benito County Environmental Health

Telephone: 916-875-Last EDR Contact: 10 2/2018 Next Schedule

Data Release Frequ

#### SAN BENITO COUNTY:

CUPA SAN BENITO: CUPA Facility List

Cupa facility list

Date of Government Version: 08/07/2018 Date Data Arrived at EDR: 08/09/2018 Date Made Active in Reports: 09/05/2018

Number of Days to Update: 27

hone: N/A Last EDR Contact: 08/01/2018

> Next Scheduled EDR Contact: 11/19/2018 Data Release Frequency: Varies

### SAN BERNARDINO COUNTY:

PERMITS SAN BERNARDINO: Hazardous Material Permits

This listing includes underground storage tanks, medical waste handlers/generators, hazardous materials handlers, hazardous waste generators, and waste oil generators/handlers.

Date of Government Version: 07/27/2018 Date Data Arrived at EDR: 07/31/2018 Date Made Active in Reports: 09/10/2018

Number of Days to Update: 41

Source: San Bernardino County Fire Department Hazardous Materials Division

Telephone: 909-387-3041 Last EDR Contact: 07/24/2018

Next Scheduled EDR Contact: 11/19/2018 Data Release Frequency: Quarterly

#### SAN DIEGO COUNTY:

#### HMMD SAN DIEGO: Hazardous Materials Management Division Database

The database includes: HE58 - This report contains the business name, site address, business phone number, establishment 'H' permit number, type of permit, and the business status. HE17 - In addition to providing the same information provided in the HE58 listing, HE17 provides inspection dates, violations received by the establishment, hazardous waste generated, the quantity, method of storage, treatment/disposal of waste and the hauler, and information on underground storage tanks. Unauthorized Release List - Includes a summary of environmental contamination cases in San Diego County (underground tank cases, non-tank cases, groundwater contamination, and soil contamination are included.)

Date of Government Version: 06/04/2018 Date Data Arrived at EDR: 06/06/2018 Date Made Active in Reports: 07/17/2018

Number of Days to Update: 41

Source: Hazardous Materials Management Division

Telephone: 619-338-2268 Last EDR Contact: 09/06/2018

Next Scheduled EDR Contact: 12/17/2018 Data Release Frequency: Quarterly

# LF SAN DIEGO: Solid Waste Facilities

San Diego County Solid Waste Facilities.

Date of Government Version: 04/18/2018 Date Data Arrived at EDR: 04/24/2018 Date Made Active in Reports: 06/19/2018

Number of Days to Update: 56

Source: Department of Health Services

Telephone: 619-338-2209 Last EDR Contact: 07/17/2018

Next Scheduled EDR Contact: 11/05/2018
Data Release Frequency: Varies

#### SAN DIEGO CO LOP: Local Oversight Program Listing

A listing of all LOP release sites that are or were under the County of San Diego's jurisdiction. Included are closed or transferred cases, open cases, and cases that did not have a case type indicated. The cases without a case type are mostly complaints; however, some of them could be LOP cases.

Date of Government Version: 07/17/2018 Date Data Arrived at EDR: 07/24/2018 Date Made Active in Reports: 08/24/2018

Number of Days to Update: 31

Source: Department of Environmental Health

Telephone: 858-505-6874 Last FDR Contact: 07/17/2018

Next Scheduled EDR Contact: 11/05/2018
Data Release Frequency: Varies

### SAN DIEGO CO. SAM: Environmental Case Listing

The listing contains all underground tank release cases and projects pertaining to properties contaminated with hazardous substances that are actively under review by the Site Assessment and Mitigation Program.

Date of Government Version: 03/23/2010 Date Data Arrived at EDR: 06/15/2010 Date Made Active in Reports 07/09/2010

Number of Days to Update: 24

Source: San Diego County Department of Environmental Health

Telephone: 619-338-2371 Last EDR Contact: 08/29/2018

Next Scheduled EDR Contact: 12/17/2018

Data Release Frequency: No Update Planned

### SAN FRANCISCO COUNTY:

### LUST SAN FRANCISCO: Local Oversite Facilities

A listing of leaking underground storage tank sites located in San Francisco county.

Date of Government Version: 09/19/2008 Date Data Arrived at EDR: 09/19/2008 Date Made Active in Reports: 09/29/2008

Number of Days to Update: 10

Source: Department Of Public Health San Francisco County

Telephone: 415-252-3920 Last EDR Contact: 08/01/2018

Next Scheduled EDR Contact: 11/19/2018 Data Release Frequency: Quarterly

#### UST SAN FRANCISCO: Underground Storage Tank Information

Underground storage tank sites located in San Francisco county.

Date of Government Version: 09/17/2018 Date Data Arrived at EDR: 09/18/2018 Date Made Active in Reports: 10/03/2018

Number of Days to Update: 15

Source: Department of Public Health Telephone: 415-252-3920 Last EDR Contact: 08/01/2018

Next Scheduled EDR Contact: 11/19/2018 Data Release Frequency: Quarterly

#### SAN JOAQUIN COUNTY:

UST SAN JOAQUIN: San Joaquin Co. UST

A listing of underground storage tank locations in San Joaquin county.

Date of Government Version: 06/22/2018 Date Data Arrived at EDR: 06/26/2018 Date Made Active in Reports: 07/11/2018

Number of Days to Update: 15

Source: Environmental Health Department

Telephone: N/A

Last EDR Contact: 09/17/2018

Next Scheduled EDR Contact: 12/31/2018 Data Release Frequency: Semi-Annually

#### SAN LUIS OBISPO COUNTY:

CUPA SAN LUIS OBISPO: CUPA Facility List Cupa Facility List.

> Date of Government Version: 08/20/2018 Date Data Arrived at EDR: 08/21/2018 Date Made Active in Reports: 09/07/2018

Number of Days to Update: 17

Source: San Luis Obispo County P blic Health Department

Telephone: 805-781-Last EDR Contact: 08 7/2018 Next Scheduled 103/2018 Contact: 1

Data Release requ

#### SAN MATEO COUNTY:

BI SAN MATEO: Business Inventory

rdous waste generators, and underground storage tanks. List includes Hazardous Materials Business Plan,

Date of Government Version: 06/12/2018 Date Data Arrived at EDR: 06/15/201 Date Made Active in Reports: 08/06/20

Number of Days to Update: 52

n Mateo County Environmental Health Services Division

phone: 650-363-1921 Last EDR Contact: 09/10/2018

Next Scheduled EDR Contact: 12/24/2018 Data Release Frequency: Annually

LUST SAN MATEO: Fuel Leak List

A listing of leaking undergro tank sites located in San Mateo county.

12/2018 Date of Government Version: 06 Date Data Arrived at EDR: 06/15/2018 Date Made Active in Reports: 08/13/2018

Number of Days to Update: 59

Source: San Mateo County Environmental Health Services Division

Telephone: 650-363-1921 Last EDR Contact: 09/10/2018

Next Scheduled EDR Contact: 12/24/2018 Data Release Frequency: Semi-Annually

## SANTA BARBARA COUNTY:

CUPA SANTA BARBARA: CUPA Facility Listing

CUPA Program Listing from the Environmental Health Services division.

Date of Government Version: 09/08/2011 Date Data Arrived at EDR: 09/09/2011 Date Made Active in Reports: 10/07/2011

Number of Days to Update: 28

Source: Santa Barbara County Public Health Department

Telephone: 805-686-8167 Last EDR Contact: 08/17/2018

Next Scheduled EDR Contact: 12/03/2018

Data Release Frequency: Varies

### SANTA CLARA COUNTY:

CUPA SANTA CLARA: Cupa Facility List

Cupa facility list

Date of Government Version: 08/17/2018 Date Data Arrived at EDR: 08/22/2018 Date Made Active in Reports: 09/07/2018

Number of Days to Update: 16

Source: Department of Environmental Health

Telephone: 408-918-1973 Last EDR Contact: 08/17/2018

Next Scheduled EDR Contact: 12/03/2018 Data Release Frequency: Varies

HIST LUST SANTA CLARA: HIST LUST - Fuel Leak Site Activity Report

A listing of open and closed leaking underground storage tanks. This listing is no longer updated by the county.

Leaking underground storage tanks are now handled by the Department of Environmental Health.

Date of Government Version: 03/29/2005 Date Data Arrived at EDR: 03/30/2005 Date Made Active in Reports: 04/21/2005

Number of Days to Update: 22

Source: Santa Clara Valley Water District

Telephone: 408-265-2600 Last EDR Contact: 03/23/2009

Next Scheduled EDR Contact: 06/22/2009 Data Release Frequency: No Update Planned

LUST SANTA CLARA: LOP Listing

A listing of leaking underground storage tanks located in Santa Clara county.

Date of Government Version: 03/03/2014 Date Data Arrived at EDR: 03/05/2014 Date Made Active in Reports: 03/18/2014

Number of Days to Update: 13

Source: Department of Environmental Health Telephone: 408-918-3417

Last EDR Contact: 08/24/2018

Next Scheduled EDR Contact: 12/10/2011

Data Release Frequency: Armually

SAN JOSE HAZMAT: Hazardous Material Facilities

Hazardous material facilities, including underground storage tank sites

Date of Government Version: 08/01/2018 Date Data Arrived at EDR: 08/06/2018 Date Made Active in Reports: 09/11/2018

Number of Days to Update: 36

Source: City of San Jose Fire Department

Telephone: 408-535-7694 Last EDR Contact: 08/01/2018

Next Scheduled EDR Contact: 11/19/2018
Data Release Frequency: Annually

SANTA CRUZ COUNTY:

CUPA SANTA CRUZ: CUPA Facility List CUPA facility listing.

Date of Government Version: 0

Date Data Arrived at EDR: 02/22/2017
Date Made Active in Reports: 05/23/2017

Number of Days to Update: 90

Source: Santa Cruz County Environmental Health

Telephone: 831-464-2761 Last EDR Contact: 08/17/2018

Next Scheduled EDR Contact: 12/03/2018

Data Release Frequency: Varies

SHASTA COUNTY:

CUPA SHASTA: CUPA Facility List Cupa Facility List.

Date of Government Version: 06/15/2017 Date Data Arrived at EDR: 06/19/2017 Date Made Active in Reports: 08/09/2017

Number of Days to Update: 51

Source: Shasta County Department of Resource Management

Telephone: 530-225-5789 Last EDR Contact: 08/17/2018

Next Scheduled EDR Contact: 12/03/2018 Data Release Frequency: Varies

SOLANO COUNTY:

LUST SOLANO: Leaking Underground Storage Tanks

A listing of leaking underground storage tank sites located in Solano county.

Date of Government Version: 06/04/2018 Date Data Arrived at EDR: 06/08/2018 Date Made Active in Reports: 07/18/2018

Number of Days to Update: 40

Source: Solano County Department of Environmental Management

Telephone: 707-784-6770 Last EDR Contact: 08/29/2018

Next Scheduled EDR Contact: 12/17/2018 Data Release Frequency: Quarterly

UST SOLANO: Underground Storage Tanks

Underground storage tank sites located in Solano county.

Date of Government Version: 06/04/2018 Date Data Arrived at EDR: 06/12/2018 Date Made Active in Reports: 07/12/2018

Number of Days to Update: 30

Source: Solano County Department of Environmental Management

Telephone: 707-784-6770 Last EDR Contact: 08/29/2018

Next Scheduled EDR Contact: 12/17/2018 Data Release Frequency: Quarterly

SONOMA COUNTY:

CUPA SONOMA: Cupa Facility List

Cupa Facility list

Date of Government Version: 06/19/2018 Date Data Arrived at EDR: 06/26/2018 Date Made Active in Reports: 07/17/2018

Number of Days to Update: 21

Source: County of Sonoma Fire & Emergency Services Department

Telephone: 707-565-11

Last EDR Contact: 09/24/201

Next Scheduled EDR Contact: 01/07/2019
Data Release Frequency: Varies

LUST SONOMA: Leaking Underground Storage Tank Sites

A listing of leaking underground storage tank sites located in Sonoma county

Date of Government Version: 07/03/2018 Date Data Arrived at EDR: 07/10/2018 Date Made Active in Reports: 08/24/2018

Number of Days to Update: 45

Source: Department of Health Services

Telephone: 707-565-6565 Last EDR Contact: 09/24/2018

Next Scheduled EDR Contact: 01/07/2019
Data Release Frequency: Quarterly

STANISLAUS COUNTY:

CUPA STANISLAUS: CUPA Facility List

Cupa facility list

Date of Government Version: \( \) \(

Number of Days to Update: 8

Source: Stanislaus County Department of Ennvironmental Protection

Telephone: 209-525-6751 Last EDR Contact: 07/16/2018

Next Scheduled EDR Contact: 10/29/2018 Data Release Frequency: Varies

SUTTER COUNTY:

UST SUTTER: Underground Storage Tanks

Underground storage tank sites located in Sutter county.

Date of Government Version: 06/04/2018 Date Data Arrived at EDR: 06/08/2018 Date Made Active in Reports: 07/11/2018

Number of Days to Update: 33

Source: Sutter County Department of Agriculture

Telephone: 530-822-7500 Last EDR Contact: 09/17/2018

Next Scheduled EDR Contact: 12/17/2018 Data Release Frequency: Semi-Annually

TEHAMA COUNTY:

CUPA TEHAMA: CUPA Facility List

Cupa facilities

Date of Government Version: 07/17/2018 Date Data Arrived at EDR: 08/02/2018 Date Made Active in Reports: 09/07/2018

Number of Days to Update: 36

Source: Tehama County Department of Environmental Health

Telephone: 530-527-8020 Last EDR Contact: 08/01/2018

Next Scheduled EDR Contact: 11/19/2018 Data Release Frequency: Varies

TRINITY COUNTY:

CUPA TRINITY: CUPA Facility List

Cupa facility list

Date of Government Version: 07/17/2018 Date Data Arrived at EDR: 07/24/2018 Date Made Active in Reports: 09/07/2018

Number of Days to Update: 45

Source: Department of Toxic Substances Control

Telephone: 760-352-0381 Last EDR Contact: 07/17/2018

Next Scheduled EDR Contact: 11/05/2018
Data Release Frequency: Varies

TULARE COUNTY:

CUPA TULARE: CUPA Facility List Cupa program facilities

> Date of Government Version: 09/13/2018 Date Data Arrived at EDR: 09/14/2018 Date Made Active in Reports: 09/19/2018

Number of Days to Update: 5

Source: Tulare County Environmental Health Services Division

Telephone: 559-624-7400 Last EDR Contact: 09/13/2018

Next Scheduled EDR Contact: 11/19/2018
Data Release Frequency: Varies

TUOLUMNE COUNTY:

CUPA TUOLUMNE: CUPA Facility List

Cupa facility list

Date of Government Version: 04/2 2018 Date Data Arrived at EDR: 04/25/2018 Date Made Active in Reports 06/25/2018

Number of Days to Update: 6

Source: Divison of Environmental Health

Telephone: 209-533-5633 Last EDR Contact: 07/17/2018

Next Scheduled EDR Contact: 11/05/2018 Data Release Frequency: Varies

VENTURA COUNTY:

BWT VENTURA: Business Plan, Hazardous Waste Producers, and Operating Underground Tanks

The BWT list indicates by site address whether the Environmental Health Division has Business Plan (B), Waste Producer (W), and/or Underground Tank (T) information.

Date of Government Version: 07/02/2018 Date Data Arrived at EDR: 07/26/2018 Date Made Active in Reports: 09/05/2018

Number of Days to Update: 41

Source: Ventura County Environmental Health Division

Telephone: 805-654-2813 Last EDR Contact: 07/23/2018

Next Scheduled EDR Contact: 11/05/2018 Data Release Frequency: Quarterly

LF VENTURA: Inventory of Illegal Abandoned and Inactive Sites

Ventura County Inventory of Closed, Illegal Abandoned, and Inactive Sites.

Date of Government Version: 12/01/2011 Date Data Arrived at EDR: 12/01/2011 Date Made Active in Reports: 01/19/2012

Number of Days to Update: 49

Source: Environmental Health Division

Telephone: 805-654-2813 Last EDR Contact: 10/01/2018

Next Scheduled EDR Contact: 01/14/2019 Data Release Frequency: Annually

LUST VENTURA: Listing of Underground Tank Cleanup Sites

Ventura County Underground Storage Tank Cleanup Sites (LUST).

Date of Government Version: 05/29/2008 Date Data Arrived at EDR: 06/24/2008 Date Made Active in Reports: 07/31/2008

Number of Days to Update: 37

Source: Environmental Health Division

Telephone: 805-654-2813 Last EDR Contact: 08/07/2018

Next Scheduled EDR Contact: 11/26/2018 Data Release Frequency: Quarterly

MED WASTE VENTURA: Medical Waste Program List

To protect public health and safety and the environment from potential exposure to disease causing agents, the Environmental Health Division Medical Waste Program regulates the generation, handling, storage, treatment and disposal of medical waste throughout the County.

Date of Government Version: 07/02/2018

Date Data Arrived at EDR: 07/26/2018

Date Made Active in Reports: 08/24/2018

Number of Days to Update: 29

Source: Ventura County Resource Management Agency

Telephone: 805-654-2813 Last EDR Contact: 07/23/2018

Next Scheduled EDR Contact: 11/05/2018

Data Release Frequency: Quarterly

UST VENTURA: Underground Tank Closed Sites List

Ventura County Operating Underground Storage Tank Sites (UST) Underground Tank Closed Sites List.

Date of Government Version: 09/04/2018 Date Data Arrived at EDR: 09/12/2018 Date Made Active in Reports: 10/04/2018

Number of Days to Update: 22

Source: Environmental Health Division

Telephone: 805-654-2813 Last EDR Contact: 09/12/2018

Next Scheduled EDR Contact: 12/24/2018
Data Release Frequency: Quarterly

## YOLO COUNTY:

UST YOLO: Underground Storage Tank Comprehensive Facility Report Underground storage tank sites located in No county.

Date of Government Version, 06/20/2010 Date Data Arrived at EDR: 07/08/2018 Date Made Active in Reports: 07/12/2011

Number of Days to Update: 9

Source: Yolo County Department of Health

Telephone: 530-666-8646 Last EDR Contact: 10/01/2018

Next Scheduled EDR Contact: 01/14/2019 Data Release Frequency: Annually

## YUBA COUNTY:

CUPA YUBA: CUPA Facility List CUPA facility listing for Yuba County.

> Date of Government Version: 05/10/2018 Date Data Arrived at EDR: 05/15/2018 Date Made Active in Reports: 06/15/2018

Number of Days to Update: 31

Source: Yuba County Environmental Health Department

Telephone: 530-749-7523 Last EDR Contact: 08/07/2018

Next Scheduled EDR Contact: 11/12/2018

Data Release Frequency: Varies

### OTHER DATABASE(S)

Depending on the geographic area covered by this report, the data provided in these specialty databases may or may not be complete. For example, the existence of wetlands information data in a specific report does not mean that all wetlands in the area covered by the report are included. Moreover, the absence of any reported wetlands information does not necessarily mean that wetlands do not exist in the area covered by the report.

CT MANIFEST: Hazardous Waste Manifest Data

Facility and manifest data. Manifest is a document that lists and tracks hazardous waste from the generator through transporters to a tsd facility.

Date of Government Version: 08/10/2018 Date Data Arrived at EDR: 08/10/2018 Date Made Active in Reports: 09/10/2018

Number of Days to Update: 31

Source: Department of Energy & Environmental Protection

Telephone: 860-424-3375 Last EDR Contact: 08/09/2018

Next Scheduled EDR Contact: 11/26/2018 Data Release Frequency: No Update Planned

NJ MANIFEST: Manifest Information Hazardous waste manifest information.

> Date of Government Version: 12/31/2017 Date Data Arrived at EDR: 07/13/2018 Date Made Active in Reports: 08/01/2018

Number of Days to Update: 19

Source: Department of Environmenta

Telephone: N/A

Last EDR Contact: 07/13/2018 Next Scheduled EDR Contag 10/22 Data Release Frequency: Annually

NY MANIFEST: Facility and Manifest Data

Manifest is a document that lists and tracks hazardous waste from the nerator hrough transporters to a TSD facility.

Date of Government Version: 07/01/2018 Date Data Arrived at EDR: 08/01/2018 Date Made Active in Reports: 08/31/2018

Number of Days to Update: 30

Source: Department of Environmental Conservation

Telephone: 518-402 /01/2018 DR Contact: 0

Scheduled EDR Contact: 11/12/2018 ease Frequency: Quarterly

PA MANIFEST: Manifest Information Hazardous waste manifest information

> Date of Government Version: 12/3 20 Date Data Arrived at EDR: 07/25/ Date Made Active in Reports: 09/25/20

Number of Days to Update:

Source: Department of Environmental Protection

Telephone: 717-783-8990 ast EDR Contact: 07/12/2018

Next Scheduled EDR Contact: 10/29/2018 Data Release Frequency: Annually

RI MANIFEST: Manifest information Hazardous waste manifest information

> Date of Government Version: 12/31/2017 Date Data Arrived at EDR: 02/23/2018 Date Made Active in Reports: 04/09/2018

Number of Days to Update: 45

Source: Department of Environmental Management

Telephone: 401-222-2797 Last EDR Contact: 08/21/2018

Next Scheduled EDR Contact: 12/03/2018 Data Release Frequency: Annually

WI MANIFEST: Manifest Information

Hazardous waste manifest information.

Date of Government Version: 12/31/2017 Date Data Arrived at EDR: 06/15/2018 Date Made Active in Reports: 07/09/2018

Number of Days to Update: 24

Source: Department of Natural Resources

Telephone: N/A

Last EDR Contact: 09/06/2018

Next Scheduled EDR Contact: 12/24/2018 Data Release Frequency: Annually

#### Oil/Gas Pipelines

Source: PennWell Corporation

Petroleum Bundle (Crude Oil, Refined Products, Petrochemicals, Gas Liquids (LPG/NGL), and Specialty Gases (Miscellaneous)) N = Natural Gas Bundle (Natural Gas, Gas Liquids (LPG/NGL), and Specialty Gases (Miscellaneous)). This map includes information copyrighted by PennWell Corporation. This information is provided on a best effort basis and PennWell Corporation does not guarantee its accuracy nor warrant its fitness for any particular purpose. Such information has been reprinted with the permission of PennWell.

#### Electric Power Transmission Line Data

Source: PennWell Corporation

This map includes information copyrighted by PennWell Corporation. This information is provided on a best effort basis and PennWell Corporation does not guarantee its accuracy nor warrant its fitness for any particular purpose. Such information has been reprinted with the permission of PennWell.

Sensitive Receptors: There are individuals deemed sensitive receptors due to their fragile immune systems and special sensitivity to environmental discharges. These sensitive receptors typically include the elderly, the sick, and children. While the location of all sensitive receptors cannot be determined, EDR indicates those buildings and facilities - schools, daycares, hospitals, medical centers, and nursing homes - where individuals who are sensitive receptors are likely to be located.

### AHA Hospitals:

Source: American Hospital Association, Inc.

Telephone: 312-280-5991

The database includes a listing of hospitals based on the American Hospital Association's annual survey of hospitals.

Medical Centers: Provider of Services Listing

Source: Centers for Medicare & Medicaid Services

Telephone: 410-786-3000

A listing of hospitals with Medicare provider number, produced by Centers of Medicare & Medicaid Services,

a federal agency within the U.S. Department of Health and Human Services

### **Nursing Homes**

Source: National Institutes of Health

Telephone: 301-594-6248

Information on Medicare and Medicaid certified nursing homes in the United States.

### **Public Schools**

Source: National Center for Education Statistics

Telephone: 202-502-7300

The National Center for Education Statistics' primary database on elementary

and secondary public education in the United States. It is a comprehensive, annual, national statistical database of all public elementary and secondary schools and school districts, which contains data that are

comparable across all states.

### Private Schools

Source: National Center for Education Statistics

Telephone: 202-502-7300

The National Center for Education Statistics' primary database on private school locations in the United States.

Daycare Centers: Licensed Facilities
Source: Department of Social Services

Telephone: 916-657-4041

Flood Zone Data: This data was obtained from the Federal Emergency Management Agency (FEMA). It depicts 100-year and 500-year flood zones as defined by FEMA. It includes the National Flood Hazard Layer (NFHL) which incorporates Flood Insurance Rate Map (FIRM) data and Q3 data from FEMA in areas not covered by NFHL.

Source: FEMA

Telephone: 877-336-2627

Date of Government Version: 2003, 2015

NWI: National Wetlands Inventory. This data, available in select counties across the country, was obtained by EDR in 2002, 2005 and 2010 from the U.S. Fish and Wildlife Service.

State Wetlands Data: Wetland Inventory Source: Department of Fish and Wildlife

Telephone: 916-445-0411

Current USGS 7.5 Minute Topographic Map Source: U.S. Geological Survey

## STREET AND ADDRESS INFORMATION

© 2015 TomTom North America, Inc. All rights reserved. This material is proprietary and the subject of copyright protection and other intellectual property rights owned by or licensed to Tele Atlas North America, Inc. The use of this material is subject to the terms of a license agreement. You will be held liable for any unauthorized copying or disclosure of this material.



# **GEOCHECK®- PHYSICAL SETTING SOURCE ADDENDUM**

#### **TARGET PROPERTY ADDRESS**

CALIFORNIA GRAND VILLAGES AT COTO DE CAZA VIA VENADO TRABUCO CANYON, CA 92679

### **TARGET PROPERTY COORDINATES**

Latitude (North): 33.623214 - 33° 37' 23.57" Longitude (West): 117.577332 - 117° 34' 38.40"

Universal Tranverse Mercator: Zone 11 UTM X (Meters): 446448.8 UTM Y (Meters): 3720336.2

Elevation: 863 ft. above sea level

### **USGS TOPOGRAPHIC MAP**

Target Property Map: 5636467 CANADA GOBERNADORA, CA

Version Date: 2012

North Map: 5636483 SANTIAGO PEAK, C

Version Date: 2012

EDR's GeoCheck Physical Setting Source Addendum is provided to assist the environmental professional in forming an opinion about the impact of potential contaminant migration.

Assessment of the impact of contaminant migration generally has two principle investigative components:

- 1. Groundwater flow direction, and
- 2. Groundwater flow velocity.

Groundwater flow direction may be impacted by surface topography, hydrology, hydrogeology, characteristics of the soil, and nearby wells. Groundwater flow velocity is generally impacted by the nature of the geologic strata.

## **GEOCHECK® - PHYSICAL SETTING SOURCE SUMMARY**

## **GROUNDWATER FLOW DIRECTION INFORMATION**

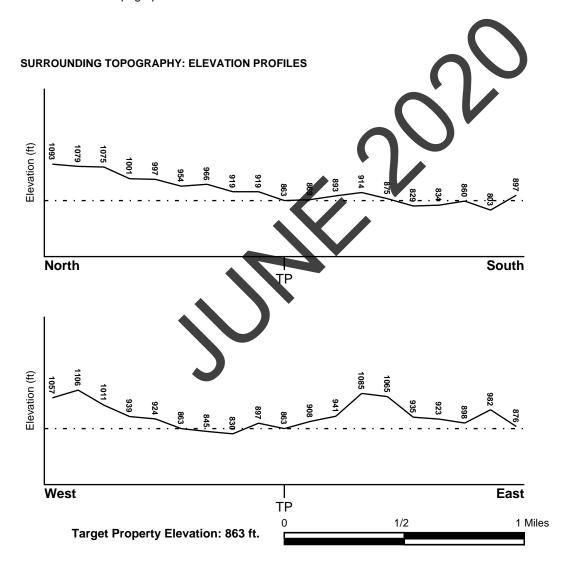
Groundwater flow direction for a particular site is best determined by a qualified environmental professional using site-specific well data. If such data is not reasonably ascertainable, it may be necessary to rely on other sources of information, such as surface topographic information, hydrologic information, hydrogeologic data collected on nearby properties, and regional groundwater flow information (from deep aquifers).

### **TOPOGRAPHIC INFORMATION**

Surface topography may be indicative of the direction of surficial groundwater flow. This information can be used to assist the environmental professional in forming an opinion about the impact of nearby contaminated properties or, should contamination exist on the target property, what downgradient sites might be impacted.

#### TARGET PROPERTY TOPOGRAPHY

General Topographic Gradient: General WSW



Source: Topography has been determined from the USGS 7.5' Digital Elevation Model and should be evaluated on a relative (not an absolute) basis. Relative elevation information between sites of close proximity should be field verified.

## GEOCHECK® - PHYSICAL SETTING SOURCE SUMMARY

### HYDROLOGIC INFORMATION

Surface water can act as a hydrologic barrier to groundwater flow. Such hydrologic information can be used to assist the environmental professional in forming an opinion about the impact of nearby contaminated properties or, should contamination exist on the target property, what downgradient sites might be impacted.

Refer to the Physical Setting Source Map following this summary for hydrologic information (major waterways and bodies of water).

#### **FEMA FLOOD ZONE**

Flood Plain Panel at Target Property

FEMA Source Type

06059C0452J

FEMA FIRM Flood data

Additional Panels in search area: FEMA Source Type

06059C0345JFEMA FIRM Flood data06059C0338JFEMA FIRM Flood data06059C0339JFEMA FIRM Flood data06059C0451JFEMA FIRM Flood data06059C0460JFEMA FIRM Flood data

**NATIONAL WETLAND INVENTORY** 

NWI Quad at Target Property
CANADA GOBERNADORA

NWI Electronic
Data Coverage
YES - refer to the

#### HYDROGEOLOGIC INFORMATION

Hydrogeologic information obtained by installation of wells on a specific site can often be an indicator of groundwater flow direction in the immediate area. Such hydrogeologic information can be used to assist the environmental professional in forming an opinion about the impact of nearby contaminated properties or, should contamination exist on the target property, what downgradient sites might be impacted.

and Detail Map

### Site-Specific Hydrogeological Data

Search Radius: 1.25 miles
Status: Not found

#### **AQUIFLOW®**

Search Radius: 1.000 Mile.

EDR has developed the AQUIFLOW Information System to provide data on the general direction of groundwater flow at specific points. EDR has reviewed reports submitted by environmental professionals to regulatory authorities at select sites and has extracted the date of the report, groundwater flow direction as determined hydrogeologically, and the depth to water table.

 MAP ID
 FROM TP
 GROUNDWATER FLOW

 Not Reported
 GROUNDWATER FLOW

### **GROUNDWATER FLOW VELOCITY INFORMATION**

Groundwater flow velocity information for a particular site is best determined by a qualified environmental professional using site specific geologic and soil strata data. If such data are not reasonably ascertainable, it may be necessary to rely on other sources of information, including geologic age identification, rock stratigraphic unit and soil characteristics data collected on nearby properties and regional soil information. In general, contaminant plumes move more quickly through sandy-gravelly types of soils than silty-clayey types of soils.

### GEOLOGIC INFORMATION IN GENERAL AREA OF TARGET PROPERTY

Geologic information can be used by the environmental professional in forming an opinion about the relative speed at which contaminant migration may be occurring.

#### **ROCK STRATIGRAPHIC UNIT**

#### **GEOLOGIC AGE IDENTIFICATION**

Era: Mesozoic Category: Stratified Sequence

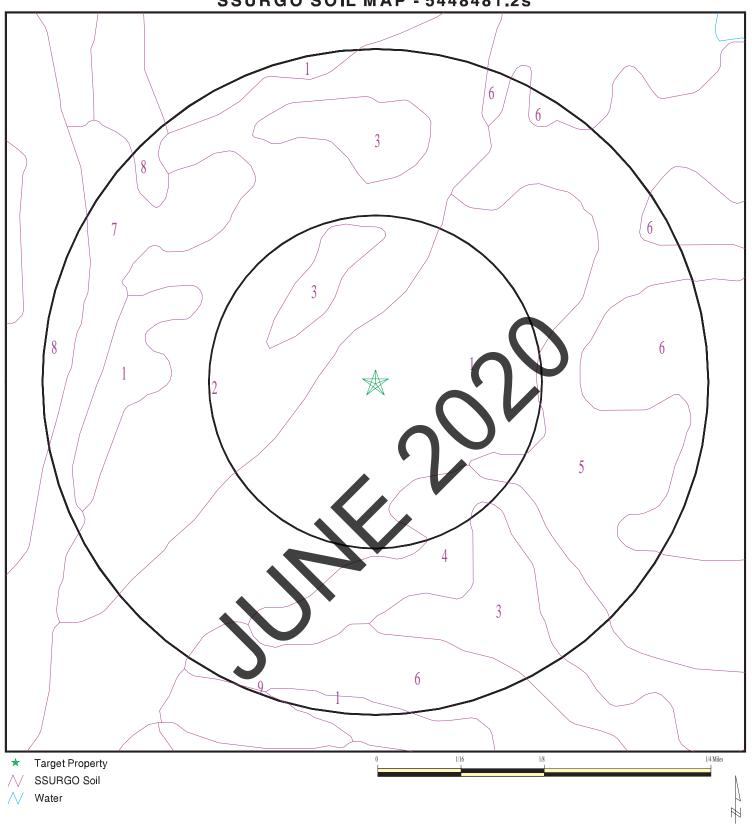
System: Cretaceous
Series: Upper Cretaceous

Code: uK (decoded above as Era, System & Series)

Geologic Age and Rock Stratigraphic Unit Source: P.G. Schruben, R.E. Arndt and W.J. Bawiec, Geology of the Conterminous U.S. at 1:2,500,000 Scale - a digital representation of the 1974 P.B. King and H.M. Beikman Map, USGS Digital Data Series DDS - 11 (1994).



# **SSURGO SOIL MAP - 5448481.2s**



SITE NAME: California Grand Villages At Coto De Caza ADDRESS: Via Venado

Trabuco Canyon CA 92679 LAT/LONG: 33.623214 / 117.577332

CLIENT: Group Delta Consultants
CONTACT: Elaine Horng
INQUIRY#: 5448481.2s
DATE: October 09, 2018 8:40 pm

### DOMINANT SOIL COMPOSITION IN GENERAL AREA OF TARGET PROPERTY

The U.S. Department of Agriculture's (USDA) Soil Conservation Service (SCS) leads the National Cooperative Soil Survey (NCSS) and is responsible for collecting, storing, maintaining and distributing soil survey information for privately owned lands in the United States. A soil map in a soil survey is a representation of soil patterns in a landscape. The following information is based on Soil Conservation Service SSURGO data.

Soil Map ID: 1

Soil Component Name: CAPISTRANO

Soil Surface Texture: sandy loam

Hydrologic Group: Class B - Moderate infiltration rates. Deep and moderately deep,

moderately well and well drained soils with moderately coarse

textures.

Soil Drainage Class: Well drained

Hydric Status: Not hydric

Corrosion Potential - Uncoated Steel: Low

Depth to Bedrock Min: > 0 inches

Depth to Watertable Min: > 0 inches

			Soil Laye	Information			
	Воц	ındary		Classi	fication	Saturated hydraulic	
Layer	Upper	Lower	Soil Texture Class	AASHTO Group	Unified Soil	conductivity micro m/sec	OUII I TOUGHTOIT
1	0 inches	27 inches	sandy loam	Granular materials (35 pct. or less passing No. 200), Silty, or Clayey Gravel and Sand.	COARSE-GRAINED SOILS, Sands, Sands with fines, Silty Sand.	Max: 42 Min: 14	Max: 7.3 Min: 5.6
2	27 inches	64 inches	ime sandy loam	Granular materials (35 pct. or less passing No. 200), Silty, or Clayey Gravel and Sand.	COARSE-GRAINED SOILS, Sands, Sands with fines, Silty Sand.	Max: 42 Min: 14	Max: 7.3 Min: 5.6

Soil Map ID: 2

Soil Component Name: MYFORD

Soil Surface Texture: sandy loam

Hydrologic Group: Class D - Very slow infiltration rates. Soils are clayey, have a high

water table, or are shallow to an impervious layer.

Soil Drainage Class: Moderately well drained

Hydric Status: Not hydric

Corrosion Potential - Uncoated Steel: High

Depth to Bedrock Min: > 0 inches

Depth to Watertable Min: > 0 inches

			Soil Layer	r Information	~   /		
	Boundary			Class	sification	Saturated hydraulic	
Layer	Upper	Lower	Soil Texture Class	AASHTO Group	Unified Soil	conductivity micro m/sec	
1	0 inches	7 inches	sandy loam	Granular materials (35 pct or less passing No. 200), Silty, or Clayey Gravel and Sand.	FINE-GRAINED SOILS, Silts and Clays (liquid limit less than 50%), Lean Clay. FINE-GRAINED SOILS, Silts and Clays (liquid limit less than 50%), silt.	Max: 14 Min: 4	Max: 6.5 Min: 6.1
2	7 inches	11 inches	sandy clay	Granular materials (35 pct. or less passing No. 200), Silty, or Clayey Gravel and Sand.	FINE-GRAINED SOILS, Silts and Clays (liquid limit less than 50%), Lean Clay. FINE-GRAINED SOILS, Silts and Clays (liquid limit less than 50%), silt.	Max: 14 Min: 4	Max: 6.5 Min: 6.1
3	11 inches	20 inches	sandy clay loam	Granular materials (35 pct. or less passing No. 200), Silty, or Clayey Gravel and Sand.	FINE-GRAINED SOILS, Silts and Clays (liquid limit less than 50%), Lean Clay. FINE-GRAINED SOILS, Silts and Clays (liquid limit less than 50%), silt.	Max: 14 Min: 4	Max: 6.5 Min: 6.1

			Soil Layer	Information			
	Bou	ındary		Classi	fication	Saturated hydraulic	
Layer	Upper	Lower	Soil Texture Class	AASHTO Group	Unified Soil	conductivity micro m/sec	Soil Reaction (pH)
4	20 inches	64 inches	sandy clay loam	Granular materials (35 pct. or less passing No. 200), Silty, or Clayey Gravel and Sand.	FINE-GRAINED SOILS, Silts and Clays (liquid limit less than 50%), Lean Clay. FINE-GRAINED SOILS, Silts and Clays (liquid limit less than 50%), silt	Max: 14 Min: 4	Max: 6.5 Min: 6.1
5	64 inches	79 inches	sandy loam	Granular materials (35 pct. or less passing No. 200), Silty, or Clayey Gravel and Sand.	FINE-GRAINED SOILS Sitts and Clays (fuuid Imit less than 50%), Lean Clay. RINE-GRAINED SOILS, Silts and Clays (liquid Imit less than 50%), silt.	Max: 14 Min: 4	Max: 6.5 Min: 6.1

Soil Map ID: 3

Soil Component Name:

Soil Surface Texture:

- Very slow infiltration rates. Soils are clayey, have a high Hydrologic Group:

Soil Drainage Class: Moderately well drained

Hydric Status: Not hydric

Corrosion Potential - Uncoated Steel: High

Depth to Bedrock Min: > 0 inches

Depth to Watertable Min: > 0 inches

# **GEOCHECK<sup>®</sup> - PHYSICAL SETTING SOURCE SUMMARY**

			Soil Laye	r Information			
	Bou	ındary		Classif	fication	Saturated hydraulic	
Layer	Upper	Lower	Soil Texture Class	AASHTO Group	Unified Soil	conductivity micro m/sec	Soil Reaction (pH)
1	0 inches	11 inches	sandy loam	Granular materials (35 pct. or less passing No. 200), Silty, or Clayey Gravel and Sand.	FINE-GRAINED SOILS, Silts and Clays (liquid limit less than 50%), Lean Clay. FINE-GRAINED SOILS, Silts and Clays (liquid limit less than 50%), silt	Max: 14 Min: 4	Max: 6.5 Min: 6.1
2	11 inches	18 inches	sandy clay	Granular materials (35 pct. or less passing No. 200), Silty, or Clayey Gravel and Sand.	FINE-GRAINED SOILS SITE and Clays (Iduid Imit less than 50%), Lean Clay. FINE-GRAINED SOILS, Sifts and Clays (liquid Imit less than 50%), silt.	Max: 14 Min: 4	Max: 6.5 Min: 6.1
3	18 inches	27 inches	sandy clay loam	Granular materials (35 pct or less passing No. 200), Sitry, or Clayey Gravel and Sand.	FINE-GRAINED SOILS, Silts and Clays (liquid limit less than 50%), Lean Clay. FINE-GRAINED SOILS, Silts and Clays (liquid limit less than 50%), silt.	Max: 14 Min: 4	Max: 6.5 Min: 6.1
4	27 inches	70 inches	sandy clay loam	Granular materials (35 pct. or less passing No. 200), Silty, or Clayey Gravel and Sand.	FINE-GRAINED SOILS, Silts and Clays (liquid limit less than 50%), Lean Clay. FINE-GRAINED SOILS, Silts and Clays (liquid limit less than 50%), silt.	Max: 14 Min: 4	Max: 6.5 Min: 6.1
5	70 inches	79 inches	sandy loam	Granular materials (35 pct. or less passing No. 200), Silty, or Clayey Gravel and Sand.	FINE-GRAINED SOILS, Silts and Clays (liquid limit less than 50%), Lean Clay. FINE-GRAINED SOILS, Silts and Clays (liquid limit less than 50%), silt.	Max: 14 Min: 4	Max: 6.5 Min: 6.1

Soil Map ID: 4

Soil Component Name: SOPER

Soil Surface Texture: loam

Hydrologic Group: Class C - Slow infiltration rates. Soils with layers impeding downward

movement of water, or soils with moderately fine or fine textures.

Soil Drainage Class: Well drained

Hydric Status: Not hydric

Corrosion Potential - Uncoated Steel: Moderate

Depth to Bedrock Min: > 0 inches

Depth to Watertable Min: > 0 inches

	Soil Layer Information										
	Вои	ındary		Classif	fication	Saturated hydraulic					
Layer	Upper	Lower	Soil Texture Class	AASHTO Group	Unified Soil	conductivity micro m/sec	Oon Neaction				
1	0 inches	9 inches	loam	Not reported	Not reported	Max: Min:	Max: Min:				
2	9 inches	29 inches	gravelly clay loam	Not reported	Not reported	Max: Min:	Max: Min:				
3	29 inches	33 inches	weathered bedrock	Not reported	Not reported	Max: Min:	Max: Min:				

Soil Map ID: 5

Soil Component Name: CAPISTRANO

Soil Surface Texture:

Hydrologic Group: Class B - Moderate infiltration rates. Deep and moderately deep,

moderately well and well drained soils with moderately coarse

textures.

Soil Drainage Class: Well drained

Hydric Status: Not hydric

Corrosion Potential - Uncoated Steel: Low

Depth to Bedrock Min: > 0 inches

Depth to Watertable Min: > 0 inches

			Soil Layer	Information			
	Воц	ındary	Soil Texture Class	Classi	fication	Saturated hydraulic	
Layer	Upper	Lower		AASHTO Group	Unified Soil	conductivity micro m/sec	Soil Reaction (pH)
1	0 inches	27 inches	sandy loam	Granular materials (35 pct. or less passing No. 200), Silty, or Clayey Gravel and Sand.	COARSE-GRAINED SOILS, Sands, Sands with fines, Silty Sand.	Max: 42 Min: 14	Max: 7.3 Min: 5.6
2	27 inches	64 inches	fine sandy loam	Granular materials (35 pct. or less passing No. 200), Silty, or Clayey Gravel and Sand.	COARSE-GRAINED SOILS, Sands, Sands with fines Silty Sand	Max: 42 Min: 14	Max: 7.3 Min: 5.6

Soil Map ID: 6

Soil Component Name: **CIENEBA** 

Soil Surface Texture: sandy loam

filtration rates. Soils with layers impeding downward ter of soils with moderately fine or fine textures. Hydrologic Group: Class C - Slow

movement of water

omewhat excessively drained Soil Drainage Class:

Hydric Status: Not hydric

Corrosion Potential - Uncoated Steel: Low

Depth to Bedrock Min: > 0 inches Depth to Watertable Min: > 0 inches

	Soil Layer Information											
	Boundary			Classification		Saturated hydraulic						
Layer	Upper	Lower	Soil Texture Class	AASHTO Group	Unified Soil	conductivity micro m/sec	Soil Reaction (pH)					
1	0 inches	7 inches	sandy loam	Silt-Clay Materials (more than 35 pct. passing No. 200), Silty Soils.	Not reported	Max: 0.42 Min: 0	Max: Min:					

	Soil Layer Information										
	Boundary			Classif	ication	Saturated hydraulic					
Layer	Upper	Lower	Soil Texture Class	AASHTO Group	Unified Soil	conductivity micro m/sec	Soil Reaction (pH)				
2	7 inches	11 inches	weathered bedrock	Silt-Clay Materials (more than 35 pct. passing No. 200), Silty Soils.	Not reported	Max: 0.42 Min: 0	Max: Min:				

Soil Map ID: 7

Soil Component Name: CORRALITOS

Soil Surface Texture: loamy sand

Hydrologic Group: Class A - High infiltration rates. Sails are deep, well drained to

excessively drained sands and gravels.

Soil Drainage Class: Hydric Status: Not hydric

Corrosion Potential - Uncoated Steel: High

Depth to Bedrock Min: > 0 inches

Depth to Watertable Min: > 122 inches

	Воц	undary		r Information Classi	fication	Saturated hydraulic conductivity micro m/sec	
Layer	Upper	Lower	Soil Texture Class	AASHTO Group	Unified Soil		
1	0 inches	9 inches	damy sand	Granular materials (35 pct. or less passing No. 200), Silty, or Clayey Gravel and Sand.	COARSE-GRAINED SOILS, Sands, Sands with fines, Silty Sand.	Max: 141 Min: 42	Max: 7.3 Min: 5.6
2	9 inches	40 inches	loamy sand	Granular materials (35 pct. or less passing No. 200), Silty, or Clayey Gravel and Sand.	COARSE-GRAINED SOILS, Sands, Sands with fines, Silty Sand.	Max: 141 Min: 42	Max: 7.3 Min: 5.6

	Soil Layer Information										
	Вои	ındary	Soil Texture Class	Classif	fication	Saturated hydraulic	Soil Reaction (pH)				
Layer	Upper	Lower		AASHTO Group	Unified Soil	conductivity micro m/sec					
3	40 inches	46 inches	silt loam	Granular materials (35 pct. or less passing No. 200), Silty, or Clayey Gravel and Sand.	COARSE-GRAINED SOILS, Sands, Sands with fines, Silty Sand.	Max: 141 Min: 42	Max: 7.3 Min: 5.6				
4	46 inches	79 inches	stratified sand to fine sand to loamy sand	Granular materials (35 pct. or less passing No. 200), Silty, or Clayey Gravel and Sand.	COARSE-GRAINED SOILS, Sands, Sands with fines Silty Sand	Max: 141 Min: 42	Max: 7.3 Min: 5.6				

Soil Map ID: 8

Soil Component Name: **BOTELLA** 

Soil Surface Texture: clay loam

te infiltration rates. Deep and moderately deep, and well drained soils with moderately coarse Hydrologic Group: Class B - Mode

moderately

Soil Drainage Class:

Hydric Status: Not hydric

Corrosion Potential - Uncoated

Depth to Bedrock Min: > 0 inches

Depth to Watertable Min: > 0 inches

l	Soil Layer Information											
	Boundary			Classi	fication	Saturated hydraulic						
Layer	Upper	Lower	Soil Texture Class	AASHTO Group	Unified Soil		Soil Reaction (pH)					
1	0 inches	7 inches	clay loam	Silt-Clay Materials (more than 35 pct. passing No. 200), Clayey Soils.	FINE-GRAINED SOILS, Silts and Clays (liquid limit less than 50%), Lean Clay	Max: 4 Min: 1.4	Max: 8.4 Min: 7.4					

			Soil Layer	r Information			
	Вои	ındary		Classi	fication	Saturated hydraulic	
Layer	Upper	Lower	Soil Texture Class	AASHTO Group	Unified Soil	conductivity micro m/sec	Soil Reaction (pH)
2	7 inches	35 inches	silty clay loam	Silt-Clay Materials (more than 35 pct. passing No. 200), Clayey Soils.	FINE-GRAINED SOILS, Silts and Clays (liquid limit less than 50%), Lean Clay	Max: 4 Min: 1.4	Max: 8.4 Min: 7.4
3	35 inches	66 inches	sandy clay loam	Silt-Clay Materials (more than 35 pct. passing No. 200), Clayey Soils.	FINE-GRAINED SOILS, Silts and Clays (liquid limit less than 50%), Lean Clay	Max: 4 Min: 1.4	Max: 8.4 Min: 7.4

Soil Map ID: 9

Soil Component Name: **BOTELLA** 

Soil Surface Texture: clay loam

Class B - Moderate infiltration rates. Deep and moderately deep, moderately well and well drained soils with moderately coarse Hydrologic Group:

textures.

Soil Drainage Class:

Hydric Status: Not hydric

Corrosion Potential - Uncoated Steel: Moderate

Depth to Bedrock Min: nches

Depth to Watertable Min: 0 inches

Soil Layer Information							
	Boundary			Classification		Saturated hydraulic	
Layer	Upper	Lower	Soil Texture Class	AASHTO Group	Unified Soil		Soil Reaction (pH)
1	0 inches	7 inches	clay loam	Not reported	Not reported	Max: 4 Min: 1.4	Max: 8.4 Min: 7.4
2	7 inches	35 inches	silty clay loam	Not reported	Not reported	Max: 4 Min: 1.4	Max: 8.4 Min: 7.4

Soil Layer Information							
	Boundary			Classification		Saturated hydraulic	
Layer	Upper	Lower	Soil Texture Class	AASHTO Group	Unified Soil		Soil Reaction (pH)
3	35 inches	66 inches	sandy clay loam	Not reported	Not reported	Max: 4 Min: 1.4	Max: 8.4 Min: 7.4

### **LOCAL / REGIONAL WATER AGENCY RECORDS**

EDR Local/Regional Water Agency records provide water well information to assist the environmental professional in assessing sources that may impact ground water flow direction, and informing an opinion about the impact of contaminant migration on nearby drinking water wells.

### WELL SEARCH DISTANCE INFORMATION

DATABASE SEARCH DISTANCE (miles)

Federal USGS 1.000

Federal FRDS PWS Nearest PWS within 0.001 miles

State Database 1.000

FEDERAL USGS WELL INFORMATION

MAP ID WELL ID

No Wells Found

LOCATION FROM TP

FEDERAL FRDS PUBLIC WATER SUPPLY SYSTEM INFORMATION

MAP ID WELL D FROM TP

No PWS System Found

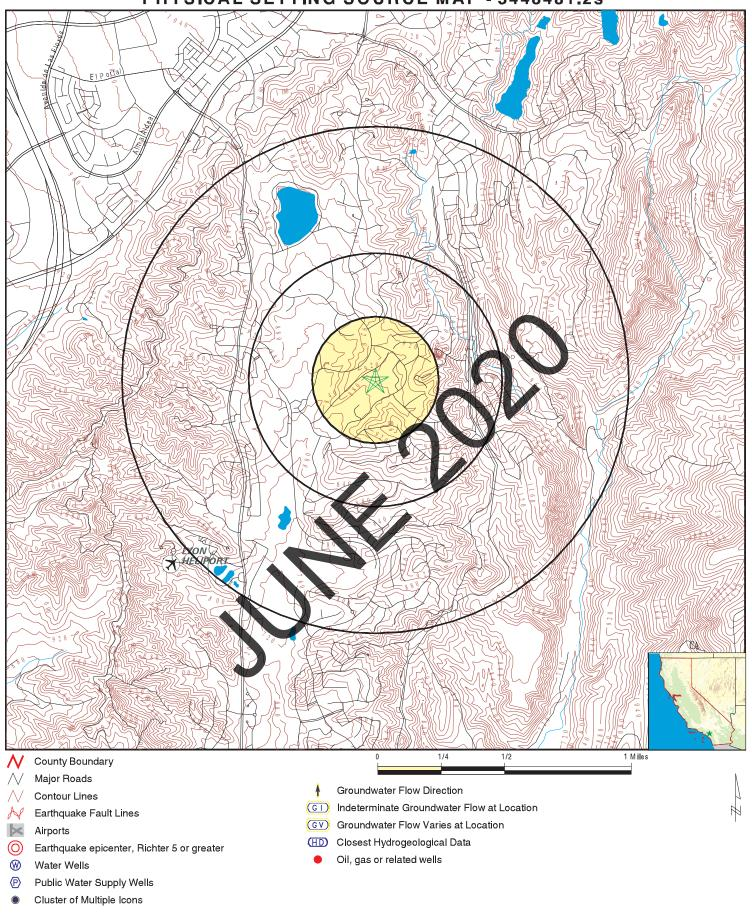
Note: PWS System location is not always the same as well location.

STATE DATABASE WELL INFORMATION

MAP ID WELL ID LOCATION FROM TP

No Wells Found

# PHYSICAL SETTING SOURCE MAP - 5448481.2s



SITE NAME: California Grand Villages At Coto De Caza

ADDRESS: Via Venado

Trabuco Canyon CA 92679 LAT/LONG: 33.623214 / 117.577332

Group Delta Consultants

CLIENT: Group Delta (CONTACT: Elaine Horng

INQUIRY#: 5448481.2s

DATE: October 09, 2018 8:40 pm

## **GEOCHECK®-PHYSICAL SETTING SOURCE MAP FINDINGS RADON**

### AREA RADON INFORMATION

State Database: CA Radon

Radon Test Results

Zipcode	Num Tests	> 4 pCi/L
92679	102	0

### Federal EPA Radon Zone for ORANGE County: 3

Note: Zone 1 indoor average level > 4 pCi/L.

: Zone 2 indoor average level >= 2 pCi/L and <= 4 pCi/L.

: Zone 3 indoor average level < 2 pCi/L.

Federal Area Radon Information for ORANGE COUNTY, CA

Number of sites tested: 30

% <4 pCi/L Area Average Activity % >20 pCi/L 0.763 pCi/L Not Reported Living Area - 1st Floor Living Area - 2nd Floor 100% 0% Not Reported Not Reported Not Reported Not Reported Basement Not Repor

## PHYSICAL SETTING SOURCE RECORDS SEARCHED

#### **TOPOGRAPHIC INFORMATION**

USGS 7.5' Digital Elevation Model (DEM)

Source: United States Geologic Survey

EDR acquired the USGS 7.5' Digital Elevation Model in 2002 and updated it in 2006. The 7.5 minute DEM corresponds to the USGS 1:24,000- and 1:25,000-scale topographic quadrangle maps. The DEM provides elevation data with consistent elevation units and projection.

Current USGS 7.5 Minute Topographic Map Source: U.S. Geological Survey

#### **HYDROLOGIC INFORMATION**

Flood Zone Data: This data was obtained from the Federal Emergency Management Agency (FEMA). It depicts 100-year and 500-year flood zones as defined by FEMA. It includes the National Flood Hazard Layer (NFHL) which incorporates Flood Insurance Rate Map (FIRM) data and Q3 data from FEMA in areas not covered by NFHL.

Source: FEMA

Telephone: 877-336-2627

Date of Government Version: 2003, 2015

NWI: National Wetlands Inventory. This data, available in select counties across the country, was obtained by EDR in 2002, 2005 and 2010 from the U.S. Fish and Wildlife Service.

State Wetlands Data: Wetland Inventory Source: Department of Fish and Wildlife

Telephone: 916-445-0411

### HYDROGEOLOGIC INFORMATION

AQUIFLOW<sup>R</sup> Information System

Source: EDR proprietary database of groundwater flow information

EDR has developed the AQUIFLOW Information System (AIS) to provide data on the general direction of groundwater flow at specific points. EDR has reviewed reports submitted to regulatory authorities at select sites and has extracted the date of the report, hydrogeologically determined groundwater flow direction and depth to water table information.

#### **GEOLOGIC INFORMATION**

Geologic Age and Rock Stratigraphic Unit

Source: P.G. Schruben, R.E. Andt and W.J. Bawiec, Geology of the Conterminous U.S. at 1:2,500,000 Scale - A digital representation of the 1974 P.B. King and H.M. Beikman Map, USGS Digital Data Series DDS - 11 (1994).

STATSGO: State Soil Geographic Database

Source: Department of Agriculture, Natural Resources Conservation Service (NRCS)

The U.S. Department of Agriculture's (USDA) Natural Resources Conservation Service (NRCS) leads the national Conservation Soil Survey (NCSS) and is responsible for collecting, storing, maintaining and distributing soil survey information for privately owned lands in the United States. A soil map in a soil survey is a representation of soil patterns in a landscape. Soil maps for STATSGO are compiled by generalizing more detailed (SSURGO) soil survey maps.

SSURGO: Soil Survey Geographic Database

Source: Department of Agriculture, Natural Resources Conservation Service (NRCS)

Telephone: 800-672-5559

SSURGO is the most detailed level of mapping done by the Natural Resources Conservation Service, mapping scales generally range from 1:12,000 to 1:63,360. Field mapping methods using national standards are used to construct the soil maps in the Soil Survey Geographic (SSURGO) database. SSURGO digitizing duplicates the original soil survey maps. This level of mapping is designed for use by landowners, townships and county natural resource planning and management.

## PHYSICAL SETTING SOURCE RECORDS SEARCHED

#### LOCAL / REGIONAL WATER AGENCY RECORDS

#### FEDERAL WATER WELLS

PWS: Public Water Systems

Source: EPA/Office of Drinking Water

Telephone: 202-564-3750

Public Water System data from the Federal Reporting Data System. A PWS is any water system which provides water to at least 25 people for at least 60 days annually. PWSs provide water from wells, rivers and other sources.

PWS ENF: Public Water Systems Violation and Enforcement Data

Source: EPA/Office of Drinking Water

Telephone: 202-564-3750

Violation and Enforcement data for Public Water Systems from the Safe Drinking Water Information System (SDWIS) after August 1995. Prior to August 1995, the data came from the Federal Reporting Data System (FRDS).

USGS Water Wells: USGS National Water Inventory System (NWIS)

This database contains descriptive information on sites where the USGS collects or has collected data on surface water and/or groundwater. The groundwater data includes information on wells, springs, and other sources of groundwater.

#### STATE RECORDS

Water Well Database

Source: Department of Water Resources

Telephone: 916-651-9648

California Drinking Water Quality Database Source: Department of Public Health

Telephone: 916-324-2319

The database includes all drinking water compliance and special studies monitoring for the state of California since 1984. It consists of over 3,200,000 individual analyses along with well and water system information.

#### OTHER STATE DATABASE INFORMATION

California Oil and Gas Well Locations

Source: Department of Conservation

Telephone: 916-323-1779

Oil and Gas well locations in the state

## RADON

State Database: CA Radon

Source: Department of Health Services Telephone: 916-324-2208 Radon Database for California

Area Radon Information

Source: USGS

Telephone: 703-356-4020

The National Radon Database has been developed by the U.S. Environmental Protection Agency

(USEPA) and is a compilation of the EPA/State Residential Radon Survey and the National Residential Radon Survey. The study covers the years 1986 - 1992. Where necessary data has been supplemented by information collected at

private sources such as universities and research institutions.

EPA Radon Zones Source: EPA

Telephone: 703-356-4020

Sections 307 & 309 of IRAA directed EPA to list and identify areas of U.S. with the potential for elevated indoor

radon levels.

## PHYSICAL SETTING SOURCE RECORDS SEARCHED

#### OTHER

Airport Landing Facilities: Private and public use landing facilities

Source: Federal Aviation Administration, 800-457-6656

Epicenters: World earthquake epicenters, Richter 5 or greater

Source: Department of Commerce, National Oceanic and Atmospheric Administration

California Earthquake Fault Lines: The fault lines displayed on EDR's Topographic map are digitized quaternary fault lines, prepared in 1975 by the United State Geological Survey. Additional information (also from 1975) regarding activity at specific fault lines comes from California's Preliminary Fault Activity Map prepared by the California Division of Mines and Geology.

#### STREET AND ADDRESS INFORMATION

© 2015 TomTom North America, Inc. All rights reserved. This material is proprietary and the subject of copyright protection and other intellectual property rights owned by or licensed to Tele Atlas North America, Inc. The use of this material is subject to the terms of a license agreement. You will be held liable for any unauthorized copying or disclosure of this material.



# California Grand Villages At Coto De Caza

Via Venado

Trabuco Canyon, CA 92679

Inquiry Number: 5448481.8

October 12, 2018

201

The FLS Aerial Photo Decade Package



# **EDR Aerial Photo Decade Package**

10/12/18

Site Name: Client Name:

California Grand Villages At Cc

Via Venado

Trabuco Canyon, CA 92679 EDR Inquiry # 5448481.8 Group Delta Consultants
1035 S. Milliken Ave Suite G

Ontario, CA 91761 Contact: Elaine Horng



Environmental Data Resources, Inc. (EDR) Aerial Photo Decade Package is a screening tool designed to assist environmental professionals in evaluating potential liability on a target property resulting from past activities. EDR's professional researchers provide digitally reproduced historical aerial photographs, and when available, provide one photo per decade.

### Search Results:

<u>Year</u>	<u>Scale</u>	<u>Details</u>	Source
2016	1"=500'	Flight Year: 2016	USDA/NAIP
2012	1"=500'	Flight Year: 2012	USDA/NAIP
2009	1"=500'	Flight Year: 2009	USDA/NAIP
2005	1"=500'	Flight Year: 2005	USDA/NAIP
1994	1"=500'	Acquisition Date: June 01, 1994	USGS/DOQQ
1990	1"=500'	Flight Date: September 06, 1990	USDA
1989	1"=500'	Flight Date: August 03, 1989	USDA
1985	1"=500'	Flight Date: September 13, 1985	USDA
1974	1"=500'	Flight Date: January 01, 1974	USGS
1967	1"=500'	Flight Date: May 07, 1967	USGS
1953	1"=500'	Flight Date: February 26, 1953	USDA
1946	1"=500'	Flight Date: December 29, 1946	USGS
1938	1"=500'	Flight Date: June 21, 1938	USDA

When delivered electronically by EDR, the aerial photo images included with this report are for ONE TIME USE ONLY. Further reproduction of these aerial photo images is prohibited without permission from EDR. For more information contact your EDR Account Executive.

#### **Disclaimer - Copyright and Trademark Notice**

This Report contains certain information obtained from a variety of public and other sources reasonably available to Environmental Data Resources, Inc. It cannot be concluded from this Report that coverage information for the target and surrounding properties does not exist from other sources. NO WARRANTY EXPRESSED OR IMPLIED, IS MADE WHATSOEVER IN CONNECTION WITH THIS REPORT. ENVIRONMENTAL DATA RESOURCES, INC. SPECIFICALLY DISCLAIMS THE MAKING OF ANY SUCH WARRANTIES, INCLUDING WITHOUT LIMITATION, MERCHANTABILITY OR FITNESS FOR A PARTICULAR USE OR PURPOSE. ALL RISK IS ASSUMED BY THE USER. IN NO EVENT SHALL ENVIRONMENTAL DATA RESOURCES, INC. BE LIABLE TO ANYONE, WHETHER ARISING OUT OF ERRORS OR OMISSIONS, NEGLIGENCE, ACCIDENT OR ANY OTHER CAUSE, FOR ANY LOSS OF DAMAGE, INCLUDING, WITHOUT LIMITATION, SPECIAL, INCIDENTAL, CONSEQUENTIAL, OR EXEMPLARY DAMAGES. ANY LIABILITY ON THE PART OF ENVIRONMENTAL DATA RESOURCES, INC. IS STRICTLY LIMITED TO A REFUND OF THE AMOUNT PAID FOR THIS REPORT. Purchaser accepts this Report "AS IS". Any analyses, estimates, ratings, environmental risk levels or risk codes provided in this Report are provided for illustrative purposes only, and are not intended to provide, nor should they be interpreted as providing any facts regarding, or prediction or forecast of, any environmental risk for any property. Only a Phase I Environmental Site Assessment performed by an environmental professional can provide information regarding the environmental risk for any property. Additionally, the information provided in this Report is not to be construed as legal advice.

Copyright 2018 by Environmental Data Resources, Inc. All rights reserved. Reproduction in any media or format, in whole or in part, of any report or map of Environmental Data Resources, Inc., or its affiliates, is prohibited without prior written permission.


EDR and its logos (including Sanborn and Sanborn Map) are trademarks of Environmental Data Resources, Inc. or its affiliates. All other trademarks used herein are the property of their respective owners.



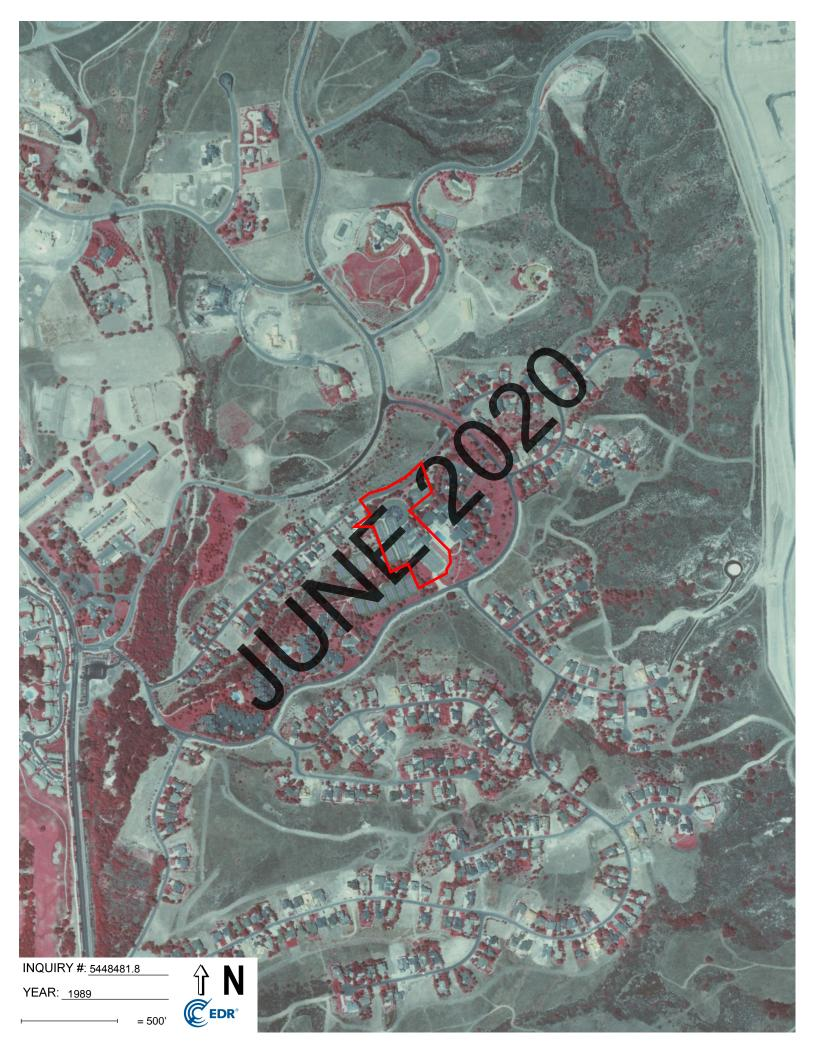


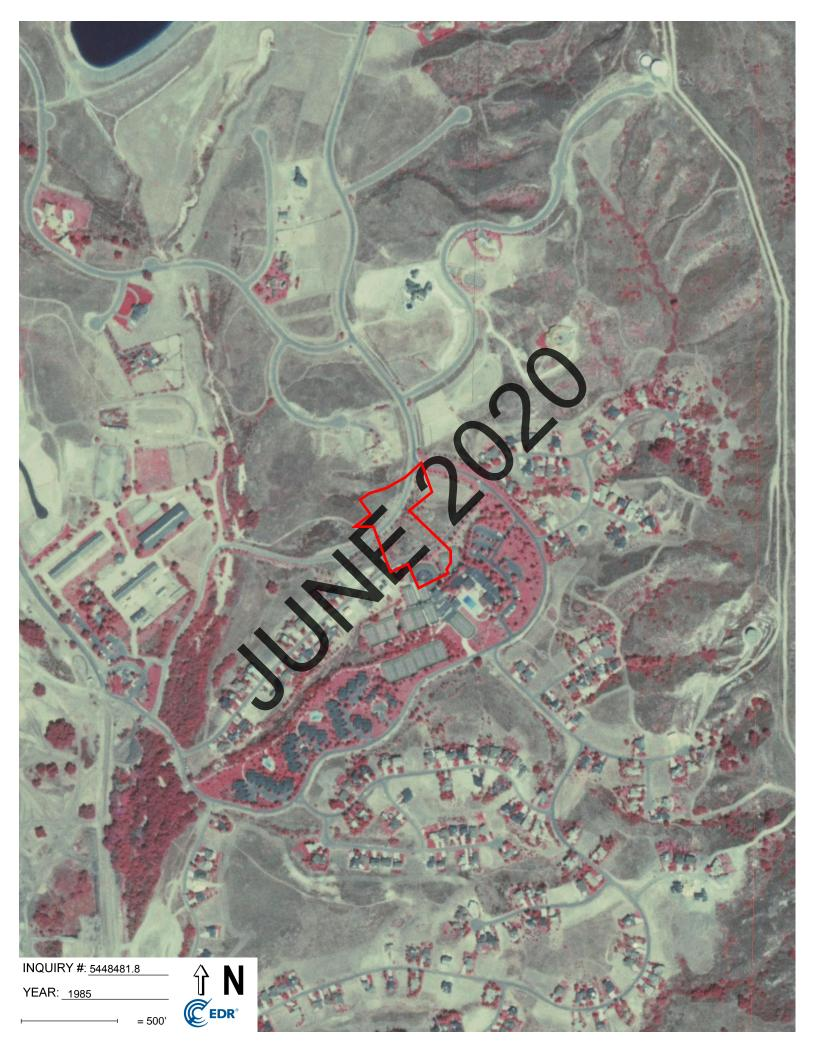


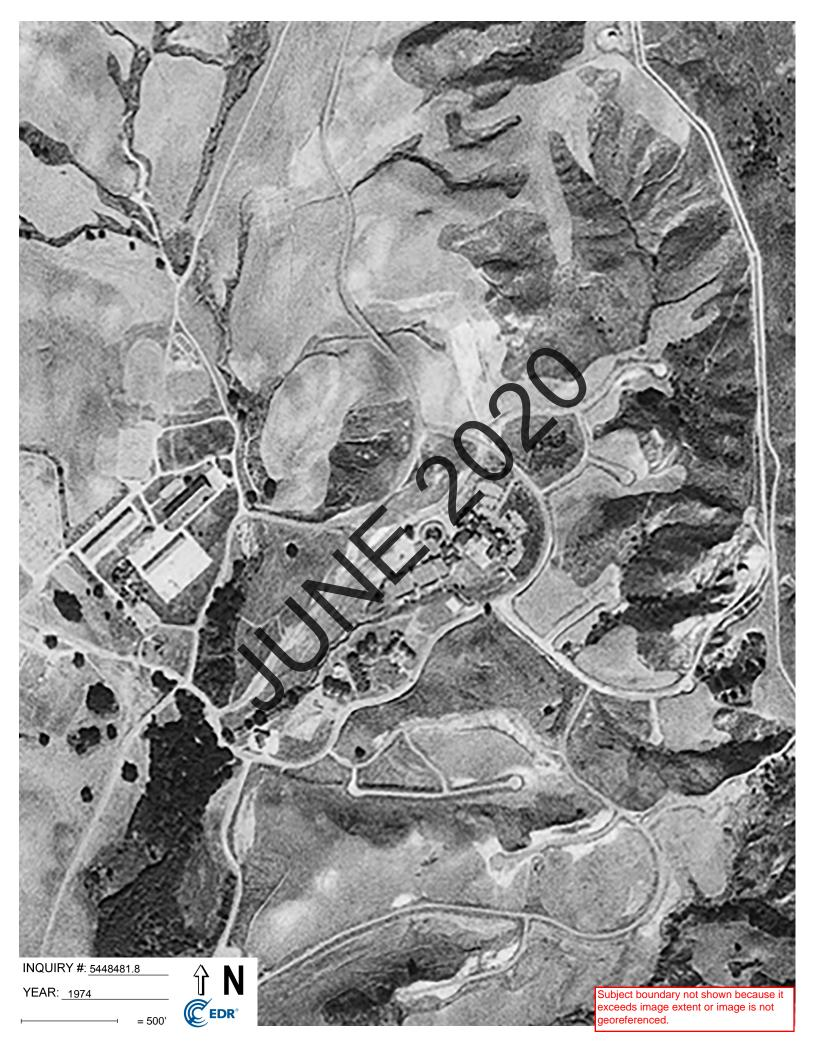






















California Grand Villages At Coto De Caza Via Venado Trabuco Canyon, CA 92679

Inquiry Number: 5448481.4

October 09, 2018





# **EDR Historical Topo Map Report**

10/09/18

Site Name: Client Name:

California Grand Villages At Cc

Via Venado

Trabuco Canyon, CA 92679 EDR Inquiry # 5448481.4 Group Delta Consultants 1035 S. Milliken Ave Suite G

Ontario, CA 91761 Contact: Elaine Horng



EDR Topographic Map Library has been searched by EDR and maps covering the target property location as provided by Group Delta Consultants were identified for the years listed below. EDR's Historical Topo Map Report is designed to assist professionals in evaluating potential liability on a target property resulting from past activities. EDRs Historical Topo Map Report includes a search of a collection of public and private color historical topographic maps, dating back to the late 1800s.

Search Results: Coordinates: EN382 3.623214 33° 37' 24" North Latitude: P.O.# 17.577332 -117° 34' 38" West Longitude: **Project:** Coto de Caza Luxury Village Zone 11 North **UTM Zone:** 446450.05 **UTM X Meters** 3720529.37 Elevatio 865.94' above sea level **Maps Provided:** 2012 1949 1997 1948 1988 1942 1982 1980 1975 1968, 1973 1954

#### **Disclaimer - Copyright and Trademark Notice**

This Report contains certain information obtained from a variety of public and other sources reasonably available to Environmental Data Resources, Inc. It cannot be concluded from this Report that coverage information for the target and surrounding properties does not exist from other sources. NO WARRANTY EXPRESSED OR IMPLIED, IS MADE WHATSOEVER IN CONNECTION WITH THIS REPORT. ENVIRONMENTAL DATA RESOURCES, INC. SPECIFICALLY DISCLAIMS THE MAKING OF ANY SUCH WARRANTIES, INCLUDING WITHOUT LIMITATION, MERCHANTABILITY OR FITNESS FOR A PARTICULAR USE OR PURPOSE. ALL RISK IS ASSUMED BY THE USER. IN NO EVENT SHALL ENVIRONMENTAL DATA RESOURCES, INC. BE LIABLE TO ANYONE, WHETHER ARISING OUT OF ERRORS OR OMISSIONS, NEGLIGENCE, ACCIDENT OR ANY OTHER CAUSE, FOR ANY LOSS OF DAMAGE, INCLUDING, WITHOUT LIMITATION, SPECIAL, INCIDENTAL, CONSEQUENTIAL, OR EXEMPLARY DAMAGES. ANY LIABILITY ON THE PART OF ENVIRONMENTAL DATA RESOURCES, INC. IS STRICTLY LIMITED TO A REFUND OF THE AMOUNT PAID FOR THIS REPORT. Purchaser accepts this Report "AS IS". Any analyses, estimates, ratings, environmental risk levels or risk codes provided in this Report are provided for illustrative purposes only, and are not intended to provide, nor should they be interpreted as providing any facts regarding, or prediction or forecast of, any environmental risk for any property. Only a Phase I Environmental Site Assessment performed by an environmental professional can provide information regarding the environmental risk for any property. Additionally, the information provided in this Report is not to be construed as legal advice.

Copyright 2018 by Environmental Data Resources, Inc. All rights reserved. Reproduction in any media or format, in whole or in part, of any report or map of Environmental Data Resources, Inc., or its affiliates, is prohibited without prior written permission.

EDR and its logos (including Sanborn and Sanborn Map) are trademarks of Environmental Data Resources, Inc. or its affiliates. All other trademarks used herein are the property of their respective owners.

## Topo Sheet Key

This EDR Topo Map Report is based upon the following USGS topographic map sheets.

### 2012 Source Sheets



Santiago Peak 2012 7.5-minute, 24000



Canada Gobernadora 2012 7.5-minute, 24000

### 1997 Source Sheets



Canada Gobernadora 1997 7.5-minute, 24000 Aerial Photo Revised 1994



Santiago Peak 1997 7.5-minute, 24000 Aerial Photo Revised 1

# 1988 Source Sheets



Santiago Peak 1988 7.5-minute, 24000 Aerial Photo Revised 1985



Canada Gobernadora 1988 7.5-minute, 24000 Aerial Photo Revised 1985

### 1982 Source Sheets



Santiago Peak 1982 7.5-minute, 24000 Aerial Photo Revised 1980



Canada Gobernadora 1982 7.5-minute, 24000 Aerial Photo Revised 1980

## Topo Sheet Key

This EDR Topo Map Report is based upon the following USGS topographic map sheets.

### 1980 Source Sheets



Canada Gobernadora 1980 7.5-minute, 24000 Aerial Photo Revised 1978

### 1975 Source Sheets



Canada Gobernadora 1975 7.5-minute, 24000 Aerial Photo Revised 1975

## 1968, 1973 Source Sheets



Canada Gobernadora 1968 7.5-minute, 24000 Aerial Photo Revised 1967



Santiago Peak 1973 7.5-minute, 24000 Aerial Photo Revised 1973

### 1954 Source Sheets



Santiago Peak 1954 7.5-minute, 24000 Aerial Photo Revised 1949

### Topo Sheet Key

This EDR Topo Map Report is based upon the following USGS topographic map sheets.

### 1949 Source Sheets




Canada Gobernadora 1949 7.5-minute, 24000 Aerial Photo Revised 1946

### 1948 Source Sheets



Canada Gobernadora 1948 7.5-minute, 24000 Aerial Photo Revised 1946

### 1942 Source Sheets



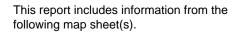
SANTIAGO PEAK 1942 15-minute, 50000




### 1902 Source Sheets



Corona 1902 30-minute, 125000





Caza

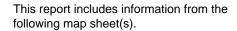
0 Miles 0.25 0.5 1 1.5

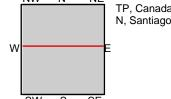
SITE NAME: California Grand Villages At Coto De Caz

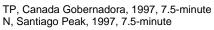
ADDRESS: Via Venado

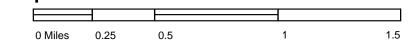
CLIENT:

Trabuco Canyon, CA 92679 Group Delta Consultants - - - Z









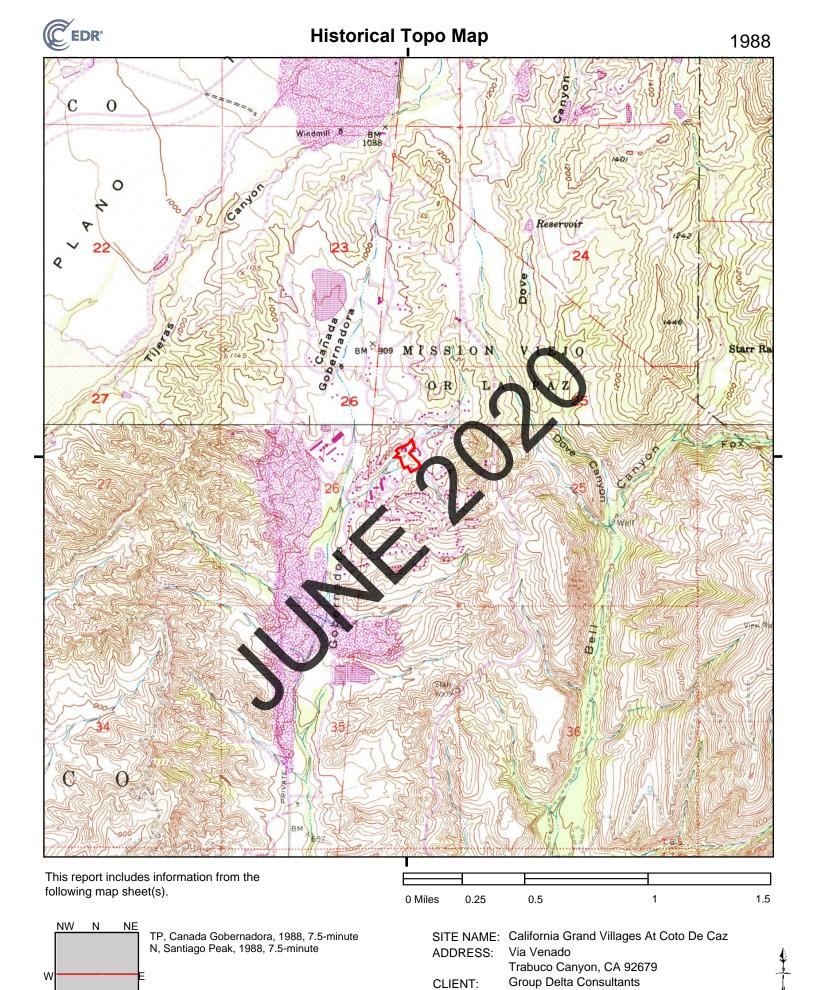
SITE NAME: California Grand Villages At Coto De Caz

ADDRESS: Via Venado

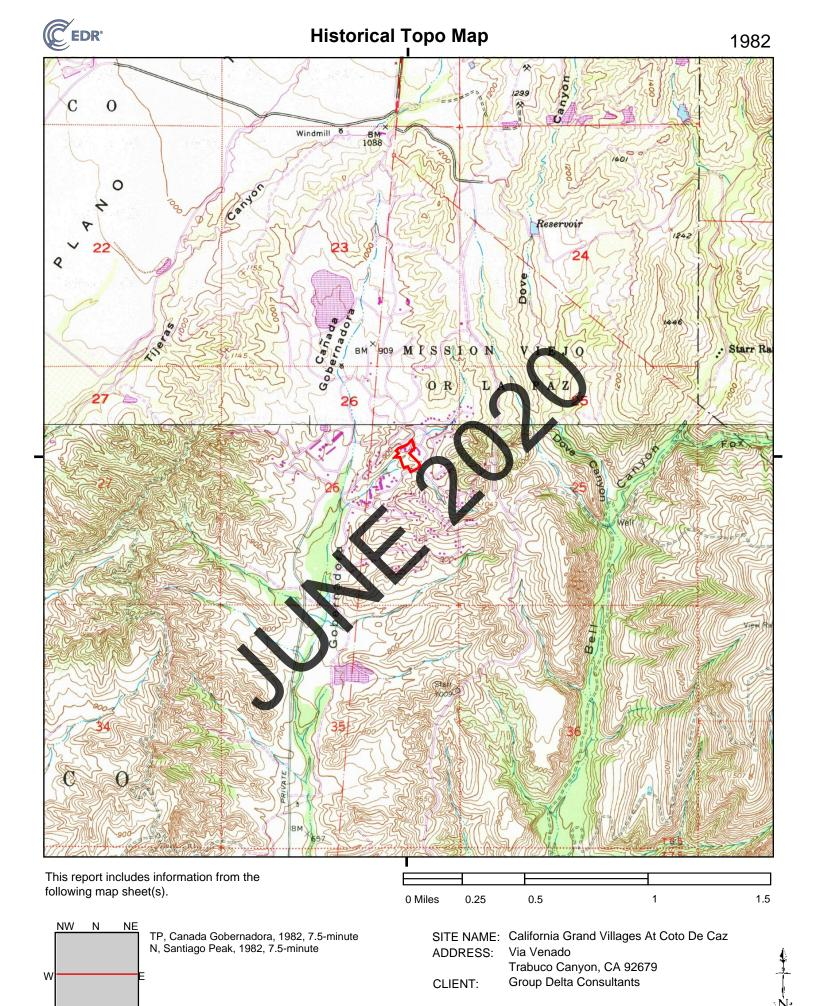
CLIENT:

Trabuco Canyon, CA 92679 Group Delta Consultants





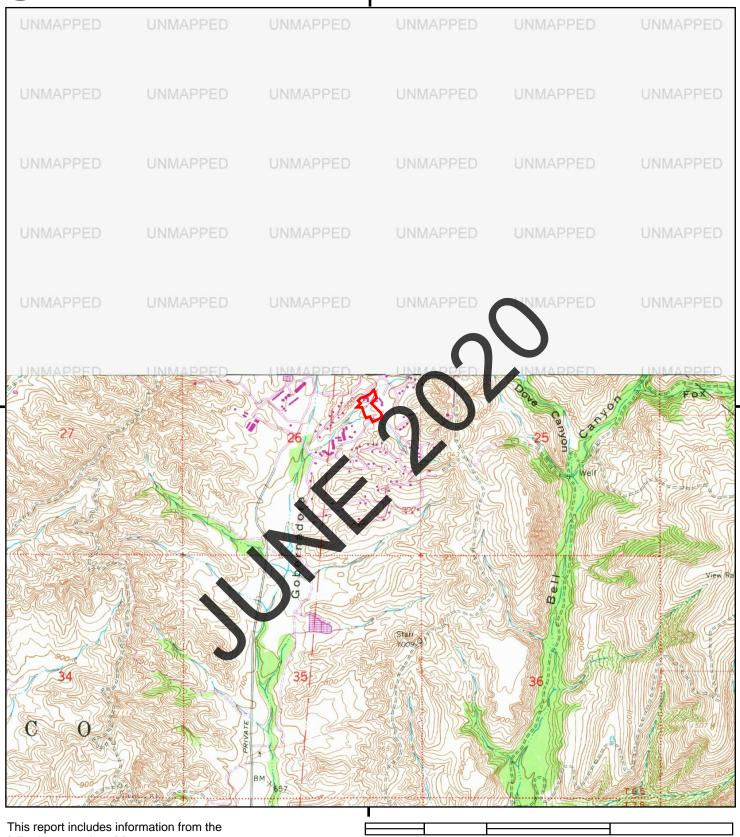
SW



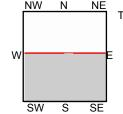
SW



# **Historical Topo Map**



following map sheet(s).



TP, Canada Gobernadora, 1980, 7.5-minute

SITE NAME: California Grand Villages At Coto De Caz

Via Venado ADDRESS:

0.25

0 Miles

Trabuco Canyon, CA 92679

Group Delta Consultants CLIENT:

0.5

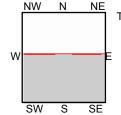


1.5



# **Historical Topo Map**





TP, Canada Gobernadora, 1975, 7.5-minute

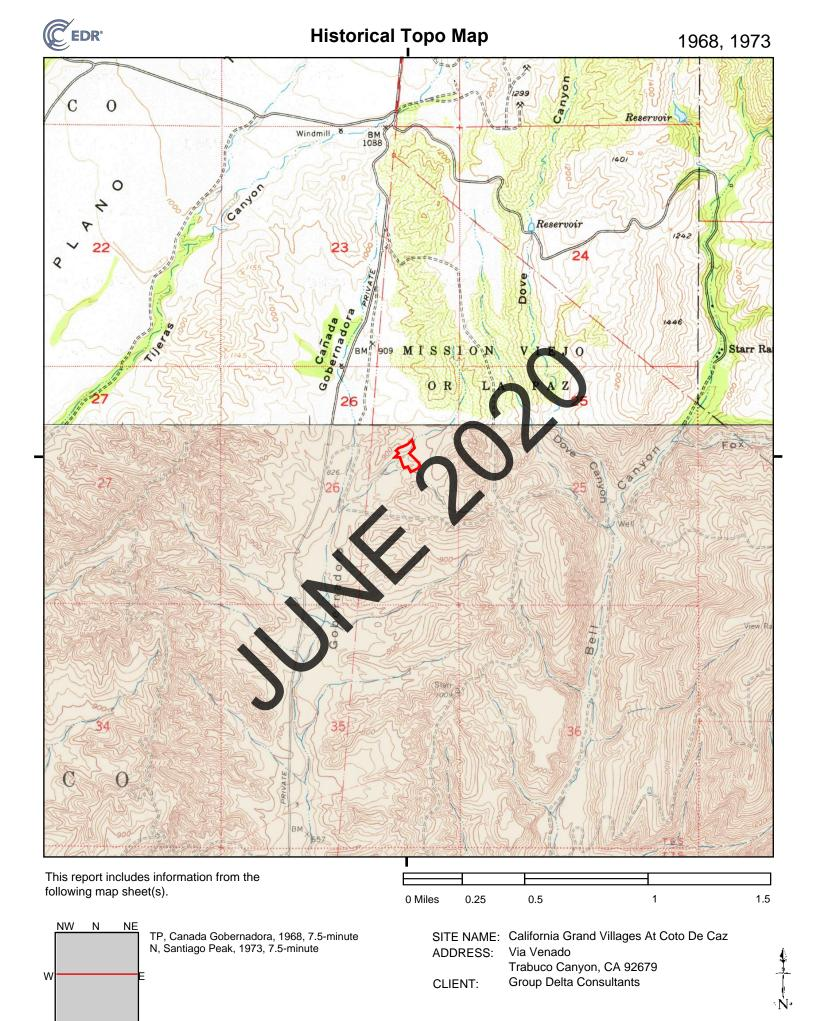
SITE NAME: California Grand Villages At Coto De Caz

Via Venado ADDRESS:

Trabuco Canyon, CA 92679

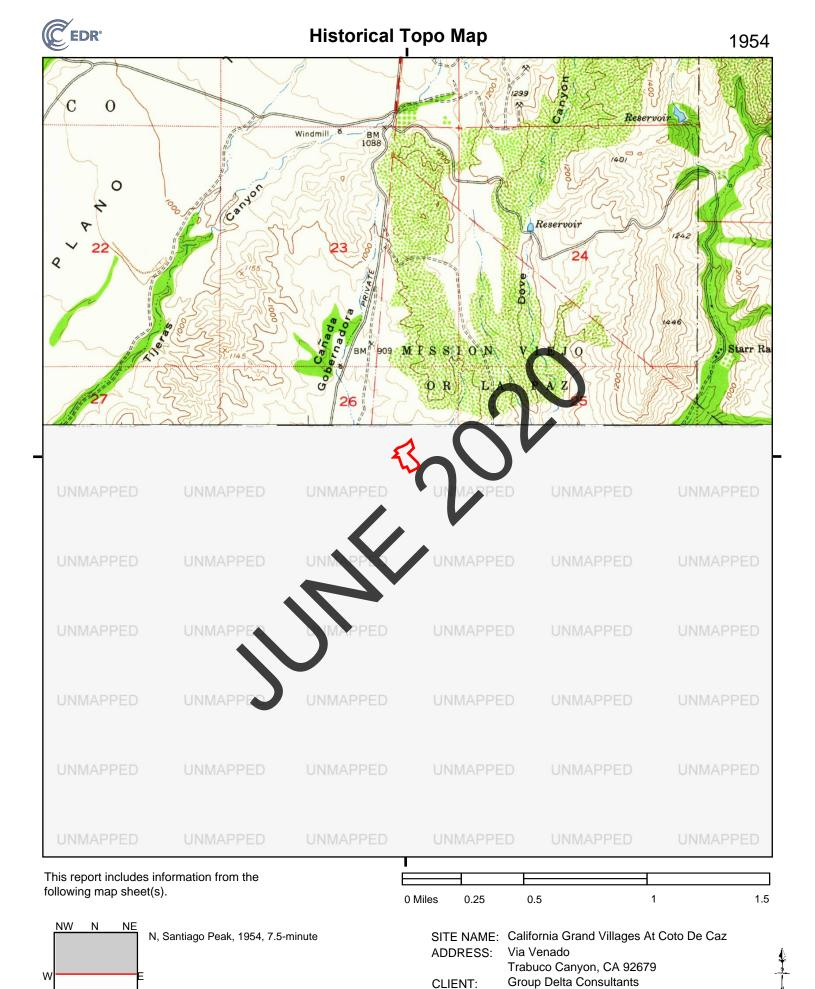
Group Delta Consultants CLIENT:





SW

S

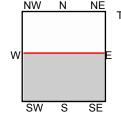




# **Historical Topo Map**



following map sheet(s).



TP, Canada Gobernadora, 1949, 7.5-minute

SITE NAME: California Grand Villages At Coto De Caz

Via Venado ADDRESS:

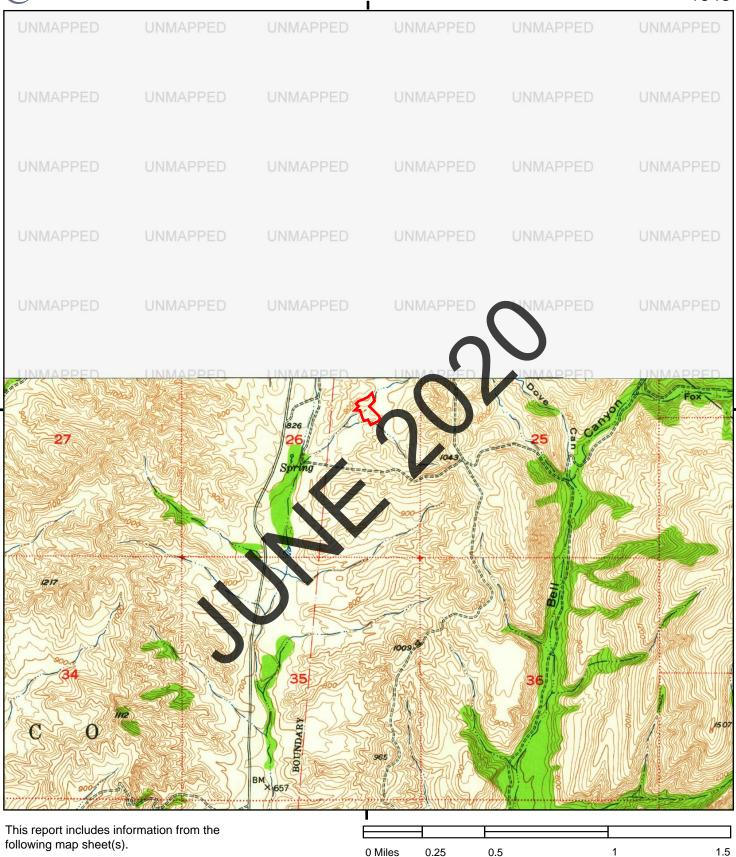
Trabuco Canyon, CA 92679

Group Delta Consultants CLIENT:

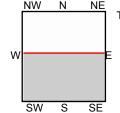




# **Historical Topo Map**



following map sheet(s).



TP, Canada Gobernadora, 1948, 7.5-minute

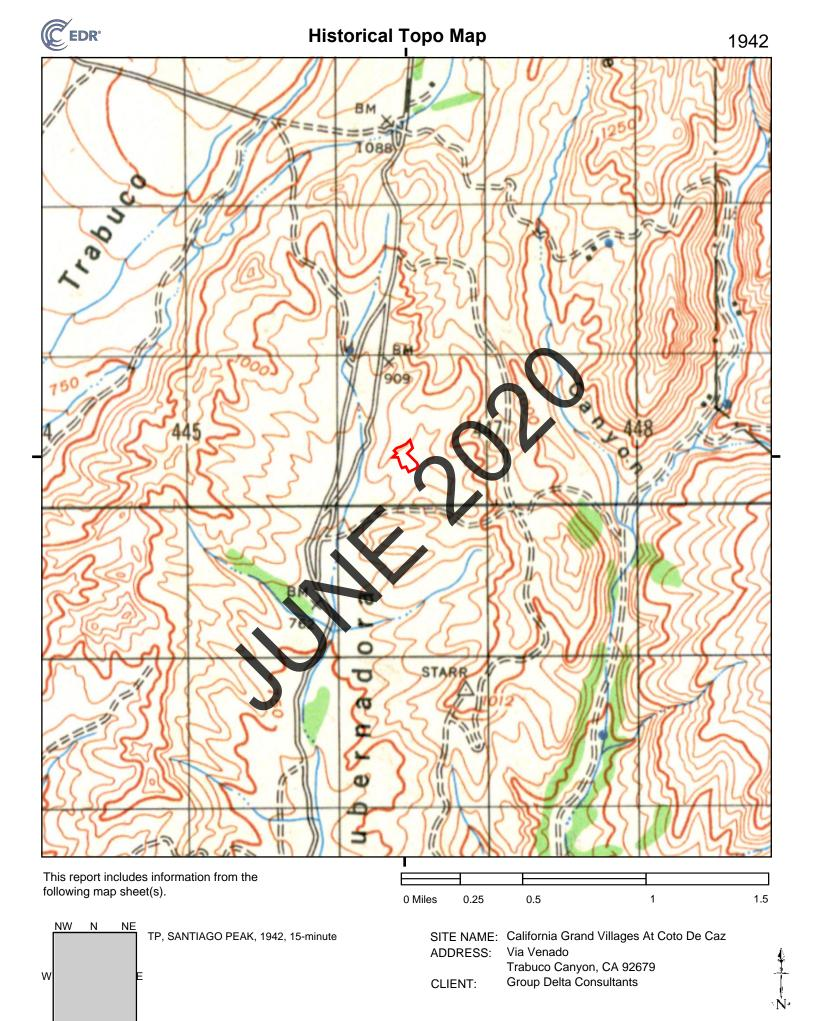
SITE NAME: California Grand Villages At Coto De Caz

Via Venado ADDRESS:

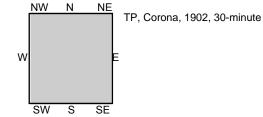
Trabuco Canyon, CA 92679

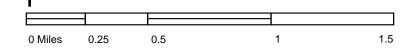
Group Delta Consultants CLIENT:





This report includes information from the following map sheet(s).





SITE NAME: California Grand Villages At Coto De Caz

ADDRESS: Via Venado

CLIENT:

Trabuco Canyon, CA 92679 Group Delta Consultants

# California Grand Villages At Coto De Caza

Via Venado Trabuco Canyon, CA 92679

Inquiry Number: 5448481.5

October 15, 2018





### **TABLE OF CONTENTS**

### **SECTION**

**Executive Summary** 

**Findings** 

**City Directory Images** 

Thank you for your business.

Please contact EDR at 1-800-352-0050 with any questions of comments.

### Disclaimer - Copyright and Trademark Notice

This Report contains certain information obtained from a variety of public and other sources reasonably available to Environmental Data Resources, Inc. It cannot be concluded from this Report that coverage information for the target and surrounding properties does not exist from other sources. NO WARRANTY EXPRESSED OR IMPLIED, IS MADE WHATSOEVER IN CONNECTION WITH THIS REPORT. ENVIRONMENTAL DATA RESOURCES, INC. SPECIFICALLY DISCLAIMS THE MAKING OF ANY SUCH WARRANTIES, INCLUDING WITHOUT LIMITATION, MERCHANTABILITY OR FITNESS FOR A PARTICULAR USE OR PURPOSE. ALL RISK IS ASSUMED BY THE USER. IN NO EVENT SHALL ENVIRONMENTAL DATA RESOURCES, INC. BE LIABLE TO ANYONE, WHETHER ARISING OUT OF ERRORS OR OMISSIONS, NEGLIGENCE, ACCIDENT OR ANY OTHER CAUSE, FOR ANY LOSS OR DAMAGE, INCLUDING, WITHOUT LIMITATION, SPECIAL, INCIDENTAL, CONSEQUENTIAL, OR EXEMPLARY DAMAGES. ANY LIABILITY ON THE PART OF ENVIRONMENTAL DATA RESOURCES, INC. IS STRICTLY LIMITED TO A REFUND OF THE AMOUNT PAID FOR THIS REPORT. Purchaser accepts this Report "AS IS". Any analyses, estimates, ratings, environmental risk levels or risk codes provided in this Report are provided for illustrative purposes only, and are not intended to provide, nor should they be interpreted as providing any facts regarding, or prediction orforecast of, any environmental risk for any property. Only a Phase I Environmental Site Assessment performed by an environmental professional can provide information regarding the environmental risk for any property. Additionally, the information provided in this Report is not to be construed as legal advice.

Copyright 2017 by Environmental Data Resources, Inc. All rights reserved. Reproduction in any media or format, in whole or in part, of any report or map of Environmental Data Resources, Inc. or its affiliates is prohibited without prior written permission.

EDR and its logos (including Sanborn and Sanborn Map) are trademarks of Environmental Data Resources, Inc. or its affiliates. All other trademarks used herein are the property of their respective owners.

### **EXECUTIVE SUMMARY**

### **DESCRIPTION**

Environmental Data Resources, Inc.'s (EDR) City Directory Report is a screening tool designed to assist environmental professionals in evaluating potential liability on a target property resulting from past activities. EDR's City Directory Report includes a search of available city directory data at 5 year intervals.

#### **RECORD SOURCES**

EDR's Digital Archive combines historical directory listings from sources such as Cole Information and Dun & Bradstreet. These standard sources of property information complement and enhance each other to provide a more comprehensive report.

EDR is licensed to reproduce certain City Directory works by the copyright holders of those works. The purchaser of this EDR City Directory Report may include it in report(s) delivered to a customer. Reproduction of City Directories without permission of the publisher or licensed vendor may be a violation of copyright.



## RESEARCH SUMMARY

The following research sources were consulted in the preparation of this report. A check mark indicates where information was identified in the source and provided in this report.

<u>Year</u>	Target Street	Cross Street	<u>Source</u>
2014	$\square$		EDR Digital Archive
2010		✓	EDR Digital Archive
2005			EDR Digital Archive
2000		$\checkmark$	EDR Digital Archive
1995			EDR Digital Archive
1992			EDR Digital Archive
1985			Haines Criss-Cross Directory
1980			Haines Criss-Cross Directory
1975			Haines Criss-Cross Directory
1972			Haines Criss-Cross Directory

# **FINDINGS**

## TARGET PROPERTY STREET

Via Venado

Trabuco Canyon, CA 92679

<u>Year</u>	<u>CD Image</u>	Source	
VIA VENADO	<u>)</u>		
2014	pg A2	EDR Digital Archive	
2010	pg A5	EDR Digital Archive	
2005	pg A9	EDR Digital Archive	
2000	pg A12	EDR Digital Archive	
1995	-	EDR Digital Archive	arget and Adjoining not listed in Source
1992	pg A16	EDR Digital Archive	
1985	-	Haines Criss-Cross Directory	Street not listed in Source
1980	-	Haines Criss-Cross Directory	Street not listed in Source
1975	-	Haines CrissaCross Directory	Street not listed in Source
1972	-	Haines Criss-Cross Directory	Street not listed in Source
VIADUCT VENADO			
2014	pg A3	EDR Digital Archive	
2010	pg A6	EDR Digital Archive	
2005	pg A10	EDR Digital Archive	
2000	pg A13	EDR Digital Archive	
1992	pg A17	EDR Digital Archive	

5448481-5 Page 2

## **FINDINGS**

### **CROSS STREETS**

<u>Year</u>	<u>CD Image</u>	<u>Source</u>
-------------	-----------------	---------------

### **AVENIDA LA CAZA**

2014	pg. A1	EDR Digital Archive
2010	pg. A4	EDR Digital Archive
2005	pg. A7	EDR Digital Archive
2000	pg. A11	EDR Digital Archive
1995	pg. A14	EDR Digital Archive
1992	pg. A15	EDR Digital Archive
1985	-	Haines Criss-Cross Directory
1980	-	Haines Criss-Cross Directory
1975	-	Haines Criss-Cross Directory
1972	-	Haines Criss-Cross Directory

Street not listed in Source Street not listed in Source Street not listed in Source Street not listed in Source

5448481-5 Page 3



### AVENIDA LA CAZA 2014

23333 COACHLLA DSERT LAKES ASSOC LLC

M & P MANAGEMENT LLC

**RJJ LLC** 

STONEFIELD DEVELOPMENT INC STONEFIELD ENCINITAS LLC STONEFIELD SANTA FE II LLC

23501 BONHAM, CAROLINE

CHEATWOOD, CHRISTINA M

FORYS, STEVE K GLOWACKI, ALEX W HERR, SHANE D REYNOLDS, JOHN M

23521 AVILA, ARMANDO P

BAUER CUSTOM FAB KILKER, CHERYL A PETRILLO, MATTHEW J PETYO, THERESA

23531 ANYTHING BUT ORDINARY

AVILES, JOSE J
ESTRADA, NICOLE
GARCES, NORMAN G
LOGAN, HOLLEY L
PROTENIC, KARIS B
ROLAPP, THOMAS C
SHIROMA, SAM

THOMPSON, DWIGHT

23541 FERNANDEZ, EDUARDO A

HORNSBY, MERCEDES LOGAN CONSTRUCTION

LOGAN, HOLLEY L MCCLELLAN, DEBBIE

MICHAELS, DENNIS

MOORE, MIC

MY SACRED SPACE 4U

RATHBONE, MARGUERITE F

SMITH, TESSA M

VANROOYEN, FREDERIK R

23551 ALEXANDER, JOHNSTUART

BASHAW, ERIC B BURSE, WILLIAM M CORDARO, NANCY A

ELLISON, JIM

PARADIGM LENS CONSULTING

TYLER, JACK D

**Target Street Cross Street EDR Digital Archive** 

> **VIA VENADO** 2014

**Source** 

23331 CHUCK PCHIN ALTRNATIVE THERAPY

DR MIKE FLORES MD **GRAHAM FARMS INC** JACINTO M FLORES

**RANCH HOUSES MEAT GUYS** 



Target Street Cross Street Source

→ EDR Digital Archive

**VIADUCT VENADO** 2014

23331 CHUCK PCHIN ALTRNATIVE THERAPY

DR MIKE FLORES MD GRAHAM FARMS INC JACINTO M FLORES RANCH HOUSES MEAT GUYS



## **AVENIDA LA CAZA 2010**

23333 LENNAR STEVENSON HOLDINGS LLC

M & P MANAGEMENT LLC MILLENNIUM HOMES INC

**RJJ LLC** 

STONEFIELD DEVELOPMENT INC STONEFIELD ENCINITAS LLC STONEFIELD SANTA FE II LLC STRAITSHOT COMMUNICATIONS VIA VIOLETA ASSOCIATES LLC

23335 PALS

23501 BUCKELEW, ALANA

FRIEDERICHSEN, STACY JOHNSON, STEVEN L PREMIER PLAYERS GROUP

23521 AZIMIE, SIAVOSH

BOGARD, GERALD FAY, JOANNE L GRABLE, ROGER A PLAY IT FORWARD

23531 ANYTHING BUT ORDINARY

DONALDSON, CINDY L FRAGA, VALENTINA GARCES, NORMAN G GOMEZ, WALTER N KIM, STEVEN D KOUSENS, KRISTA M LOGAN, HOLLEY L SAHUD, MERVYN A

SHIROMA, SAM THOMPSON, DWIGHT

23541 AGUILERA CONSULTING SVCS INC

AGUILERA, JOHN A ESPOSITO, MARILYN GARDNER, SARA K

RATHBONE, MARGUERITE F

SAINZ, EDUARDO F SALAZAR, CHRISTINE M

VANROOYEN, FREDERIK R

23551 ALEXANDER, SHIRLEY J

BOND, DEVAN BURSE, WILLIAM M COLLE, JAMES GARROW, GINA A

PARADIGM LENS CONSULTING

TYLER, JACK D

**Cross Street** 

Source EDR Digital Archive

VIA VENADO 2010

23331 GRAHAM FARMS INC



**Cross Street** 

<u>Source</u> EDR Digital Archive

**VIADUCT VENADO 2010** 

23331 GRAHAM FARMS INC



### AVENIDA LA CAZA 2005

23331 **NOVA SWIM SCHOOL PUB CLUB HOUSE** THREE ARCH CATERING TOTAL SKIN THERAPY-MARY LOU VE 23333 AMERICAN SVC CO ORGANIZATION **COAST SERVICES** JULIANA FARMS OWNERS ASSN LENNAR PARTNERS OF LOSANG LENNAR ROLLING RIDGE INC LENNAR STEVENSON HOLDINGS MILLENNIUM HOMES INC PACIFIC OLIVES LLC STONEFIELD DEVELOPMENT INC STONEFIELD ENCINITAS LLC STONEFIELD PACIFICA LLC STONEFIELD SANTA FE II LLC STONEFIELD WILDFLOWER 7 LLC STONEFLDS CBBLSTONE CLLCTN LLC STRAITSHOT COMMUNICATIONS VIA VIOLETA ASSOCIATES LLC 23335 MISSION STAFFING CONSULTANTS I 23501 CHANNER, WYNDHAM H COTO DE CAZA GUEST LODGE INC PREMIER PLAYERS GROUP 23521 HOTCHKISS, CASEY B MCCOY, RONALD D REYES, MELVIN STEIN, MARTIN B ZAVALA, ARTHUR 23531 AN EYE FOR DETAIL BERESKY, TIMOTHY HARRIS-RHODES, WEN JIMENEZ, JAZMIN JOHNSON, ALISON KOUSENS, KRISTA M NOLAN, JODY E NOWYDWOR, NORBERT PITKIN, BOBBIE RAMIREZ, MARTHA SAMBULA, S SEIGEL, VICTORIA SIEBERT, JACQUELINE TAYLOR, CONRAD J THOMPSON, DWIGHT 23541 FERNANDEZ, LIANA R MCCLELLAN, DEBBIE K

> RATHBONE, MARGUERITE F REYNOLDS, PATRICIA A ROOYEN, FREDERIK R SALAZAR, CHRISTINE

> > 5448481.5 Page: A7

Target Street Cross Street Source
- Source EDR Digital Archive

AVENIDA LA CAZA 2005

2005 (Cont'd)

23541 VANROOYEN, FREDERIK R

WARD, PATRICK S

23551 ALEXANDER, SHIRLEY J

BURSE, WILLIAM M

CALIFORNIA DISPLAYS & GRA

FALLICO, LINDA D GUZZARDO, PETER A

HYBL, JOSEPH

PANTER, KENNETH D

RAINS, MARY A STARK, MARK J TYLER, JACK D

23581 KETTLEY, DEBORAH J



Target Street Cross Street Source

→ EDR Digital Archive

VIA VENADO 2005

23331 CIRCLE D & D CORPORATION

CIRCLE D&D INC
GRAHAM FARMS INC
GRAHAM SERVICES INC
NATIONAL AIR SYSTEMS INC
OAKS BAR & GRILL

**PALS** 

WALPOLE MARK TENNIS COLLEGE



**Target Street Cross Street Source EDR Digital Archive** 

> **VIADUCT VENADO** 2005

23331 CIRCLE D & D CORPORATION

CIRCLE D&D INC **GRAHAM FARMS INC GRAHAM SERVICES INC** NATIONAL AIR SYSTEMS INC OAKS BAR & GRILL

**PALS** 

WALPOLE MARK TENNIS COLLEGE



## **AVENIDA LA CAZA 2000**

23333 **GRAHAM SERVICES INC** PACK, ROBERT C STONEFIELD DEVELOPMENT INC **ZOCALA DEVELOPMENT CORP** 23335 WALPOLE MARK TENNIS ACADEMY 23521 AMATO, CHAD HARRIS, STAN 23531 BERESKY, TIMOTHY CASCIOLA, CHRIS HOLMES, J A LASCALA, B A PATEL, H RHODES, GREG ROUX, LORNE M SANDEN, JOHN TUROVETS, ELENA VERTUN, LAURA L WOLFER, ANGIE YOUNGBLOOD, KEVIN E 23541 BARRY, SEAN P BRUYN, KELLY J CHILDS, JOSEPH L CHUNICK, TOM DACQUISTO, DAWN DAQUISTO, DAWN M HALLGARTEN, ALEX M HUNSBEDT, MELISSA S MALANGONE, DEBORAH S RANKER, TAYLOR K REYNOLDS, JOHN VORM ERICHLANDSCAP 23551 BERRETT, JOHN B BROCKIE, KARIN BURSE, WILLIAM M CALIFORNIA DISPLAYS & GRA CAVANAUGH, STEVEN D CRISHAM, MICHAEL P FALLICO, ARTHUR KRAUS, PR RODRIGUEZ, MARIA D SHELAFOZ, EDWARD L TYLER, JACK D WRIGHT, WADE

**Cross Street** 

Source EDR Digital Archive

VIA VENADO 2000

23331 GRAHAM FARMS INC OAKS BAR & GRILL TOTAL SKIN THERAPY



Target Street Cro

**Cross Street** 

Source EDR Digital Archive

**VIADUCT VENADO 2000** 

23331 GRAHAM FARMS INC OAKS BAR & GRILL TOTAL SKIN THERAPY



Target Street Cross Street Source
- Source EDR Digital Archive

**AVENIDA LA CAZA 1995** 

23333 COTO DE CAZA REALTY CO
23335 BRADEN ENTERPRISES INC
23521 DAVIS, KRISTEN
POST, J P
23531 SESSIONS, DARREN
23541 RANKER, TAYLOR
23551 HAIGH, CAROLYN



Cross Street

Source EDR Digital Archive

1992

**AVENIDA LA CAZA** 

23335 BRADEN VIC TENNIS COLLEGE



**Cross Street** 

Source EDR Digital Archive

VIA VENADO 1992

23331 SILVER BRONZE CORP



**Cross Street** 

Source EDR Digital Archive

**VIADUCT VENADO** 1992

23331 SILVER BRONZE CORP

California Grand Villages At Coto De Caza Via Venado Trabuco Canyon, CA 92679

Inquiry Number: 5448481.3

October 09, 2018





# **Certified Sanborn® Map Report**

10/09/18

Site Name:

California Grand Villages At Co

Via Venado

Trabuco Canyon, CA 92679 EDR Inquiry # 5448481.3 **Client Name:** 

Group Delta Consultants 1035 S. Milliken Ave Suite G

Ontario, CA 91761

Contact: Elaine Horng



The Sanborn Library has been searched by EDR and maps covering the target property location as provided by Group Delta Consultants were identified for the years listed below. The Sanborn Library is the largest, most complete collection of fire insurance maps. The collection includes maps from Sanborn, Bromley, Perris & Browne, Hopkins, Barlow, and others. Only Environmental Data Resources Inc. (EDR) is authorized to grant rights for commercial reproduction of maps by the Sanborn Library LLC, the copyright holder for the collection. Results can be authenticated by visiting www.edrnet.com/sanborn.

The Sanborn Library is continually enhanced with newly identified map archives. This report accesses all maps in the collection as of the day this report was generated.

#### Certified Sanborn Results:

Certification # 61FD-4FC9-8096

PO# EN382

Project Coto de Caza Luxury Village

### **UNMAPPED PROPERTY**

This report certifies that the complete holdings of the Sanborn Library, LLC collection have been searched based on client supplied target property information, and fire insurance maps covering the target property were not found.



Sanborn® Library search results

Certification #: 61FD-4FC9-8096

The Sanborn Library includes more than 1.2 million fire insurance maps from Sanborn, Bromley, Perris & Browne, Hopkins, Barlow and others which track historical property usage in approximately 12,000 American cities and towns. Collections searched:

✓ Library of Congress

University Publications of America

▼ EDR Private Collection

The Sanborn Library LLC Since 1866™

#### **Limited Permission To Make Copies**

Group Delta Consultants (the client) is permitted to make up to FIVE photocopies of this Sanborn Map transmittal and each fire insurance map accompanying this report solely for the limited use of its customer. No one other than the client is authorized to make copies. Upon request made directly to an EDR Account Executive, the client may be permitted to make a limited number of additional photocopies. This permission is conditioned upon compliance by the client, its customer and their agents with EDR's copyright policy; a copy of which is available upon request.

### **Disclaimer - Copyright and Trademark Notice**

This Report contains certain information obtained from a variety of public and other sources reasonably available to Environmental Data Resources, Inc. It cannot be concluded from this Report that coverage information for the target and surrounding properties does not exist from other sources. NO WARRANTY EXPRESSED OR IMPLIED, IS MADE WHATSOEVER IN CONNECTION WITH THIS REPORT. ENVIRONMENTAL DATA RESOURCES, INC. SPECIFICALLY DISCLAIMS THE MAKING OF ANY SUCH WARRANTIES, INCLUDING WITHOUT LIMITATION, MERCHANTABILITY OR FITNESS FOR A PARTICULAR USE OR PURPOSE. ALL RISK IS ASSUMED BY THE USER. IN NO EVENT SHALL ENVIRONMENTAL DATA RESOURCES, INC. BE LIABLE TO ANYONE, WHETHER ARISING OUT OF ERRORS OR OMISSIONS, NEGLIGENCE, ACCIDENT OR ANY OTHER CAUSE, FOR ANY LOSS OF DAMAGE, INCLUDING, WITHOUT LIMITATION, SPECIAL, INCIDENTAL, CONSEQUENTIAL, OR EXEMPLARY DAMAGES. ANY LIABILITY ON THE PART OF ENVIRONMENTAL DATA RESOURCES, INC. IS STRICTLY LIMITED TO A REFUND OF THE AMOUNT PAID FOR THIS REPORT. Purchaser accepts this Report "AS IS". Any analyses, estimates, ratings, environmental risk levels or risk codes provided in this Report are provided for illustrative purposes only, and are not intended to provide, nor should they be interpreted as providing any facts regarding, or prediction or forecast of, any environmental risk for any property. Only a Phase I Environmental Site Assessment performed by an environmental professional can provide information regarding the environmental risk for any property. Additionally, the information provided in this Report is not to be construed as legal advice.

Copyright 2018 by Environmental Data Resources, Inc. All rights reserved. Reproduction in any media or format, in whole or in part, of any report or map of Environmental Data Resources, Inc., or its affiliates, is prohibited without prior written permission.

EDR and its logos (including Sanborn and Sanborn Map) are trademarks of Environmental Data Resources, Inc. or its affiliates. All other trademarks used herein are the property of their respective owners.